# Cochran / Downriver Stormwater

#### Downriver Park Master Plan

June 20, 2018





# Planning Process

- July 25: Meeting with Ryan Griffith, Spokane Parks
- August 22: Meeting with Tami Palmquist, Shoreline
- September 6: Disc Golf Meeting
- September 12: Open House
- September 18: Meeting with Megan Duvall, Historic Preservation.
- September 28: Meeting with Jerry White and Andy Dunau
- October 11: Meeting with Rafters / Fishing
- October 17: Open House
- October 19: Audubon / Downriver Neighborhood
- March 28, 2018: Open House
- April 4, 2018: City of Spokane Parks Lands Committee

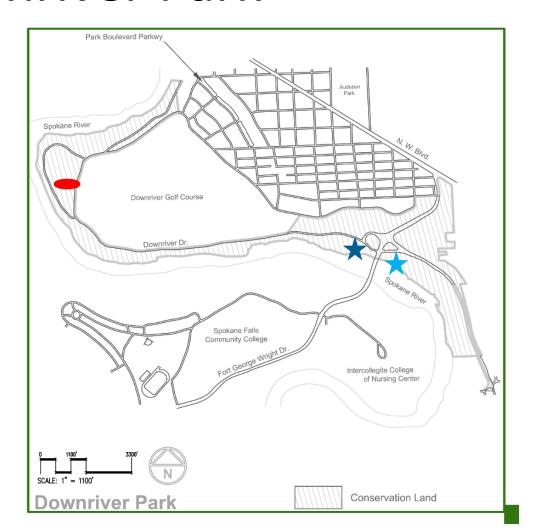






#### Downriver Park

- ❖ 95.3 Acres
- Raft Put-In and Parking Lot
- Disc Golf Course
  - Parking
  - Port-a-potties
- River Rafting
- Kayaking
- Fishing
- Hiking
- Biking









#### **Goals and Objectives:**

- ❖ The Downriver Park Master Plan seeks to establish the integration of stormwater management facilities into Downriver Park while enhancing and protecting the park's natural features, shoreline environment and current uses.
- ❖ Downriver Park will accommodate the desired amenities and experiences of multiple types of public users and ease conflict areas.
- ❖ Directly engage residents, local property owners, land managers and major stakeholders, current and future user groups and the general public in the process of identifying and assessing preferred facilities to support identified uses. For example: hiking, biking, water access, fishing, floating, disc golf.







#### **Project Principles:**

- Protect the Spokane River from stormwater.
- Develop and manage public access to Downriver Park for a wide range of recreational uses consistent with preservation goals.
- Maintain and enhance river access for rafters, kayakers and fishing.
- Maintain and enhance the disc golf course.
- Resolve user conflicts through design and management.
- Keep the park accessible for recreational uses including rafting, fishing, kayaking, disc golf play, hiking and biking.
- Improve safety for bikers, runners and walkers along Downriver Drive.







### Downriver Park









# TJ Meenach









### Intersection









# **Existing Conditions**













# Downriver Park Put-In













# Downriver Park Put-In













# **Downriver Drive**







# Downriver Drive | Shoreline















# **Downriver Golf Course**










#### Downriver Drive and Golf Course









# **Downriver Drive**










### **Downriver Drive**









### Shoreline









# **Disc Golf Course**









## Disc Golf Course













#### COCHRAN DOWNRIVER STORMWATER FACILITY MASTER PLANNING DOWNRIVER PARK | SPOKANE, WA

















**DOWNRIVER DRIVE** 

LOOKING NORTHWEST: TRAIL ON THE NORTH SIDE OF DOWNRIVER DRIVE,
ADJACENT TO DOWNRIVER GOLF COURSE







DOWNRIVER DRIVE

LOOKING EAST: TRAIL ON THE SOUTH SIDE OF DOWNRIVER DRIVE





#### COCHRAN DOWNRIVER STORMWATER FACILITY MASTER PLANNING DOWNRIVER PARK | SPOKANE, WA















TJ MEENACH AREA

LOOKING NORTHEAST: 10' PAVED TRAIL ADJACENT TO STORMWATER SWALES, LEADING TO NEW RAFT PUT IN/TAKE OUT AREA







TJ MEENACH AREA

LOOKING NORTHEAST: 10' PAVED AND FOOTBRIDGE LEADING TO IMPROVED PARKING AREA AND AMENITIES / INTERPRETIVE SIGNAGE AND RIVER ACCESS.





#### **COCHRAN DOWNRIVER STORMWATER FACILITY MASTER PLANNING DOWNRIVER PARK | SPOKANE, WA**









ACTIVE RECREATION
STORMWATER SWALE AREA

10° PAVED NON-MOTORIZED TRAIL
 HIKING TRAIL
 UNIMPROVED SINGLE TRACK
 RIVER ACCESS TRAIL

EXISTING ROADS

- EMERGENCY ACCESS AND WALKING PATH

2 RAIL FENCE
APPROXIMATE LOCATION OF 48" PIPE OPTION ■ ■ APPROXIMATE LOCATION OF ALTERNATIVE PIPE OPTION THROUGH GOLF COURSE

200' AND 250' SHORELINE BUFFERS SATEWAY

A POTENTIAL INTERPRETIVE SITE









DISC GOLF AREA

LOOKING EAST: FOOTBRIDGE OVER STORMWATER SWALE AND CONCRETE WEIR.

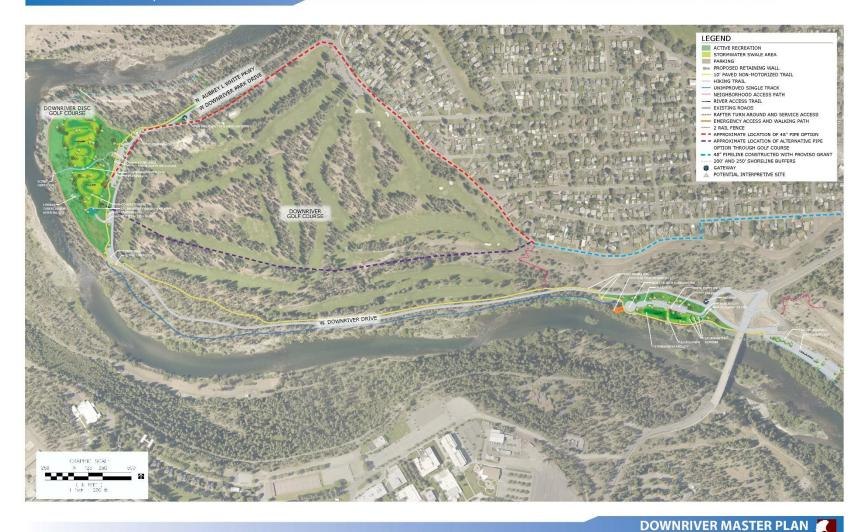




#### COCHRAN DOWNRIVER STORMWATER FACILITY MASTER PLANNING DOWNRIVER PARK | SPOKANE, WA












## **Next Steps**

- Finalize Master Plan and Master Plan Documents
- Construction Documents
- Construction Begins



SECTION THROUGH PROPOSED TJ MEENACH PARKING LOT





