Volume V, Appendix D

Part VI: Spokane Bicycle Master Plan

City of Spokane Comprehensive Plan



SPOKANE BICYCLE MASTER PLAN

MAY 2017





CONTENTS

Executive Summary	1
ntroduction	
History	
2016 Bicycle Master Plan Update	5
BICYCLE MASTER PLAN: PART 1 - CITYWIDE BICYCLING VISION, GOALS, POLICIES AND	
ACTIONS	7
Vision Statement	7
Policies / Actions	7
Potential Funding Sources	18
BICYCLE MASTER PLAN PART 2 – BIKEWAY NETWORK FACILITY DEFINITIONS AND MAPS	21
Bikeway Network Definition	21
Bikeway Network Maps	3
Further Evaluation of Bicycle Facility Recommendations	4

EXECUTIVE SUMMARY

The Spokane Master Bicycle Plan creates a vision for enhancing bicycling opportunities for all residents of Spokane. Its policies and actions are intended to make Spokane a more bicycle-friendly city. Communities that embrace active living principles provide healthy environments for its citizenry and are more economically vital.

Although Spokane has performed bicycle facility planning for more than thirty years, the current Bicycle Facilities Network is disconnected and signed bicycle routes are sporadic. There are numerous barriers (hills, high traffic volume streets, the Spokane River, etc.) that make cycling difficult and inconvenient. Additionally, end-of-trip facilities such as bicycle parking and lockers are inadequate. This plan proposes to address these issues by creating a bicycle network that guides cyclists of all ages and abilities safely throughout Spokane and its unique geography. Importantly, the Spokane Master Bicycle Plan includes recommendations and actions that will ensure that bicycling becomes a more viable alternative mode of transportation for all.

Research has consistently shown that enhanced bicycle facilities provide safe options for those individuals who may not bicycle regularly. Therefore, Spokane supports bicycling because it is a cost-effective mode of transportation that promotes health, the environment, and community development.

This commitment to improving bicycle transportation includes facility maintenance, devotion of adequate staff resources to implementing the Plan, and providing sustained funding for projects and programs.

Vision

Riding a bicycle is a comfortable and integral part of daily life in Spokane for people of all ages and abilities.

Objective and Policies

Objective

The objective of the Bicycle Master Plan is to meet and support the goals established in the Transportation Chapter, shown below.



Policies

The policies in this section support all of the goals in the Transportation Chapter while maintaining a focus on the needs of bicyclists within the City of Spokane.

Policy: BMP 1: Continually increase the bicycle mode share for all trips.

Policy: BMP 2: Complete and maintain connected bikeways that provide safe transportation for Spokane cyclists throughout the City.

Policy BMP 3: Provide convenient and secure short-term and long-term bike parking to connect people to popular destinations and transit throughout Spokane and encourage employers to provide shower and locker facilities.

Policy BMP 4: Increase bicycling by educating people using all transportation modes about the benefits of bicycling to the entire community. Enhance the safety of people riding bicycles through effective law enforcement, education and detailed crash analysis.

Policy BMP 5: Develop a collaborative program between a variety of city departments and agencies and several outside organizations to secure funding and implement the Bike Master Plan through capital project delivery as well as community planning processes.

Spokane's Bicycle Master Plan uses these policies to establish a broad vision for cycling in Spokane. Implementing this plan will be a challenge. However, if the enormous public support for this plan is any indication, the citizens of Spokane are ready to move towards more sustainable transportation options.

INTRODUCTION

We have reached a point where working towards creating attractive, sustainable communities is an essential part of maintaining our quality of life. Transportation networks are an important part of this sustainability and developing a system that relies less on unsustainable motorized modes of transport and more on sustainable non-motorized transportation, is crucial. Riding a bicycle is the most efficient form of personal transport. The city recognizes this fact and recent planning efforts have focused on finding a way to make cycling, "safe, accessible, convenient, and attractive." (*Spokane Comprehensive Plan Ch. 4, p. 7*) Spokane is in need of a bicycle network that meets all of these requirements while continuing to accommodate a variety of transportation options. With the vision of creating such a system, citizens, city staff and community leaders created this Bicycle Master Plan, a living document that will provide guidance and serve as a reference as this vision becomes reality.

Currently, there are over 1000 miles of paved streets within the city limits of Spokane; less than 300 miles of those streets are designated as bicycle facilities. Although these lanes provide a starting point for a bicycle network, many are disconnected and not adequately maintained. According to the 2010 census, Spokane has a higher percentage of cyclists than the national average, but there is still room for a significant improvement. 0.9 % of working-age people in Spokane chose to ride their bicycles over other modes of transportation as a means of transportation to work.

Over the next twenty years, we would like to see 5% of all trips in Spokane taken on a bicycle. Fortunately, a number of recent studies have shown that the addition of bicycle facilities and an enhancement of existing facilities can substantially increase the number of riders. If Spokane implements the recommendations contained in this Plan, the results will positively affect the city's economy, transportation systems, environment and health of its citizens.

HISTORY

The City's initial *Bikeways Plan* was adopted by the City Council in October, 1976 and integrated into the Comprehensive Plan in 1980. The 1980 plan was minimally updated in 1987. In 1996, the City Council adopted the *Spokane Regional Pedestrian/Bikeway Plan* that was prepared by the Spokane Regional Transportation Council. This detailed plan outlined a regional network of trails and other related recommendations. In 2001, Spokane adopted a comprehensive plan with updated bicycle-related policies and goals. The adoption also included a revised map of Spokane's planned regional bikeway network. This marks the most recent occasion of significant changes to Spokane's bikeway network and bicycle related policies.

In 2006, the Bicycle Advisory Board (BAB) encouraged the Spokane City Council to adopt an amendment to the City of Spokane's Comprehensive Plan that would require the City of Spokane to adopt a Master Bike Plan. The BAB requested the plan be integrated into the comprehensive plan. On January 17, 2007, Spokane's City Council adopted a comprehensive plan amendment that included language supporting this request. Shortly thereafter, city staff was assigned to begin work on the plan.

After conducting an extensive public process, on June 8, 2009, the Spokane City Council passed an ordinance adopting an emergency amendment to the City of Spokane Comprehensive Plan including amendments to Chapter 4 Transportation, and adopted a Bike Master Plan including changes to the text of the Transportation Chapter of the Comprehensive Plan and a new planned bikeway network map (map TR 2). The bicycle plan was updated again in 2015.

2017 BICYCLE MASTER PLAN UPDATE

This 2017 update of the 2009 Bicycle Master Plan reflects changes made to the system since 2009. This update reflects the current state of bicycle system planning and facility design. Implementing bicycle systems and facility design is evolving quickly across the country as efforts to create safe and attractive systems for a wider range of cyclists has resulted in ever changing strategies and techniques to facilitate the implementation.

The Spokane Bicycle Master Plan is incorporated into the Spokane Comprehensive Plan. The purpose of the Bicycle Master Plan is to improve the environment for bicycling and provide more opportunities for multimodal transportation. The plan focuses on developing a connected bikeway network and support facilities.

The Spokane Bicycle Master Plan contains a list of specific actions that delineate activities or programs to be undertaken by the city or other appropriate agencies to assure successful implementation. In summary these include: Continued institutional commitments to improving bicycle transportation; devote adequate staff resources to implementing the Plan; provide sustained funding for projects and programs; and learn from implementing projects and adjust approaches as necessary.

Bicycle Master Plan Part 1 contains citywide bicycling policies and action items that will be used to encourage construction of bicycle projects, support facilities, maintenance, education, funding, evaluation, coordination and other critical issues.

Bicycle Master Plan Part 2 contains facility identification and definitions, and the Existing and Future Bikeway Network maps.

Bicycle Master Plan Purpose

This update to the Master_Bicycle Plan is designed around a bicycle network that is more appealing to the "interested but concerned" category as the target market for increasing cycling for transportation. The type of facilities to support the "interested but concerned" riders are typically in lower traffic speed environments, and where the separation between bicycles and motor vehicles can be increased, such as in buffered bicycle lanes on arterials, cycle tracks, neighborhood greenways, or on lower-speed, non-arterial streets.

Through research done by the City of Portland in 2005, four categories were proposed to help identify and understand the needs of cyclists and non-cyclists. The "Four Types of Transportation Cyclists" categorizes cyclists based on the conditions in which they are willing to ride a bicycle:

- Strong & Fearless: Representing the smallest portion of the population, this group is willing to ride on roads regardless of the speed and volume of traffic or the facilities provided.
- Enthused & Confident: Representing a larger portion of the population than the Strong & Fearless category, this group is comfortable riding in the road next to cars, but appreciates designated bicycle facilities.
- Interested but Concerned: Representing the largest segment of the population. This group likes to ride bicycles, but do not ride regularly due to safety concerns. They generally will not ride on higher volume and higher speed roads such as arterials without facilities that buffer them from automobile traffic. These riders perceive traffic, safety, and other issues as significant barriers to bicycling.
- No Way No How: This category typically represents about a third of the population. This group
 does not bicycle due to a lack of interest or ability.

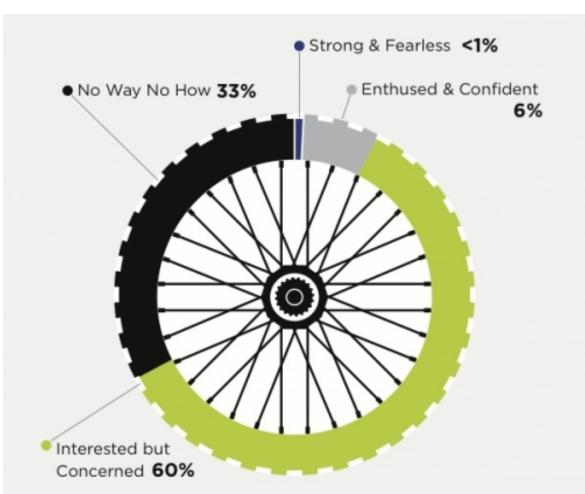


Figure 1. The Four Types of Transportation Cyclists

BICYCLE MASTER PLAN: PART 1 - CITYWIDE BICYCLING VISION, POLICIES AND ACTIONS

VISION STATEMENT

Riding a bicycle is a comfortable and integral part of daily life in Spokane for people of all ages and abilities.

POLICIES / ACTIONS

Policy BMP1: Continually increase the bicycle mode share for all trips.

Actions

Action 1.1: Use the performance goals, measurements and targets identified in Table 1.

Table 1. Bicycle Master Plan Performance Measures

Goal	Performance Measure	Baseline Measurement	Performance Target
Increase bicycle trips	Number of bicyclists	2016 citywide counts and	Quadruple ridership
year after year	counted at locations	daily counts at	between 2016 and 2036
	throughout Spokane	permanent counter	
		locations, using first year	
		installation as baseline	
Increase bicycle share	Commute mode share	2010-2014 American	Triple commute mode
of commute trips		Community Survey 0.9%	share between 2016 and
			2036

Action 1.2: Encourage and support land uses that make bicycling more attractive than driving for trips of 3 miles or less.

Policy BMP 2: Complete and maintain connected bikeways that provide safe transportation for Spokane cyclists throughout the City.

Actions

Action 2.1: Design bicycle facilities and the network for all ages and abilities to attract the "interested but concerned" riders. This category represents the largest segment of the community.

The following is a list of general implementation and design measures that will need to be made by the city to support Action 2.1:

- Provide a high degree of separation between people riding bicycles and people driving cars on high traffic streets
- Incorporate separated bicycle facilities where potential users will be of a variety of ages and

abilities

- Consider a variety of methods to reduce speed differential between motorists and bicyclists where separated bicycle facilities are not possible
- Develop a system of Neighborhood Greenways on low volume and low speed streets, utilizing context appropriate design and traffic calming techniques
- Design bicycle facilities with safety and comfort as basic requirements to attract riders of all ages and abilities

Action 2.2: Continually monitor best practices in bicycle facility design and update the City's design guidance as necessary to reflect current best practices. National best practice guides such as the NACTO Urban Bikeway Design Guide should be used as reference guides for bicycle system planning and facility design.

Action 2.3: Provide bicycle facilities on designated arterial streets.

Spokane's arterial streets offer the most direct routes to workplaces, shopping areas, schools, transit park-and-ride lots, and other destinations. A lack of a bicycle network and facilities on critical portions of the city's arterial street system prevents more people from making trips by bicycle and makes conditions less comfortable for bicyclists. This plan allows for flexibility in the implementation of the network to take advantage of opportunities to improve upon what is shown the Planned Bicycle Facility Map when the opportunity arises.

Action 2.4: Complete the Bikeway Network.

Continue to allocate funds and seek additional funding to complete the bicycle network and finish 100% of the bicycle network by 2037. Continue to meet the bicycle level-of-service standards established in the transportation element of the Comprehensive Plan.

The Bikeway Network provides a backbone of high-quality bicycle facilities to connect to high priority destinations within the city. These facilities include protected bike lanes, bike lanes, on-street markings, signed routes, neighborhood greenways, or pathways. Select bicycle facility types that provide increasing separation on higher speed and volume roads, where feasible. Important pathway projects include completing the Centennial Trail missing links, the Ben Burr Trail, Fish Lake Trail, and connections to other trails within the greater Spokane area.

Tools for completing the bikeway network include:

- Right size roadways or reduce lane widths to accommodate bicycle facilities on streets with excessive capacity
- Reviewing on-street parking utilization rates to determine the best use of the public right-ofway

Action 2.5: Improve bicycle safety and access at arterial roadway crossings.

Improvements are needed at arterial roadway crossings in the Bikeway Network to provide bicyclists

with continuous, safe routes between destinations. Spokane has a number of streets that carry high-speed and high-volume traffic (e.g. Francis, Monroe, Maple/Ash, Wellesley and 29th Ave). Many other arterial streets are also challenging to cross, particularly during peak travel periods. In order to make it possible for bicyclists to travel throughout the city, there needs to be opportunities to cross major streets without disrupting the traffic flow of these important corridors.

Recommended improvements include treatments such as traffic signals, median crossing islands, curb extensions combined with signs, and/or markings. These crossings must also be safe and accessible for pedestrians. While the recommended Bikeway Network map identifies many critical needs, it does not represent a complete inventory of the city's intersections. The city should evaluate the Bikeway Network for other potential bicycle crossing improvements. The first priority will be to improve intersections where existing bicycle facilities cross arterial roadways. Other key crossings should be considered as each new segment of the Bikeway Network is implemented. In addition, all future roadway improvement projects should address bicycle crossing needs as a routine part of the design process when feasible.

Action 2.6: Make key operational improvements to complete connections in the Bikeway Network.

There are many spot locations in the Bikeway Network where bicycle access should be improved by making changes to roadway operations. The following is a list of general operational improvements that will need to be made by the city to complete bicycle connections:

- Provide bicycle turn pockets at key intersections. Left-turn pockets allow bicyclists to wait in a
 designated space for a gap in traffic before turning left. These pockets are particularly beneficial
 on roadways with relatively high traffic volumes and significant bicycle turning movements.
 Locations with raised medians may provide good opportunities to add pockets.
- Traffic signal timing should consider all modes including bicycling. Therefore, all traffic signals should facilitate safe bicycle crossings. This includes providing a minimum green time and a minimum yellow time to ensure that bicyclists are able to clear intersections, per the AASHTO Guide for the Development of Bicycle Facilities (1999 or latest edition). Explore new technologies to detect bicyclists at traffic signals. In the future, explore new detection technologies such as infrared or video sensors that can tell the difference between bicycles and motor vehicles. This can help improve bicycle detection at actuated signalized intersections and make it possible to detect bicyclists at pedestrian crosswalk signals.
- Explore innovative designs for bicycles at intersections. This includes modifying pedestrian crosswalk signals to have separate push-buttons or sensors to detect bicyclists, pedestrians, and motor vehicles. This allows the traffic signal to stop arterial traffic for a shorter amount of time for bicyclist crossings than for pedestrian crossings. Separate crossing signals are provided for bicycles and pedestrians at these intersections. The City of Tucson, AZ has successfully used this signal design. Bicycle boxes should also be considered at signalized locations with high numbers of left turning bicyclists. The design of all types of traffic signals should not confuse pedestrians and should comply with the Americans with Disabilities Act.
- Improve bicycle accommodations on bridges. Bicycle accommodations on bridges need to be

improved as well as on their approaches and access ramps. In the short-term, bicycle access should be improved using signage, marking, maintenance, and other spot improvements. In the long-term, as bridges are repaired or replaced, they should be studied to determine the demand for bicycle facilities. If needed, the bridge project should include new facilities or retrofitted with facilities that provide appropriate bicycle access (e.g., bicycle lanes or wide sidewalks - minimum 10 feet wide). Bridges are critical for providing bicycle connectivity throughout Spokane.

• Additional locations for pedestrian pathways with bicycles permitted (e.g., potential pathways through parks, bike channel improvements to stairs).

Action 2.7: Provide wayfinding guidance through the Bikeway Network.

Wayfinding signs and pavement markings should be provided to help bicyclists navigate through the Bikeway Network. The city should begin by signing the regional trail routes, then work on the entire system within close proximity to downtown, and slowly expand outwards. There are a number of locations in the city where it may be necessary to use non-arterial streets, alleys, or sidewalks to connect between existing or proposed bicycle facilities. While many of these complicated connections are shown on the Bikeway Network Map, there are currently no signs or markings along the actual connection to facilitate wayfinding. The city should install a combination of signs and markings to guide bicyclists through these connections.

Action 2.8: Explore a paid bike share program.

Many cities with size comparable to Spokane are investing in paid bike sharing programs. These systems provide an alternative travel method to driving or taking transit for short-distance trips (2 miles or less). The City would first need to prepare a feasibility study and financial plan for such a system. Studies have shown that having more cyclists on the road is a big factor in driver awareness of cyclists, with a positive correlation to safety. A paid bike share program would be one method of increasing the overall number of cyclists.

Action 2.9: Improve the quality and quantity of bicycle facility maintenance.

Bicycle facility maintenance will be improved by establishing clear maintenance responsibilities and by involving the public in identifying maintenance needs. Maintenance agreements between city agencies should be negotiated to take advantage of the strengths of each agency. In addition, there are also opportunities to utilize volunteers to assist with some maintenance tasks. These actions will improve the efficiency and quality of bicycle maintenance in the city.

- Encourage bicycle organizations and other community groups to assist with minor maintenance activities. The city will work with bicycle organizations, community groups, civic organizations, and businesses to provide periodic upkeep along trail corridors. This will help improve bicycle facility safety, reduce maintenance costs, and build goodwill with neighborhood residents.
- Continue to respond to citizen complaints and maintenance requests. Use these requests to make short term improvements and to set maintenance priorities.
- Educate roadway maintenance crews on the impact to the bicycle facility of abrupt transitions

- from new to old surfacing material on street resurfacings and chip sealing and the impact of on the usability of adjacent bicycle facilities.
- Consider different types of weather and road conditions when developing and maintaining
 bicycle facilities. Weather and seasonal issues will be considered in the development and
 maintenance of bicycle facilities within reasonable limits. For example, slip-resistance will be a
 factor considered in the selection of pavement markings for bicycle facilities. Also on-street
 bicycle facilities and off-street paths should be swept more frequently to ensure the safety of
 cyclists. Drainage will also be addressed in the design of all roadways and paths. Snow removal
 and storage is an important consideration especially on more urban corridors.
- Ensure all bicycle legends and markings, including shared lane markings (sharrows), are included in the city's street maintenance program. Coordinate new installations while securing maintenance funds.

Action 2.10: Prioritize bicycle facility development to maximize the use and safety benefits of these investments.

Bicycle improvements will often occur as a result of other project investments, such as the reconstruction or repaving of an arterial street as provided by the Street Levy. Other active transportation projects may be the result of specific funding opportunities and/or how well a particular project scores against others in a competitive process. While pursuing those opportunities, improvements will be considered on those facilities that serve high volumes of users, improve safety, are cost-effective, and improve geographic equity.

Policy BMP 3: Provide convenient and secure short-term and long-term bike parking to connect people to popular destinations and transit throughout Spokane and encourage employers to provide shower and locker facilities.

Actions

Action 3.1: Require compliance with the City of Spokane Bicycle Parking Design Guidelines

Working with Planning and Business Development, ensure that any bicycle parking installed in the city follows the City of Spokane Bicycle Parking Design Guidelines with respect to both rack type as well as placement in relation to buildings and other obstacles so that the bicycle racks/lockers/corrals are usable by all bicyclists.

Action 3.2: Improve bicycle storage facilities at transit facilities.

Partner with STA to identify and provide bicycle parking improvements at transit facilities including park and ride lots. This includes providing bicycle racks and lockers and reserving adequate space during transit station construction to provide future bicycle racks and lockers. The following actions are recommended:

• Provide sufficient space for bicycle storage at transit stations and multimodal hubs.

- Provide sufficient space for bicycle storage at future transit stations and park and ride lots. As
 transit systems develop in the future, bicycle parking demand should be evaluated to determine
 the amount of space that is needed for bicycle racks and lockers. Space for bicycle parking
 should be included in station designs from the onset of a project.
- Work with the Spokane Transit Authority (STA) to develop a safe bicycle storage facility at the
 downtown transit center. By funding and promoting a staffed bicycle facility at the downtown
 transit center, Spokane will be showing support for bicycling as a viable form of transportation.
 This facility will provide a safe place for commuters to store their bicycle. In addition to parking,
 this facility could provide resources for bicycle repair, maps and other information.

Action 3.3: Increase the availability of bicycle parking throughout the city.

Secure bicycle parking (short-term: appropriate style bike rack, long-term: covered in access restricted location) located in close proximity to building entrances and transit entry points is essential in order to accommodate bicycling. Secure bicycle parking helps to reduce the risk of bicycle damage and/or theft. Update the bicycle parking requirements for new developments in Spokane as necessary.

- Establish a proactive bicycle rack installation program. A proactive bicycle rack installation
 program should be established to provide additional bicycle parking in urban areas, particularly
 on commercial and high-density residential blocks. Schools, libraries, and community centers
 should also be targeted for bicycle rack installation. It will be important to work closely with
 adjacent property owners to make sure that racks are properly located and do not interfere
 with loading zones and other business related activities.
- Strengthen city code to ensure properly-installed bicycle racks and lockers are a part of new developments.
- Consider installing covered, on-demand, longer-term bicycle parking. The City of Spokane will work with local agencies and the Spokane Parks and Recreation Department to examine the possibility of installing covered, on-demand, longer-term bicycle parking. Unlike locker facilities, this type of bicycle parking facility also has the advantages of not needing to be rented, not requiring keys, and not being a potential receptacle for trash. Certain types of covered, on-demand bicycle parking facilities can be locked with a padlock provided by the bicyclist.
- Provide incentives for operators of private parking facilities to add secure, high quality bike
 parking. It will be important for the city and transit agencies to maintain bicycle racks and
 lockers and use enforcement to deter misuse of these facilities. Abandoned bikes and locks can
 make existing racks unusable. Other racks can be obstructed by planters, news boxes and other
 street furniture.
- Develop standard plans and policy for bike corrals. Bike corrals provide a high-capacity option for bicycle parking by replacing one vehicular parking space with up to 24 bicycle parking spaces. Bicycle corrals may also be located in unused/underutilized areas of the street, although they are better utilized when placed directly in front of a business. This option keeps the sidewalk clear for pedestrian use.
- Pursue dedicated funding for bicycle parking

Action 3.4: Encourage office development and redevelopment projects to include shower and locker facilities.

The city should amend its development ordinance to strengthen existing requirements for shower and locker facilities based on employment densities. For employees who are considering bicycling to work, such facilities make it possible to shower and change into work clothes after the commute.

Policy BMP 4: Increase bicycling by educating people using all transportation modes about the benefits of bicycling. Enhance the safety of people riding bicycles through effective law enforcement, education and detailed crash analysis.

Actions

Action 4.1: Educate Spokane's transportation system users about all bicycle facilities, including new elements. Additionally, perform community-wide efforts to increase public awareness of the rights and responsibilities of cyclists on the road.

The city will provide Spokane residents with information about the purpose of new bicycle facility treatments (e.g., neighborhood greenways, shared lane markings, etc.) and safe behaviors for using these facilities. The city will work with the Spokane Police Department (SPD) to educate users about the new facilities, including the following strategies:

- Develop web pages and disseminate information about each treatment.
- Install temporary orange warning flags, or signage at locations where new facilities are installed, where appropriate.
- Increase police patrols for a period of time as roadway users adjust their behavior after a new facility is installed.

Action 4.2: Promote bicycle education and encouragement in Spokane through city actions and through partnerships with community organizations, school, and private businesses.

It's not just enough to develop a program or build a facility – the city must develop appropriate promotional events and materials to let the residents and employees of Spokane know about their travel options. Examples include:

- Work with the Spokane Bicycle Club, Washington Bikes and others to disseminate information regarding bicycling programs and tours in and around Spokane.
- Designate bicycle friendly districts and local service bikeways to encourage bicycling
- Promote business based bicycling programs and incentives
- Participate in Bike to Work Day and other bike events and contests to promote bicycling
- Participate in Sunday Parkways or other Open Streets type events regularly
- Support an individualized marketing campaign to people receptive to replacing automobile trips with bicycling

Action 4.3: Increase enforcement of bicyclist and motorist behavior to reduce bicycle and motor vehicle crashes.

The City of Spokane will work with the Spokane Police Department (SPD) to enforce laws that reduce bicycle/motor vehicle crashes and increase mutual respect between all roadway users. This enforcement program will take a balanced approach to improving behaviors of both bicyclists and motorists.

Motorist behaviors that will be targeted include:

- Turning left and right in front of bicyclists.
- Passing too close to bicyclists.
- Parking in bicycle lanes.
- Opening doors of parked vehicles in front of bicyclists.
- Rolling through stop signs or disobeying traffic signals.
- Harassment or assault of bicyclists.

Bicyclist behaviors that will be targeted include:

- Riding the wrong way on a street.
- Riding with no lights at night.
- Riding recklessly near pedestrians on sidewalks.
- Disobeying traffic laws.

Bicyclist safety is a shared responsibility between all roadway users. Enforcement priorities should be established through a collaborative process involving the Bicycle Advisory Board and the Spokane Police Department.

Action 4.4: Support efforts to obtain funding for bicycle education and enforcement programs.

Efforts might include working with partner agencies in establishing a mini-grant program to support community bicycle related encouragement efforts

Action 4.5: Work with local and regional partners, and private corporations, to develop incentive programs to encourage bicycling and other non-single occupancy vehicle use.

Work with the Spokane County Commute Trip Reduction program (http://www.mycommute.org/) to promote and further develop incentives promoting bicycling as an active form of transportation. Types of incentives identified include:

- Including bicycle incentives in travel demand management programs
- Creating incentives to promote active transportation to employment centers, commercial districts, transit, schools, public institutions and recreational destinations
- Providing incentives for bicycle use and incorporate bicycle travel in all reimbursable travel expenses

Policy BMP 5: Develop a collaborative program between a variety of city departments and agencies and outside organizations to implement the Bike Master Plan through capital project delivery as well as community planning processes.

Implementation of this Plan will be a collaborative effort between a variety of city departments, agencies and outside organizations. Bicycle and pedestrian coordination efforts will ensure that the Plan recommendations are implemented as a part of these departments regular work. The Street Department will provide technical expertise on issues related to bicycling and ensure that implementation of the Plan moves forward.

Key departments within the city for planning and implementing bicycle improvements include:

- Street Department
- Integrated Capital Management
- Planning and Development Services
- Police Department

Progress on implementing the Plan will be monitored on an annual basis, and every transportation project offers an opportunity to implement a piece of this Master Bike Plan.

Therefore, institutionalizing bicycle improvements will be essential for successful implementation of this Plan. As stated in Action item 5.1, bicyclists' needs should be considered in the planning, design, construction, and maintenance of all transportation projects in the city.

Actions

Action 5.1: Provide bicycle facilities as a part of all transportation planning and capital projects to all possible extents.

Incorporate requirements for bicycle facilities in the city Engineering Standards Manual, standard specifications, and standard plans.

- Actively seek opportunities to provide protected bicycle lanes, bicycle lanes, shared lane
 markings, and other on-road bicycle facilities as a part of repaving projects. (This includes
 roadways in the Comprehensive Plan Planned Bikeway Network as well as viable alternatives to
 the routes proposed, if necessary.)
- Provide higher quality facilities (i.e. add a buffered bike lane instead of a bike lane) than the Planned Bikeway Network calls for when the opportunity exists.
- Develop trails in conjunction with the installation of underground cable, water, sewer, electrical, and other public or private efforts that utilize or create linear corridors. If possible, develop new trails along these utility corridors.
- Continue to develop trails in railroad corridors no longer needed for railroad purposes. Where appropriate, develop trails adjacent to rails.

- Leverage other types of projects that could potentially include bicycle facilities.
- Integrate bicycle planning into neighborhood and commercial planning efforts
- Encourage and support the transformation of auto-oriented commercial areas into compact mixed-use centers that are equally conducive to pedestrian, bicycle, transit and motor vehicle activity.
- Fix potholes, surface hazards, sight distance obstructions, and other maintenance problems on a regular basis.

Action 5.2: Dedicate funding for bicycle project planning and implementation using a portion of currently available transportation dollars to implement the bicycle network.

Action 5.3: A Bicycle Program should provide the necessary staff expertise and commitment to implement the Bikeway Network within 20 years.

Action 5.4: Continue to make minor improvements for bicycling.

Spokane should continue to make the following types of improvements:

- Surface improvements (patch potholes, fill seams between concrete panels in the street, replace drain grates, etc.).
- Signing and striping (bicycle lane striping and stenciling, motor vehicle warning signs at trail
 crossings, etc.).
- Access improvements (adjust electronic detection for bicyclists at traffic signals, traffic island modification, etc.).
- Bicycle rack installation in public rights-of-way (sidewalks, parking spaces, etc).
- Other low cost bicycle improvements as appropriate.

Action 5.5: Continue to receive regular input and guidance from the Bicycle Advisory Board.

The Bicycle Advisory Board should continue to provide regular input and guidance regarding bicycle issues. This will include monitoring the progress of implementation. Work with the Bicycle Advisory Board to develop and distribute an annual report card describing progress on Master Bike Plan implementation and key performance measures such as system mileage and use.

Action 5.6: Provide bicycle planning and facility design training for appropriate project-level staff and consultants, and encourage staff from other agencies to attend.

Staff and consultants working on projects that affect bicycle access, directly or indirectly, should be strongly encouraged to attend training sessions on bicycle planning and facility design.

Action 5.7: All divisions of the City of Spokane should consult the Bike Master Plan when working on projects.

All divisions should consult this Plan to ensure that the recommended facilities and maintenance practices are implemented in accordance with this Plan. For roadway repaying and reconstruction

projects, the Bike Master Plan recommendation represents the best option. As conditions change, better alternatives to the proposed bicycle network may form. Further study, additional public involvement and consultation with the Bicycle Advisory Board may ultimately result in an even better strategy to provide bicycle access.

Action 5.8: Integrate the recommendations of the Bike Master Plan into other city ordinances, plans, and quidelines.

This action includes, but is not exclusive, to the following actions:

- Require compliance with bike plan policies and standards for new development
- Review and strengthen subdivision ordinances to ensure a connected street network
- Require long-term parking, bike rooms, showers or other amenities in large commercial and residential projects
- Require bicycle parking to be located close to building entrances and no further away than the closest car parking space
- Disconnect the amount of bicycle parking from the amount of car parking, particularly in downtown and designated centers and corridors

Action 5.9: Coordinate within the city and between the agencies and organizations where necessary to implement the Master Bike Plan.

Action 5.10: Update the Bike Master Plan on a regular basis.

Action 5.11: Develop, implement, and enforce a written bicycle access policy and guidance for use at public and private construction projects that impact the public right-of-way

POTENTIAL FUNDING SOURCES

The Bicycle Master Plan should be used as a guide to identify bicycle improvement projects and decide which to fund. The evaluation of bicycle improvement needs should be considered as a part of all projects when city controlled sources of funding are eligible.

Investment Approach

Other top cycling cities have shown that a broad-based approach to bicycle investment that funds bicycle infrastructure, marketing, education, maintenance, and transit access improvements can simultaneously realize marked increases in bicycle use and bicycling safety. A balanced investment approach will be important.

Spokane should employ a funding allocation strategy that is flexible and allows for opportunistic spending. The funding approach should be multi-pronged, covering investments not just in constructing new bicycle facilities, but also in offering bicycle parking, encouraging people to use facilities and bicycles in general, educating people about the rules of the road, maintaining bicycle facilities, and tracking the success of bicycle projects and programs. Several examples of funding sources are listed within the Transportation Chapter and many of the sources are available for financing bicycle improvement projects. A few newer funding sources that could be used for bicycle facilities are listed below.

Local

Transportation Impact Fees

The city intends to expand the Transportation Impact Fee program to allow use of the funds on infill type bicycle and pedestrian projects. Bicycle project funding will be set aside in each of the districts.

Automated Traffic Safety Cameras funding allocation

On September 30, 2013 the City Council passed Resolution No. 2013-0070 related to allocation of funds from infractions issued with automated traffic safety cameras. Among the items to be allocated funding, the resolution provides a flexible matching fund for neighborhood traffic calming projects, neighborhood business districts, streetscape improvement or community development projects related to public safety.

State

Paths and Trails Reserve

A portion of the State gasoline tax revenue which, by Washington State Law, is returned to local government to be used for the development and maintenance of paths and trails. One half of one percent (0.5%) of the tax is returned to the City. Presently the City receives approximately \$14,000 per year from this funding source. Both pedestrian and bike facilities can utilize these funds, however historically these funds have been extremely limited.

Federal

The Federal Fixing America's Surface Transportation (FAST) Act was signed into law in 2015. The FAST Act is a five-year bill that will slightly increase funding and slightly change some policy. The biggest change is that it will create long-term certainty for states, local governments and transportation stakeholders.

Surface Transportation Block Grant (STBG) Program

The FAST Act eliminates the MAP-21 Transportation Alternatives Program (TAP) and replaces it with a set-aside of Surface Transportation Block Grant (STBG) program funding for transportation alternatives (TA). These set-aside funds include all projects and activities that were previously eligible under TAP, encompassing a variety of smaller-scale transportation projects such as pedestrian and bicycle facilities, recreational trails, safe routes to school projects, community improvements such as historic preservation and vegetation management, and environmental mitigation related to stormwater and habitat connectivity.

TAP funding was set at 2% of all the core highway programs and yielded approximately \$820 million in FY 2015. Funding levels in the new STBG Set-aside Program are set at \$835 million for FY2016 and FY2017, rising to \$850 million in FY2018-FY2020. Within that, funding for the Recreational Trails Program is preserved at the 2009 level and is effectively a set-aside of the STBG.

TIFIA and TIGER

In 1998, Congress created the Transportation Infrastructure Finance and Innovation Act (TIFIA) to provide credit assistance to large-scale surface transportation projects. The threshold for project eligibility was set at a minimum cost of \$50 million (\$25 million for rural infrastructure projects). The FAST Act lowers this threshold to \$10 million for projects involving local governments, and allows the bundling of projects to meet this lower threshold. This should make it easier for active transportation projects to use these credit and innovative financing mechanisms. The Transportation Investment Generating Economic Recovery (TIGER) grant program was created in 2009 and has included many bicycling and walking projects and programs in the seven rounds of funding awarded since then. While the program is administered by the US Department of Transportation, funding is provided by an annual appropriation rather than a periodic transportation bill such as the FAST Act.

Community Development Block Grant Program

This funding comes from the Housing and Community Development Act of 1974 and authorizes the Department of Housing and Urban Development to distribute funds to local governments for the purpose of improving their community. The Community Development Block Grant (CDBG) program primarily addresses capital construction needs in low-to-moderate income neighborhoods. Funds for pedestrian and bicycle facilities are included.

Congestion Management Air Quality

CMAQ funding has been available to the Spokane region for several years. It can be used on projects that reduce vehicular travel and therefore reduce emissions. A certain percentage of the regional funding is typically set aside for bicycle and pedestrian projects. In recent years that funding has been allocated to a neighborhood greenway and a shared-use path.

Other Sources

Another potential resource is the partnering with other agencies, foundations and the private sector for future awareness and education campaigns. The City should continue partnering with other agencies like the Spokane Regional Health District that have a considerable interest in improving bicyclist safety. Strengthening these partnerships and forming new ones will provide additional opportunities to increase awareness of active transportation safety issues.

BICYCLE MASTER PLAN PART 2 – BIKEWAY NETWORK FACILITY DEFINITIONS AND MAPS

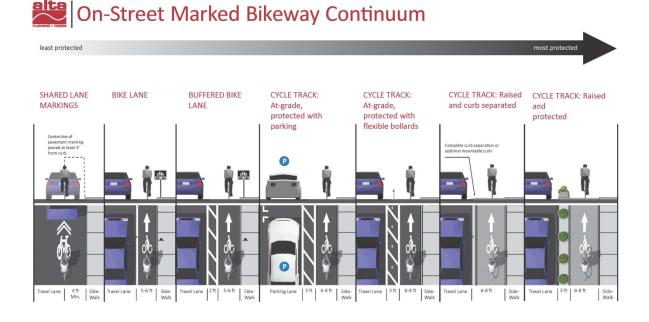
Providing a network of bicycle facilities throughout Spokane is fundamental to achieving the goals of this Plan. Additional bike lanes, roadway crossing improvements, multi-use trails, and other facilities are needed in order to encourage more Spokane residents to bicycle.

BIKEWAY NETWORK DEFINITION

Implementation of this Plan will establish roughly a 400 -mile network of bikeways throughout the city of Spokane. This Bikeway Network is composed of all of the locations throughout the city where specific improvements have either already been made or are proposed in the future to accommodate bicycles.

Almost all Bikeway Network segments will have some type of visible cue (i.e. a bike lane, a bike route sign, a pavement marking, a trail, etc.) to indicate that accommodations have been made for bicyclists. While the network will provide primary routes for bicycling, it is important to note that, by law, bicyclists are permitted to use *all* roadways in Spokane (except limited access freeways or where bicycles are otherwise prohibited). Therefore, the Bikeway Network will serve as a core system of major routes that can be used to safely access all parts of the city and other parts of the transportation system.

Figure 1. On-Street Marked Bikeway Continuum



With this update the city has changed the bikeway classifications. The goal of this change is to provide better information to users of the bike routes while moving facility design to the right on the continuum in Figure 1 whenever possible. The classification system now factors in the traffic volume on each facility. The new classifications are listed below and are summarized in greater detail in the following pages:

- High Traffic (Bike Lane)
- High Traffic (Shared)
- Moderate Traffic (Bike Lane)
- Moderate Traffic (Shared)
- Bike Friendly Route
- Neighborhood Greenway
- Shared Use Path
- Soft Surface Path

Figure 2 provides a matrix of daily traffic volumes that can be expected with each bike facility classification.

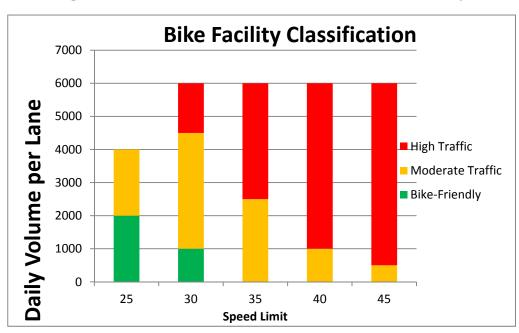


Figure 2. Bike Route Classification based on traffic volume and speed

High or Moderate Traffic (Shared):

A Shared Roadway designation is typically found on important roadways where bicycle lanes may not be feasible. The High and Moderate designation provides an indication of the level of traffic and/or conflict the cyclist can expect to experience. See figure 1 above for Bike Route Classification based on traffic volume and speed. A Shared Roadway may use on-street markings and signs to alert motorists and cyclists to the designation. Shared Lane Markings (aka Sharrows) are used to remind all roadway users that bicyclists may be present and are allowed to use the full lane while directing cyclists out of the "door zone". In cases of steep terrain, a "climbing lane" should be used on the uphill side of the roadway and sharrows should be used to guide cyclists in the downhill lane.

Figure 3. Examples of Shared Roadway treatments







High or Moderate Traffic (Bike Lane):

A bike lane is identified by on-street striping. Buffered bike lanes and cycle tracks are also included in this category. The High and Moderate designation provides an indication of the level of traffic and/or conflict the cyclist can expect to experience. The actual design will depend on the roadway width and traffic conditions. A 5 foot bike lane with a 3 foot buffer is preferred. As an alternative, a bike lane width of 6 feet is desirable. An on-street marking of a bicyclist and/or street signs identifying the bike lane may accompany the striping.

High traffic bike lane

- A collector, minor, or principal arterial
- Traffic lanes are striped
- Higher volume and/or speed as shown in Figure 2.
- Greater chance of conflicts between cyclists and vehicular traffic
- Attractive to advanced cyclists comfortable with taking the lane, or those who can keep up with traffic

Moderate traffic bike lane

- Typically a collector, minor, or principal arterial, but may include some local streets
- Centerline and/or traffic lanes are striped
- Attractive to advanced and intermediate level riders including typical commuter cyclists
- Any facility that doesn't fit the High traffic route or Bike-Friendly categories

Figure 4. Examples of potential bike lane designs







Cycle Tracks

A cycle track is an exclusive bike facility that combines the user experience of a separated path with the on-street infrastructure of a conventional bike lane. A cycle track is physically separated from motor traffic and distinct from the sidewalk. Cycle tracks have different forms but all share common elements—they provide space that is intended to be exclusively or primarily used for bicycles, and are separated from motor vehicle travel lanes, parking lanes, and sidewalks. In situations where on-street parking is allowed cycle tracks are located to the curb-side of the parking (in contrast to bike lanes).

Cycle tracks may be one-way or two-way, and may be at street level, at sidewalk level, or at an intermediate level. If at sidewalk level, a curb or median separates them from motor traffic, while different pavement color/texture separates the cycle track from the sidewalk. If at street level, they can be separated from motor traffic by raised medians, on-street parking, or bollards. These design features do raise different considerations – such as driveway conflicts, driver expectations, and maintenance issues that need to be addressed. By separating cyclists from motor traffic, cycle tracks can offer a higher level of security than bike lanes and are attractive to a wider spectrum of the public.

Figure 5. Examples of potential cycle track designs







Bike Friendly Routes:

A bike-friendly route is a low-volume route marked by bicycle signage and/or the use of shared lane markings. These routes are attractive to beginning and intermediate level riders. Other features include:

- Primarily local streets with a few collector arterials
- No centerline stripe except in CBD
- Cyclists can comfortably ride mixed with traffic bike lane not needed, but a few have them such as in the CBD.
- Low vehicle volumes, low vehicle speeds
- Posted speed 30 mph and less than 1,000 volume (ADT) per lane
- Posted speed 25 mph and less than 2,000 volume (ADT) per lane



Figure 6. Bike Friendly Route

Neighborhood Greenways:

Neighborhood Greenways are low-volume and low-speed streets that have been optimized for bicycle and pedestrian travel. Neighborhood Greenway treatments can be applied at several different intensities, which should be identified in detail during project design. Wayfinding signs, pavement markings, traffic calming and intersection treatments are potential elements of these facilities. Neighborhood Greenways are designed to attract bicyclists of all ages and abilities, especially those in the Interested but Concerned category. The design of the neighborhood greenway is flexible and will be tailored to meet the specific needs of the roadway. Below are examples of possible neighborhood greenway treatments.

Figure 7. Examples of Neighborhood Greenway treatments



Shared Use or Multiuse Path:

A shared use or multiuse path is an off-street facility designed for certain non-motorized uses. These paths have a minimum width of ten feet to accommodate two-way traffic. These paths are often identified by signs and barriers preventing auto-traffic from using the path. Examples include the Centennial Trail and the Fish Lake Trail.





Soft Surface Path:

A soft surface path is an off-street facility allowing non-motorized uses. These paths are unpaved and have a minimum width of 5 feet. Surfacing may be gravel or dirt. They often form a key connection in the bicycle network and may be designated for paving in the future.



Figure 9. Soft Surface Path

State of the Practice:

The City of Spokane endorsed the NACTO (National Association of City Transportation Officials) Urban Street Design Guide and Urban Bikeway Design Guide in November 2014. In an overview, the NACTO Urban Bikeway Design Guide states: "The purpose of the NACTO Urban Bikeway Design Guide (part of the Cities for Cycling initiative) is to provide cities with state-of-the-practice solutions that can help create complete streets that are safe and enjoyable for bicyclists.

The NACTO Urban Bikeway Design Guide is based on the experience of the best cycling cities in the world. The designs in this document were developed by cities for cities, since unique urban streets require innovative solutions. Most of these treatments are not directly referenced in the current version of the AASHTO Guide to Bikeway Facilities, although they are virtually all (with two exceptions) permitted under the Manual on Uniform Traffic Control Devices (MUTCD). The Federal Highway Administration has posted information regarding MUTCD approval status of all of the bicycle related treatments in this guide and in August 2013 issued a memorandum officially supporting use of the document. All of the NACTO Urban Bikeway Design Guide treatments are in use internationally and in many cities around the US."

Examples of bike facilities / techniques found in the NACTO guide that may be implemented in Spokane are provided below. There are numerous other suggested designs.

Colored Bicycle Facilities:

Colored pavement within a bicycle lane increases the visibility of the facility, identifies potential areas of conflict, and reinforces priority to bicyclists in conflict areas and in areas with pressure for illegal parking. Colored pavement can be utilized either as a corridor treatment along the length of a bike lane or cycle track, or as a spot treatment, such as a bike box, conflict area, or intersection crossing marking. Color can be applied along the entire length of bike lane or cycle track to increase the overall visibility of the facility. Consistent application of color across a bikeway corridor is important to promote clear understanding for all users.





Intersection Crossing Markings:

Intersection crossing markings indicate the intended path of bicyclists. They guide bicyclists on a safe and direct path through intersections, including driveways and ramps. They provide a clear boundary between the paths of through bicyclists and either through or crossing motor vehicles in the adjacent lane.





Bike Box at Intersection:

A bike box is a designated area at the head of a traffic lane at a signalized intersection that provides bicyclists with a safe and visible way to get ahead of queuing traffic during the red signal phase.





Protected Intersections:

A protected intersection is an at-grade road junction in which cyclists and pedestrians are separated from cars. Vehicles turning right (in countries driving on the right, or left in countries driving on the left) are separated by a car length from crossing cyclists and pedestrians, providing increased reaction times and visibility. Drivers looking to turn right have better visibility to cyclists and pedestrians as they can look to the side for conflicts instead of over their shoulders.





BIKEWAY NETWORK MAPS

Spokane's bicycle facilities network includes protected bicycle lanes, bike lanes, shared-use paths, neighborhood greenways, shared roadways, and bike-friendly routes. The development of bicycle facilities is expected to take place over the course of the next 20 years. A number of unforeseen circumstances may affect the way that Spokane's bike network will develop. The Bicycle Facility Network Development Maps are not intended to define a specific time frame for the development of bike facilities within the city. These maps represent how the network may develop over time recognizing that the network cannot be created immediately. If an opportunity to develop any of the facilities on the map arises, that opportunity should be pursued.

Existing Bikeway Network Map

Map BMP 1 shows all of the existing bicycle facilities in Spokane at the time of the adoption of the Bike Master Plan.

Future Bikeway Network Map

Map BMP 2 (Map TR 5) shows all the proposed bicycle facilities for the City.

FURTHER EVALUATION OF BICYCLE FACILITY RECOMMENDATIONS


The projects that are shown on the maps will require additional evaluation during the implementation process to determine if there are other factors that may either help or hinder their development.

Additional traffic analysis will be needed in some cases to determine the optimum design for specific locations and transportation capacity impacts, with the understanding that the network is a flexible tool that can and should be modified as circumstances dictate. Like other public projects, neighborhood involvement will also be an important part of the evaluation process. Some locations shown on the map may be determined, after more detailed analysis, to require different or more costly improvements and, therefore, may become longer-term projects. However, for every project, the first assumption will be that the bicycle facilities, as shown in the Bicycle Master Plan, will be implemented. If the city decides not to proceed with implementing the Bicycle Master Plan recommendation on a particular roadway an explanation shall be provided to clarify why it is not implementing a recommendation in the Plan.

Volume V, Appendix D

Part VII: Prior Transportation Chapter Excerpt

City of Spokane Comprehensive Plan



CHAPTER CONTENTS

4.1 IN	ITRODUCTION6
	MA GOAL AND REQUIREMENTS
Α	ND COUNTYWIDE PLANNING POLICIES10
4.3 VI	SION AND VALUES11
4.4 GC	DALS AND POLICIES 12
	TR 1 OVERALL TRANSPORTATION12
	TR 1.1 Transportation Priorities
	TR 2 TRANSPORTATION OPTIONS12
	TR 2.1 Physical Features
	TR 2.2 TDM Strategies
	TR 2.3 Pedestrian/Bicycle Coordination
	TR 2.4 Parking Requirements
	TR 2.5 Parking Facility Design
	TR 2.6 Viable Walking Alternative
	TR 2.7 Safe Sidewalks
	TR 2.8 Sidewalk Repair and Replacement
	TR 2.9 Crosswalks
	TR 2.10 Pedestrian Linkages Across Barriers
	TR 2.11 Pedestrian Access on Bridges
	TR 2.12 Pedestrian Access to Schools
	TR 2.13 Viable Bicycling
	TR 2.14 Bikeways
	TR 2.15 Bicycles on Streets
	TR 2.16 Bicycle Lanes and Paths
	TR 2.17 Facilities to Support Bicycling
	TR 2.18 Viable Transit
	TR 2.19 Service and Facility Support
	TR 2.20 Transit Shelters and Other Features
	TR 2.21 Transit Level of Service (LOS)
	TR 2.22 High Capacity Mass Transit
	TR 3 TRANSPORTATION AND LAND USE21
	TR 3.1 Transportation and Development Patterns
	TR 3.2 Reduced Distances to Neighborhood Services
	TR 3.3 Walking and Bicycling-Oriented Neighborhood Centers
	TR 3.4 Increased Residential Densities
	TR 3.5 Healthy Commercial Centers
	TR 3.6 Use of Design
	TR 4 EFFICIENT AND SAFE MOBILITY22
	TR 4.1 Street Design and Traffic Flow
	TR 4.2 Self-Enforcing Street Design
	TR 4.3 Narrow Streets
	TR 4.4 Arterial Location and Design
	TR 4.5 External Connections
	TR 4.6 Internal Connections
	TR 4.7 Holistic Plans
	TR 4.8 Freight and Commercial Goods

TR 4.9 Downtown Accessibility
TR 4.10 Downtown Street Network
TR 4.11 Consistency of Rules
TR 4.12 Law Enforcement
TR 4.13 Traffic Signals
TR 4.14 Signs
TR 4.15 Lighting
TR 4.16 Safety Campaigns
TR 4.17 Street Maintenance
TR 4.18 Sidewalk Maintenance
TR 4.19 Awareness of ROW Streetscape Elements
TR 4.20 Design and Maintenance of ROW Streetscape Elements
TR 4.21 Maintenance Responsibility for ROW Streetscape Elements
TR 4.22 Awareness of Maintenance Responsibility for ROW Streetscape Elements
TR 4.23 Transportation LOS
TR 4.24 Transportation LOS Coordination and Consistency
TR 4.25 Pedestrian Access to Parks
TR 5 NEIGHBORHOOD PROTECTION31
TR 5.1 Neighborhoods for Pedestrians
TR 5.2 Neighborhood Transportation Options
TR 5.3 Neighborhood Traffic Issues
TR 5.4 Traffic Calming Measures
TR 5.5 Arterials and Neighborhoods
TR 5.6 Neighborhood Traffic Speed
TR 5.7 Neighborhood Parking
TR 6 ENVIRONMENTAL PROTECTION
TR 6.1 Pollution
TR 6.2 Land Respect
TR 6.3 Transportation Alternatives and the Environment
TR 6.4 Street Cleaning
TR 6.5 Traffic Congestion
TR 6.6 Vehicle-Related Air Pollution
TR 6.7 Street Paving
TR 6.8 City Hall Goes Green
TR 7 SENSE OF PLACE
TR 7.1 Character and Pride
TR 7.2 Street Life
TR 7.3 Street Trees
TR 7.4 Pedestrian Buffer Strips
TR 7.5 Building Setbacks
TR 7.6 Sidewalk Use
TR 8 REGIONAL PLANNING
TR 8.1 Plan Collaboratively
TR 8.2 Efficient Regional Transportation
TR 8.3 Countywide Planning Policies
TR 8.4 Airfields
TR 8.5 Sharing Information

TR 9 EQUITABLE FUNDING	38
TR 9.1 Cost Information for Citizens	
TR 9.2 Environmental Impact Information	
TR 9.3 Dedicated Funds for Retrofitting	
TR 10 THE FUTURE	39
TR 10.1 Planning Integration	
TR 10.2 Innovation to Meet Spirit	
TR 10.3 Education	
4.5 EXISTING AND PROPOSED TRANSPORTATION SYSTEMS	40
4.6 STREET STANDARDS	57
4.7 TRANSPORTATION CAPITAL FACILITIES PROGRAM	80
4.8 INDIVIDUAL 20-YEAR TRANSPORTATION CIP PROGRAMS	85
4.9 SPOKANE MASTER BIKE PLAN	ation for Citizens tal Impact Information unds for Retrofitting TURE
4.10 MAPS	110
TR 1 Regional Pedestrian Network	
TR 2 Planned Bikeway Network	
TR 3 Arterial Network	
TR 4 Boulevards, Parkways and Area Classifications	
TR 5 Regional Freight and Goods, Airports, and Railroads	

Transportation: Shaping Spokane's Future

In planning for Spokane's transportation future, citizens discussed the many components of Spokane's transportation system, from driving to bicycling, from walking to taking the bus. Citizens also recognized that transportation has key relationships to other planning topics such as land use, urban design, neighborhoods, and social health. Citizens realized that transportation needs to be viewed not just as a way for people to move about the city but also as something that shapes the city and the lives of its residents.

This transportation plan is planning for Spokane's future—not just for the people or conditions of today but for those 20 years in the future. The plan considers the changing demographics, transportation needs and desires, and lifestyles expected in the future. It recognizes the need to look to the future and not limit tomorrow's transportation options by what is done today.



Key Transportation Themes that Shaped the Plan

Several themes or issues greatly influenced the planning for Spokane's transportation future. These are the themes about which citizens were consistently vocal. These themes arose early in the planning process and continued to surface throughout the development of the plan. Consequently, they greatly influenced the plan's content—the transportation vision, values, goals, and policies. It is imperative to understand these key themes in order to understand properly the rest of the plan.

The key transportation themes are:

- ♦ Citizens want viable transportation choices.
- Transportation has a key relationship to community quality of life.
- Transportation and land use are closely connected.
- The true costs of driving are complex and high.
- Design is important to transportation.

Wanted: Viable Transportation Choices

A primary theme of this plan is that citizens should have a variety of viable transportation choices. To be viable, a transportation choice needs to be safe, accessible, convenient, and attractive. The desire is to make it as easy for people to walk, take the bus, and bicycle as it is to drive. The reasons this plan focuses on providing citizens with transportation options and reducing dependency on driving include:

- ♦ The transportation desires and needs of all people should be respected. All citizens, including those who cannot or choose not to drive, should have viable transportation options.
- In the future increasing numbers of people may not physically or financially be able to drive.
- ♦ All people are pedestrians at some point—if nothing else people must walk to get to their automobiles.
- Continued dependency on driving may not be sustainable in the future, either economically or environmentally.
- Designing Spokane around the automobile decreases people-friendly environments and erodes the quality of community.



The focus is to increase transportation choices and reduce dependency on driving. The intent, however, is not to eliminate automobile use but to provide people with viable options to driving. The desire is to serve all people's transportation needs by providing transportation choices, including driving, for all. Furthermore, enhancing transportation options benefits those who drive by reducing congestion.

If alternatives to driving are to be used, however, they must be truly viable. All transportation options must be safe, accessible, convenient, and attractive. For instance, people might be more likely to use public

transportation if service is frequent, routes to transit stops are pedestrian friendly, and shops and services are clustered near stops in pleasant walking and social environments. Safety alone is a crucial factor. People will not choose transportation options they perceive to be unsafe.

The Relationship Between Transportation and Quality of Life

Transportation greatly impacts Spokane's quality of life, ranging from impacts on neighborhoods and air quality to the way people experience the city and each other. Spokane's neighborhoods, which are a major source of both pride and concern for city residents, are especially vulnerable to transportation impacts. Increasing amounts of traffic and speeding traffic are significant threats to the livability of city neighborhoods. Environmental impacts are also important. Many of the attractions that draw people to Spokane, such as great parks and easy access to recreational opportunities, are related to the environment. Finally, transportation also has a key role in fostering a community's sense of place. A city's character is often derived in large part from its transportation system—think of New York's active sidewalks, Seattle's ferries, and Portland's light rail system. Spokanites want to have an enjoyable experience as they travel in the city—and a more enjoyable experience once they get where they are going.

Recognize the True Cost of Driving (It's More than a Gallon of Gas)

Citizens spoke a great deal about the need to recognize the true cost of driving. It is important to recognize the true financial costs but also the environmental costs and costs to Spokane's quality of life. There are not only the costs to individuals but to the community as a whole. There are also the costs of being an auto-dependent society—a society where those without automobiles lack needed access to workplaces, grocery stores, and other essentials.

The desire for transportation choices and the need to protect Spokane's quality of life arise in part from recognition of these costs. One example of this issue's complexity and specific concerns that arise from it is that people living outside the city who drive on city streets contribute to congestion and to the deterioration of streets and city neighborhoods, yet they do not pay for street maintenance or improvements through city property taxes or bond issues. This problem increases with sprawl, as more people live outside the city and are dependent on driving for transportation.

It is especially important in this age of limited resources and fragile environments to recognize the true costs of driving.

The Land Use and Transportation Connection

There is a close, essential relationship between land use and transportation. How land is used affects what transportation choices are available or likely to be used. For example, the density of development impacts transportation, with lower densities decreasing the ability to provide mass transit or efficient bus service. The more spread out the city becomes and the more segregated land uses are, the farther people have to travel from home to work and play and the less likely they will be able to take the bus, bicycle, or walk.

Conversely, people's transportation choices, in turn, affect the use and enjoyment of land. For example, older neighborhoods close to the center of the city suffer from an increasing number of vehicles driving through them to outlying areas. As another example, the amount of land that must be devoted to moving or storing automobiles in an auto-dependent society is substantial.

But significantly, transportation facilities greatly affect how land is used or, in other words, transportation facilities are primary "drivers" of the urban pattern. For example, street improvements can induce greater use of automobiles and, thus, the need for even more land for moving and storing automobiles. But in addition, by facilitating development at the urban edge and beyond, street improvements can be a cause of the sprawling land use pattern that GMA is intended, in part, to reduce.

The Importance of Design

Design is an important issue in several respects. First, the large-scale design of Spokane's street system largely determines how—and how well—people get about the city. Street system design features such as the location and size of arterials, whether streets are one-way or two-way, and whether there is a transportation network for bicycles or and pedestrians all profoundly impact transportation. Second, concerns about the higher densities and mixed land uses needed to support alternative transportation modes often have to do with design. Citizens are concerned about how higher densities and mixed-uses will "fit" with surrounding areas. Finally, individual design features such as pedestrian buffer strips, bicycle paths and lanes, and bus shelters influence the availability, appeal, and use of transportation choices. Individual design features can also be used to direct traffic and calm traffic speed.

Current Trends

This plan's key transportation themes and its focus on the future are especially relevant given the increasing amount of driving that is occurring, including an increasing number of automobile trips, the increasing length of these trips, and increasing amounts of time spent driving. These trends are projected to continue in the future. The following table indicates these trends for Spokane County.

TABLE TR 1 CURRENT TRANSPORTATION TRENDS					
	1996	1998	2010 (projected)		
Number of Trips Taken In One Day in a Vehicle	1,548,952	1,547,069*	2,250,475		
Average Number of Vehicle Miles Traveled in a Day	6,313,806	6,603,756	9,500,475		
Average Peak Hour Commute Time (5:00-6:00 pm)	9.73 minutes	12.54 minutes	15.02 minutes*		

^{*}The drop in number of trips from 1996 to 1998 is due to a change in land use forecast methods used in 1998 as a result of GMA.

**2010 commute time assumes: (1) All transportation projects intended to improve capacity in SRTC's Regional Transportation Plan (RTP) are built and operational by 2010; (2) People's travel behavior will change in the future due to congestion (people will make shorter trips). Data Source: Spokane Regional Transportation Council. Data applies to the federal non-attainment area of Spokane County (areas where air quality standards are exceeded), which is essentially the urbanized area of the county.

These current transportation trends are deeply connected to the plan's primary themes or issues. The following table identifies some of these connections.

TABLE TR 2 CONNECTIONS BETWEEN TRANSPORTATION TRENDS AND THEMES					
Transportation Theme	Connection to Increased Automobile Use				
Wanted: Viable Transportation Choices	 Currently, Spokane is auto-dependent and lacks viable alternatives to driving. People drive because driving has been made easy and convenient; alternatives to driving must also be easy and 				
	 convenient if they are to be viable and used. Auto-oriented environments encourage automobile use but are not friendly to pedestrians, bicyclists, and transit users. 				
The Relationship Between	 Congestion degrades the efficient and safe mobility of people and goods. Increasing amounts of traffic and speeding traffic are 				
Transportation and Quality of Life	 a growing concern of neighborhood residents. Spokane's quality of life is threatened by congestion, more and faster traffic, and the inability to safely walk or bicycle. 				
Recognize the True Costs of Driving	 An auto-dependent society does not provide everyone with access to workplaces and other essentials of life. As individuals drive more, the community's financial, environmental, and quality of life costs increase. 				
J T T T T T T T T T T T T T T T T T T T	♦ When people lack the options of not driving or not driving as frequently or as far as they currently do, they lack those options for reducing their transportation expenses.				
	◆ Recent driving trends are partly the result of sprawl, a land use pattern made possible by the automobile and which has now made it difficult to live without one.				
The Land Use/Transportation Connection	 Higher land use densities and a mixture of land uses are needed in some areas of the city to support walking, bicycling, and transit as viable transportation alternatives. More driving leads to more land devoted to moving and 				
	storing automobiles.◆ The increased traffic that threatens Spokane's neighborhoods affects neighborhood land use.				
The Importance of Design	 Design features can be used to ease congestion and mitigate other negative effects of increased traffic. Design features can make driving, walking, bicycling, and taking the bus safer, more enjoyable, and more viable. 				
	 People are concerned about the design of the higher density and mixed-use buildings that are needed to support alternatives to driving. 				

4.2 GMA GOAL AND REQUIREMENTS AND COUNTYWIDE PLANNING POLICIES

GMA Transportation Planning Goal (RCW 36.70A.020)

The <u>Washington State Growth Management Act</u> (GMA) includes 13 goals, which were adopted to guide the development and adoption of comprehensive plans and development regulations. The following is the GMA goal for transportation:

"Encourage efficient multimodal transportation systems that are based on regional priorities and coordinated with county and city comprehensive plans."

GMA Requirements for Transportation Planning (RCW 36.70A.070)

The GMA requires that comprehensive plans include a transportation element. Although the GMA includes specific requirements for the transportation element, flexibility is written into the GMA so that jurisdictions can tailor their transportation plans to their own visions, goals, and needs. Key aspects of the GMA regarding transportation include:

- ♦ Considering many types of transportation, including walking, bicycling, driving, transit, rail, and air.
- Ensuring that all elements in the comprehensive plan are consistent, particularly the land use and transportation elements.
- ♦ Coordinating planning between jurisdictions and ensuring consistency between city, county, and regional plans.
- Establishing regionally coordinated level of service standards for arterials and transit routes.
- Ensuring that level of service standards adopted in the transportation element are maintained.
- ♦ Identifying transportation facility and service needs, including actions and requirements to maintain levels of service standards.
- Ensuring that adequate transportation service is provided concurrent with (or within six years of) development.

Countywide Planning Policies

The <u>Countywide Planning Policies and Environmental Analysis for Spokane County</u> (CWPPs), adopted by the Spokane Board of County Commissioners in 1994, include transportation as one of the nine policy topics. The CWPPs overview of the GMA's requirements for transportation planning states:

"Regional transportation systems include major highways, airports and railroads, as well as bikeways, trails and pedestrian systems. The Growth Management Act (GMA) encourages a variety of efficient transportation systems in order to reduce sprawl while improving the efficient movement of people, goods and services. Therefore, close coordination is necessary between transportation planning and the land use element of each jurisdiction's comprehensive plan. The Growth Management Act (GMA), as well as other state and federal legislation, requires transportation planning to be conducted on a regional basis.

According to RCW 36.70A, local jurisdictions must adopt and enforce ordinances which prohibit development approval if the development causes the level of service on the transportation facility to decline below the standards adopted in the transportation element of the comprehensive plan unless transportation improvements or strategies to accommodate the impacts of development are made concurrent with the development. The strategies could include increased public transportation services, ride-sharing programs, demand management strategies, and other transportation system management strategies."

Twenty-one CWPPs for transportation were adopted. The document's overview of the transportation policies states:

"The Countywide Planning Policies (CWPPs) propose that transportation planning in Spokane County be carried out by the Spokane Regional Transportation Council. Consequently, each jurisdiction's land use plan should be consistent with the regional transportation system.

The policies recognize the need to preserve corridors capable of providing for high-capacity transportation such as commuter lanes, rail, or dedicated busways. Through their comprehensive plans, local jurisdictions will be responsible for planning for developments along these corridors that would support public transportation services.

The Countywide Planning Policies also recognize the need to preserve our existing regional transportation system. New land developments would not be allowed to lower the <u>adopted</u> level of service of the existing transportation system. To accomplish this, developments would be required to pay for transportation improvements at the time of construction or to identify other transportation strategies to offset the impacts. These strategies could include increased public transportation services, ride-sharing programs and other alternative programs."

For the text of the 21 policies, consult the <u>Countywide Planning Policies and Environmental Analysis for Spokane County</u>, adopted December 22, 1994.

4.3 VISION AND VALUES

Spokane Horizons volunteers identified important themes in relation to Spokane's current and future growth. A series of visions and values was crafted for each element of the Comprehensive Plan that describes specific performance objectives. From the <u>Visions and Values</u> document, adopted in 1996 by the City Council, the Comprehensive Plan's goals and policies were generated.

Transportation refers to the circulation and network patterns for automobiles, pedestrians, bicycles, transit, rail, air, and freight that support land uses.

Vision

"Citizens of Spokane will have a variety of transportation choices that allow easy access and mobility throughout the region and that respect property and the environment."

Values

"The things that are important to Spokane's future include:

- Ensuring mobility and access within the city.
- Maintaining the ability to access quickly the outdoors from the city.
- ♦ Decreasing north-south congestion.
- Increasing the variety and public awareness of transportation choices.
- Developing and maintaining good public transit.
- Maintaining roads.
- Developing and maintaining pedestrian-oriented neighborhoods.
- Developing convenient access to the downtown area, increasing parking, bus service, light rail, and satellite parking with shuttles, and improving the pedestrian environment."

4.4 GOALS AND POLICIES

Goals and policies provide specificity for planning and decision-making. Overall, they indicate desired directions, accomplishments, or aims in relation to the growth and development of Spokane. Additional background and technical materials for this chapter are located in the Draft Comprehensive Plan/EIS, Volume 2, Chapter 18, Transportation.

lacksquare TR 1 OVERALL TRANSPORTATION

Goal: Develop and implement a transportation system and a healthy balance of transportation choices that improve the mobility and quality of life of all residents.

Policies

TR 1.1 Transportation Priorities

Make transportation decisions based upon prioritizing the needs of people as follows:

- Design transportation systems that protect and serve the pedestrian first;
- ♦ Next, consider the needs of those who use public transportation and non-motorized transportation modes;
- Then consider the needs of automobile users after the two groups above.

Discussion: This fundamental transportation policy is a statement of how the City of Spokane prioritizes people's transportation needs. It indicates a general priority of how the needs of people are considered. Applying this policy on a case-by-case basis will not mean that in all cases <u>bicycles or</u> pedestrians come first and automobiles last. The intent of the policy is not meant to be anti-automobile, but rather the intent is to accomplish the following:

First, following these priorities leads to the development of the type of community described in the adopted "Citywide Vision" statement and Transportation Vision and Values statements. Second, it increases the transportation choices available to people. Third, it lessens the negative impacts of automobiles, such as noise and air pollution, traffic through neighborhoods, and the need for additional parking. Fourth, it helps prepare Spokane for the future when more people may need alternatives to driving and the negative impacts of automobiles increase as Spokane's population increases. Fifth, it makes driving in Spokane quicker, more convenient, and safer by reducing vehicle congestion and, in some cases, by providing separate facilities for bicycles, pedestrians and transit.

Sixth, these priorities recognize that we are all pedestrians. Seventh, they also recognize that pedestrians, babies in strollers, people in wheelchairs, and people on bicycles can't compete with automobiles or trucks, yet they should be able to travel safely and comfortably. Those least able to cope with the physical and psychological stresses of the built environment should receive equal consideration. Finally, this policy recognizes that the city and region are auto-dominated without the variety of transportation choices desired by the community.

TR 2 TRANSPORTATION OPTIONS

Goal: Provide a variety of transportation options, including walking, bicycling, taking the bus, car pooling, and driving private automobiles, to ensure that all citizens have viable travel options and reduce dependency on automobiles.

Policies

TR 2.1 Physical Features

Incorporate site design and other physical features into developments that encourage alternatives to driving.

Discussion: Development that is oriented toward driving leads to people driving. Examples of such development include buildings set back far from the street and large parking lots in front of buildings. Development that includes physical features that encourage walking, bicycling, or taking the bus will foster use of those transportation alternatives. Physical features that



encourage walking include sidewalks, street trees, street lights, benches, pedestrian islands, clearly marked pedestrian pathways in parking lots, water fountains, rest-rooms, and display windows on the street in commercial areas. Physical features that encourage bicycling include bicycle paths, lanes, boulevards, and routes, bicycle racks and lockers, and showers and lockers at work sites. Improvements for transit riders include seating, shelters, and walkways.

TR 2.2 TDM Strategies

Use Transportation Demand Management strategies to reduce the demand for automobile travel.

Discussion: Transportation Demand Management (TDM) is an approach to solving transportation problems that focuses on reducing the demand for automobile travel rather than increasing the system capacity (supply) for automobile travel. TDM strategies should be particularly aimed at reducing the volume of single occupancy vehicles. TDM is a valuable tool with which to address transportation problems because it generally avoids the high environmental, financial, and human costs associated with capacity-oriented solutions, such as road construction. The Commute Trip Reduction Program provides TDM techniques locally.

TDM involves two types of strategies. One strategy reduces the demand for single-occupant automobiles. This is accomplished through programs, such as:

- Employer-subsidized bus passes and other financial incentives for transit use.
- Infrastructure changes, such as providing safe and convenient bicycle parking and safe and convenient bikeways from residential to work, school, and shopping locations, to increase the use of non-motorized modes of transportation.
- Parking management that reduces the amount of easy and cheap parking for employees provided this does not lead to an unacceptable reduction in available parking for residents in adjacent areas.
- Preferential parking for car pools and vanpools.
- The building of lockers, change rooms, and shower facilities for bicyclists.
- Ride match services.

The other TDM strategy reduces the overall need for travel by any means. This is accomplished through programs, such as:

- Flexible work schedules, including four-day work week.
- ♦ Teleworking (using telecommunications and computer technology to work from home to another location).

TDM techniques should be used to reduce the demand for both work-related travel and non-work related travel, such as shopping and errands.

TR 2.3 Pedestrian/Bicycle Coordination

Provide adequate City of Spokane staff dedicated to pedestrian/bicycle planning and coordination to ensure that projects are developed that meets the safety, access, and transportation needs of pedestrians, bicyclists, and other non-motorized transportation users.

Discussion: One of the main themes of this plan is that citizens should have viable transportation options. Accomplishing this requires the attention of City of Spokane staff from a variety of departments and disciplines. Some staff time, however, should be entirely devoted to the needs of pedestrians, bicyclists, and other non-motorized transportation users. This staff will work to accomplish the goals and carry out the policies of the City of Spokane's plans as they relate to non-motorized transportation users. Projects for the coordinator could include:

- ♦ Coordinating_with City of Spokane departments and other agencies to efficiently provide for transportation alternatives and facilitate the accomplishment of the city's transportation priorities.
- Incorporating bicycle/pedestrian facilities as early as possible into plans to reduce costs and take advantage of cooperative opportunities.
- Serving as a resource for city departments for facility standards (such as Americans with Disabilities Act (ADA) requirements) so issues can be efficiently addressed.
- Seeking funding sources for transportation alternatives.
- Developing and implementing design guidelines to ensure that public and private developments meet a variety of transportation needs.
- ♦ Developing transportation-related educational programs for both non-motorized and motorized transportation users.
- Encouraging promotional events for transportation alternatives.
- Supporting efforts to increase the number of combined bicycle/transit trips.
- Developing and implementing specific plans for non-motorized transportation users.
- Incorporating bicycle facilities into design standards for4 new development.
- Assisting Spokane to achieve higher bicycle friendly city ratings.
- Promoting Spokane as a bicycle friendly city.

Providing adequate City of Spokane staff dedicated to pedestrian and bicycle planning and coordination is the best way to ensure that the interests of the pedestrian and bicycling community will be incorporated in the formation of public transportation policy, the development of transportation facilities, and in the fair disbursement of public funds for this important and currently under-served community.

TR 2.4 Parking Requirements

Develop and maintain parking requirements for vehicles that adequately meet the demand for parking yet discourages dependence on driving.

Discussion: Parking standards should aim to meet the need for parking, not to provide large amounts or an abundant supply of parking. Parking standards should achieve a balance between providing enough parking to adequately meet the needs of customers and employees. Reducing parking requirements has other benefits, including decreasing the amount of space businesses must devote to parking, reducing parking lot size (and thus making them pedestrian-friendly), and freeing-up space to more easily enable sensitive parking lot design (see TR 2.5, "Parking Facility Design"), and that removing/re-striping of on-street parking may encourage/enable safer cycling.

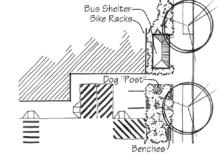
One concern is to ensure that commercial parking is not displaced onto adjacent residential areas. Parking requirements should correspond to land uses. For example, there are some land uses that have a lower parking demand rate, such as college campuses.

Possible ways to revise parking standards include reducing parking requirements, prescribing maximum as well as minimum parking requirements, increasing car pool preference parking spaces, and allowing on-street parking for mixed-use development that is oriented to transit users and pedestrians. This policy has a strong link to policy TR 2.2, "TDM Strategies."

TR 2.5 Parking Facility Design

Design parking facilities to enhance mobility for all transportation users (including those not driving) and to mitigate impacts on surrounding areas.

Discussion: Residents are frequently concerned about how parking facilities impact surrounding areas. For example, residents want parking lots to be visually attractive, unobtrusive, and accessible to all users, not just those in automobiles. The negative impacts of parking lots, which include noise, light, and their general visual impact, should be minimized. Such impacts can be mitigated through site design and design features, which include landscaping and fencing.



Clearly marked pedestrian pathways through parking lots create a safer environment for pedestrians than having to walk behind parked automobiles. The availability of design features, such as bicycle racks, bike lockers, bicycle shelters, bus shelters, benches, and places to secure dogs influence the ability of non-drivers to access the places served by parking lots. The siting of parking lots, whether they are in front of buildings or to the rear or underground, affects mobility and impacts on surrounding areas. Parking lots should be user-friendly to pedestrians, bicyclists, and transit users, as well as drivers.

TR 2.6 Viable Walking Alternative

Promote and provide for walking as a viable alternative to driving.

Discussion: People should be able to walk safely and conveniently, particularly within a city. Walking should be a viable option for those who desire or need to walk for transportation. In addition, at some point, everyone is a pedestrian since people must walk to get to their automobile, bicycle, or bus. Pedestrian activity, however, also contributes to the health and vitality of cities. An active street life makes places appealing and increases a feeling of safety. Walking, however, also adds to the public interaction and community socialization that is key to healthy community life.

TR 2.7 Safe Sidewalks

Provide for safe pedestrian circulation within the city; wherever possible, this should be in the form of sidewalks with a pedestrian buffer strip or other separation from the street.

Discussion: It is essential that pedestrians be able to walk safely and easily within the city. Besides being safe, the pedestrian environment should feel safe.



Providing a separation between streets and sidewalks has many benefits for creating safe, usable sidewalks. Separation creates a buffer for a feeling of safety from automobiles, reduces the amount of water and gravel and other debris thrown on sidewalks from passing automobiles, and prevents curbcuts and driveway aprons from protruding onto sidewalks. A separation also provides a place for fire hydrants, poles, signs, trashcans, recycling bins, and other obstacles. A separation additionally provides places to store snow, plant trees, and absorb runoff.

The preferred separation is a pedestrian buffer strip. Pedestrian buffer strips, also known as planting strips, can be landscaped with a variety of treatments, not just grass (see policy TR 7.4, "Pedestrian Buffer Strips").



In some cases, some other type of pedestrian pathway, such as a trail or staircase, may be preferred to the separated sidewalk. The type of pedestrian circulation provided may differ according to the type of street, topography, or unique circumstances.

In situations where a separation from the street is constrained, such as by topography or existing development, deviations from this policy can be granted by the Design

Review Committee upon a finding that an alternative design is necessary to achieve the spirit and intent of the Comprehensive Plan. The potential additional cost to achieve separation is not, in itself, justification for a policy deviation. The separation between sidewalks and streets is the preferred, *expected* form of sidewalk design. Deviations from the separation design are to be for truly exceptional cases—the exception, not the rule.

TR 2.8 Sidewalk Repair and Replacement

Repair and replace broken and uneven sidewalks to improve safety and to encourage use by pedestrians.

Discussion: Traditionally in Spokane, the repair of sidewalks has been the responsibility of the adjacent property owner. Within some Community Development neighborhoods, some federal funding has been allocated towards sidewalks. One potential way to accomplish this policy on a citywide basis is for the City of Spokane to conduct a citywide assessment of the current condition of existing sidewalks. At the same time potential alternatives for funding resources should be identified. A sidewalk repair and replacement program should be developed based on identified needs and funding alternatives. This is an example of a needed program that should be developed by city staff dedicated to pedestrian/bicycle coordination (see policy TR 2.3, "Pedestrian/Bicycle Coordination").

TR 2.9 Crosswalks

Establish and maintain crosswalks at key locations used by pedestrians.

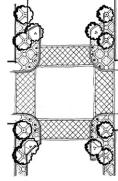
Discussion: Key locations for crosswalks include heavily traveled street crossings, transit stops, parks, and school sites. Crosswalk types include the traditional crosswalk formed by painted lines or distinctive crosswalks, such as those surfaced with scoured or colored concrete or brick pavers.

TR 2.10 Pedestrian and Bicycle Linkages Across Barriers

Provide pedestrian and bicycle linkages between major activity areas where features that act as barriers prevent safe and convenient access.

Discussion: Due to geographic or man-made features such as steep hillsides or freeways, special linkages may be needed to provide safe and convenient pedestrian and bicycle access. Existing examples of such linkages include the staircases with bike wheel channels linking Peaceful Valley with Browne's Addition and the pedestrian bridge spanning I-90 in the East Central neighborhood.

Pedestrian and bicycle bridges or skywalks should not be developed where pedestrians can be safely accommodated at the ground level through other techniques, such as crosswalks, pedestrian islands, and traffic calming devices.



TR 2.11 Pedestrian and Bicycle Access on Bridges

Provide safe pedestrian and bicycle access and an aesthetically pleasing environment on bridges.

Discussion: Bridges serve as important links within the community. As part of the city's transportation network, bridges should provide safe pedestrian and bicycle access. Since by their nature bridges present sensitive design issues and there is no one answer for how to provide pedestrian and bicycle access for all bridges. The type of pedestrian and bicycle access can vary between bridges to be appropriate to the particular bridge and the opportunities and limitations the bridge and its site present. Access on bridges might vary from both sides of the bridge, to just one side, to perhaps access beneath or above the vehicle deck area. What is essential is that access be available and safe. Pedestrian and bicycle facilities on bridges should also be aesthetically pleasing.

TR 2.12 Pedestrian and Bicyclist Access to Schools

Enhance the pedestrian and bicycle environment along routes to schools to provide a safe walking environment for children.

Discussion: Providing a safe walking and bicycling environment for children on their way to school increases their safety and encourages them to develop the habit of walking and bicycling. The GMA requires the Transportation Element of the Comprehensive Plan to "include a pedestrian and bicycle component to include collaborative efforts to identify and designate planned improvements for pedestrian and bicycle facilities and corridors that address and encourage enhanced community access and promote healthy lifestyles" [RCW 36.70A.070(6)(a)(7)]. Simply stated, a bicycle and pedestrian component is now specifically required in a community's comprehensive plan. This supports goal 3 of the GMA, to encourage efficient multimodal transportation systems.

Ways to accomplish this include:

- Encouraging school routes not to cross arterials.
- Having user-activated lights at intersections where arterials must be crossed.
- Implementing safety patrols with traffic-control signs at busy street crossings.
- Working with schools to promote walking and bicycling groups.
- Strengthening and enforcing pedestrian right-of-way laws.

TR 2.13 Viable Bicycling

Promote and provide for bicycling as a viable alternative to driving.

Discussion: Bicycling should be a viable transportation option so that the community has a full spectrum of transportation choices. Viable transportation for bicycling includes being safe, efficient, and quick. While bicycling can also serve recreational purposes it needs to be respected and accommodated as a mode of transportation.



TR 2.14 Bikeways

Provide safe, convenient, continuous bikeways between activity centers and through the city.

Discussion: Some city streets are more bicycle friendly than others due to hills, traffic flow, speed, and the access they provide for bicyclists. Providing bicycle facilities that link city centers and the downtown core through identified corridors will encourage utilitarian cycling. This will serve to decrease traffic and its intrinsic problems (e.g. air and noise pollution). Bikeways should be designed and maintained that are clearly marked, safe, and that serve the needs of bicyclists for both thru-routes and destinations.

TR 2.15 Bicycles on Streets


Provide safe accommodations for bicyclists on the street system, which will continue to be the primary route system for bicyclists.

Discussion: The street system serves to connect citizens throughout the city. City of Spokane staff should coordinate with designers, engineers, law enforcement, "citizen advisory boards" such as the Bicycle Advisory Board, Department of Licensing, and educators to ensure that the street environment is safe and practical for bicyclists. All street users should be taught to understand and respect the rights of other street users to ensure safe and pleasant travel. Bicycles are legal on all public roadways unless specifically prohibited. Drivers Education classes could include detailed information about bicycling and the need for cooperation among road users while laws pertaining to bicyclists should be strictly enforced.

TR 2.16 Bicycle Lanes, Boulevards and Paths (Bicycle Facilities)

Use marked on-street bicycle lanes, bike routes and offstreet bicycle paths in addition to the street system to provide for bicycle transportation within the city.

Discussion: Marked bicycle facilities will form the backbone of the bicycling transportation network. (See policy TR 2.14, "Bikeways") Bicycle facilities with marked on-street bicycle lanes or off-street bicycle paths are often desirable to accommodate the differences in ages, abilities, and purposes of bicycle riding.



Because narrowing travel lanes has the positive effect of calming traffic speeds to within legal limits, adding bicycle lanes to arterials has the dual effect of traffic calming as well as encouraging the use of bicycles. A fully separate, off-street bicycle system is costly and often impractical, particularly in existing neighborhoods. However, the city's off-street bicycle path system could be expanded into a safer and more widespread connecting system. The following elements could help accomplish this: (1) occasional scenic bicycle paths with few intersections, (2) additional bicycle paths in new subdivisions, and (3) an expanded system in older neighborhoods. Such paths, however, are often not favored by commuting and utilitarian cyclists. Rather, connection with neighborhoods can be facilitated through the creation of other options, to include bicycle boulevards or thoroughfares. These routes make use of appropriate automobile traffic calming measures to create a safe travel environment for bicycles and pedestrians. Auto traffic and parking along both sides of the street may be allowed where appropriate. Additionally, bicycle-activated crossings should be placed at busy intersections.

TR 2.17 Facilities to Support Bicycling

Provide facilities that support bicycling to make it more feasible for transportation and recreation.

Discussion: Physical features are needed to enable the use of bicycles, just as physical features, such as parking, enable the use of automobiles. Such features for bicycles include short and long-term bicycle parking and locker rooms or other facilities for changing clothes and showering. They should be provided at a variety of locations where bicycles can be used for transportation or recreation, such as workplaces, schools, parks, transit facilities, and park-and-ride lots.

TR 2.18 Viable Transit

Provide transit services and facilities, including bicycle facilities, that make transit a viable transportation option for all segments of the community; the City of Spokane will work with Spokane Transit Authority to accomplish this.

Discussion: To accomplish this plan's goal of providing a variety of transportation options and reducing dependency on automobiles, transit will need to appeal to those currently not using transit as well as to those currently using and relying on it.

Making transit a viable transportation option for all segments entails balancing the variety of transportation needs of citizens. For example, people who use transit for much of their transportation have different needs in comparison to people who use transit less frequently, while people who live further away from the center of the city have different needs from those who live closer to the center. Disabled people also have their own needs. People attending special events, such as Bloomsday, or large events, such as those at the Convention Center or Spokane Arena, have other transit needs.

Providing for and balancing these different transit needs may require different types of transit or transit service. For example, for outlying parts of the city, transit routes that run only on arterials may be preferred so that service is fast and direct. For neighborhoods closer to the center of the city, transit routes on both arterial and non-arterial streets may be preferred, allowing service to be closer to users. Van transit might serve neighborhoods with fewer riders or riders who have physical mobility challenges. Additional or flexible transit service could serve the needs of those attending special or large events.

TR 2.19 Service and Facility Support

Ensure that street standards, land uses, and building placement support the facilities and services needed along transit routes to make transit viable.

Discussion: The City of Spokane and STA need to work together to implement this policy, which is essential to making transit a viable transportation option. For example, it is essential that street and site plan standards support transit and should be followed consistently.

TR 2.20 Transit Shelters and Other Features

Provide transit shelters, bus benches, and other features that support transit use in key locations, such as where transit use is especially wanted.

Discussion: Physical features can enhance the experience of being a transit user. Such features include transit shelters, bicycle racks and lockers, and good pedestrian pathways to and from transit stops. These features are needed at both ends of the transit trip when the transit rider becomes a pedestrian, bicycle rider, or driver and should be attractive as well

as functional. Such features can be identified and their design facilitated during neighborhood planning stages to reflect individual neighborhood needs and character (see TR 5.3, "Neighborhood Traffic Issues").

TR 2.21 Transit Level Of Service (LOS)

Establish and measure transit levels of service to meet concurrency requirements and assure that transit can compete with other transportation modes within 20 years as outlined in the <u>Regional Transportation Plan.</u>

Discussion: The GMA requires that level of service (LOS) standards be concurrent with growth. Since the City of Spokane is not a provider of transit, it must work with the STA to implement the transit LOS standards identified in the <u>Regional Transportation Plan</u> (RTP). Additional transit service will be provided as density and, therefore, need evolves. In areas where roadway level of service allows more congestion in order to balance the needs of pedestrians and automobiles, such as high-density residential corridors, the goal is to maintain efficient transit schedules by using the least costly method possible. This might include converting parking lanes

or general traffic lanes into high occupancy vehicle (HOV) lanes or transit-only lanes during commute hours, building intersection queue-jumper lanes, and allowing signal priority devices for transit.

LOS is established and measured to support the transportation and land use goals established for the city and region and to meet concurrency requirements. When LOS falls below or congestion exceeds the standard, mitigation should be considered that takes into account the City of Spokane's transportation and land use goals.

The downtown area Super Accessibility Zone should include downtown Spokane and areas adjacent to the downtown area with housing or uses, such as hospitals, that could benefit by the increased transit service. The downtown zone could be bordered on the south by 14th Avenue, on the east by Hamilton, on the north by Indiana, and on the west by Hangman Valley. A couple of service arms might be extended to Sprague and Division. Within the zone, buses might run on both arterials and neighborhood streets.

A document known as The Concurrency Management System for the Spokane Region was adopted by the Spokane Regional Transportation Council on September 10, 1999 and published on April 24, 2001.

TR 2.22 High Capacity Mass Transit

Provide high capacity mass transit along corridors to connect to and from downtown Spokane to serve the city and the region's growing populations and activity centers.

Discussion: High capacity mass transit provides citizens with another transportation option and is a tool to facilitate development in desired areas. Transportation Policy 7 of the Countywide Planning Policies states, "In the long-term, growth and change will necessitate the designation of specific transportation corridors which can support high capacity transportation." SRTC has studied the possibility of light rail transit as part of its Major



Investment Study (MIS) of the South Valley Corridor. One alternative of the study is light rail transit that connects downtown Spokane and Liberty Lake. Stops at the Spokane Interstate Fairgrounds, University City Shopping Center, and about a dozen other locations would be included. In the future the route has the potential of being expanded in either direction. To the west it might expand to reach the Spokane International Airport while to the east it could go to Coeur d'Alene.

This policy supports the development of some type of high capacity mass transit. SRTC's South Valley Corridor study indicates that the east-west corridor is the most likely place for mass transit to be feasible. The North Spokane Corridor (north-south freeway) provides another opportunity, however, since it is being planned with sufficient right-of-way to allow for the addition of high capacity mass transit in the future.

■ TR 3 TRANSPORTATION AND LAND USE

Goal: Recognize the key relationship between the places where people live, work, and shop and their need to have access to these places; use this relationship to promote land use patterns, transportation facilities, and other urban features that advance Spokane's quality of life.

Policies

TR 3.1 Transportation and Development Patterns

Use the city's transportation system and infrastructure to support desired land uses and development patterns, especially to reduce sprawl and encourage development in urban areas.

Discussion: Transportation and land use planning must be coordinated for the city to function smoothly, efficiently, and healthily. Investments in new transportation infrastructure can have both positive and negative impacts on the city. For example, while it may be relatively easy to build new streets or expand existing streets at the edge of the city to add transportation capacity, that can lead to sprawling development that, in the long run, is costly to the city.

This policy is particularly important given two goals of the GMA, which state:

- "Encourage development in urban areas where adequate public facilities and services exist or can be provided in an efficient manner."
- "Reduce the inappropriate conversion of undeveloped land into sprawling, low density development."

TR 3.2 Reduced Distances to Neighborhood Services

Provide a variety of services within neighborhoods that are convenient to and meet the needs of neighborhood residents, decreasing the need for driving.

Discussion: Providing a variety of services within neighborhoods decreases the distances needed to travel to meet daily needs, making opportunities for walking and bicycling more feasible. The services are intended to serve the daily needs of neighborhood residents, not to draw people from outside the neighborhood. Furthermore, the design of the buildings housing these services must be compatible with the neighborhood.

TR 3.3 Walking and Bicycling-Oriented Neighborhood Centers



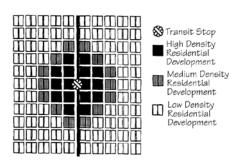
Incorporate physical features in neighborhood centers to promote walking, bicycling, and other non-motorized modes of transportation to and within the centers, reducing the need for driving.

Discussion: This policy, though similar to TR 2.1, "Physical Features," is included to ensure that the neighborhood services desired in TR 3.2, "Reduced Distances to Neighborhood Services," are walking and bicycling oriented. Development that requires driving to the development and from place to place within the development should be avoided.

TR 3.4 Increased Residential Densities

Increase residential densities, as indicated in the land use element of the City of Spokane's Comprehensive Plan, to support the efficient functioning of transit and mass transit.

Discussion: Residential densities relate strongly to transportation options. Lower densities decrease the ability to provide efficient alternative transportation modes while higher densities increase the ability. Furthermore, sprawling growth increases the stress on the transportation system in that the more spread out the city becomes, the farther people



have to travel and the less likely they will be to walk, bicycle, or take the bus. This policy does not mean that there will be no single-family residential areas in the city. This policy has an essential link to policy TR 3.6, "Use of Design."

TR 3.5 Healthy Commercial Centers

Maintain healthy commercial centers within the city that satisfy the shopping and service needs of residents to reduce the amount of driving, utilize existing transportation infrastructure and services, and maintain the city's commercial tax base.

Discussion: Maintaining healthy commercial centers within the city has several advantages for city residents:

- ♦ They can choose to travel shorter distances.
- ♦ They have more options for how to travel.
- Existing transportation services and infrastructure can be utilized.
- Profitable commercial centers contribute to the city's tax base.
- ♦ It increases community pride.

Ideas for creating such centers include:

- Incorporating housing as part of the center.
- Providing housing in a variety of forms, such as in second and third stories of buildings, loft-style housing, and townhouses.
- Reducing costs of some City of Spokane services and utilities, such as trash pick-up.
- Pursuing public/private partnerships to save historic buildings and adapt to new uses.

TR 3.6 Use of Design

Facilitate the acceptance of densities that support alternative modes of transportation and businesses within neighborhoods by ensuring compatible design of mixed-use and non-single family residential buildings to protect neighborhood character.

Discussion: Design that is sensitive to the community and its character is crucial to the successful implementation of this transportation plan. Sensitive design is important to

accomplish key transportation goals. For example, while mixed-uses are needed in some areas to support alternative transportation options (or at least make it feasible to drive shorter distances), the design of the mixed-use buildings needs to be compatible with the surrounding neighborhood to be acceptable to neighborhood residents. This policy supports and has a strong link to policies TR 3.2, "Reduced Distances to Neighborhood Services" and TR 3.4, "Increased Residential Densities."



Goal: Design and maintain Spokane's transportation system to have efficient and safe movement of people and goods within the city and region.

Policies

TR 4.1 Street Design and Traffic Flow

■ TR 4 EFFICIENT AND SAFE MOBILITY

Use street design to manage traffic flow and reduce the need for street expansions.

Discussion: Street design can affect the amount and speed of traffic. This concept applies to both arterials and local access streets, which have different purposes for both the amount and speed of traffic (see policy TR 4.2, "Self-Enforcing Street Design"). Street design elements can also be used in place of street expansions, or "capacity improvements," to manage congestion, primarily along arterials. Such design elements, also known as "traffic engineering techniques," include limiting access along arterials to improve traffic flow, prohibiting parking along arterials, using left-hand turning channels, and providing space for bicycles on arterials to keep all traffic

flowing smoothly and to increase the viability of bicycling. This policy applies to the design of both arterials and local access streets.

TR 4.2 Self-Enforcing Street Design

Design streets to discourage drivers from speeding and increase the safety of pedestrians, bicyclists, other drivers, and every person and animal in the city.

Discussion: Speeding traffic is a major concern to city residents. Faster traffic speeds shorten the time drivers have to react, make drivers less able to yield to pedestrians, create noise pollution, and contribute to road rage. Within neighborhoods, cut-through traffic results in inappropriate, excessive traffic through neighborhoods and also *speeding* traffic through neighborhoods, resulting in decreased safety and declining neighborhood quality of life. Streets can be designed through their width and use of traffic calming devices to discourage speeding and increase safety. While the intent of this policy is to discourage speeding traffic and not to stop traffic altogether, this policy needs to be balanced with the need to design streets to reduce traffic congestion and idling time (see TR 6.5, "Traffic Congestion").

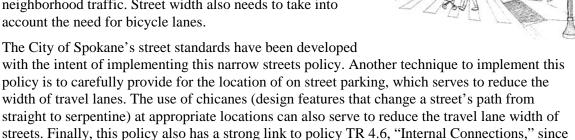
TR 4.3 Narrow Streets

Build streets with the minimum amount of street width needed to serve the street's purpose and calm traffic.

Discussion: Streets should be constructed as narrow as possible. Narrow streets are less costly to build, require less maintenance, reduce storm water runoff, help reduce the speed of traffic, conserve land for other uses, and are safer for pedestrians.

Narrow streets also serve as an effective traffic calming measure. Calming traffic is important to Spokane neighborhoods (see TR 5.4, "Traffic Calming Measures").

This does not mean, however, that all streets will be narrow since street widths vary according to the street's function. For example, arterials are wider than streets serving only neighborhood traffic. Street width also needs to take into account the need for bicycle lanes.



TR 4.4 Arterial Location and Design

narrow streets.

Assure that both the location and design of arterials are compatible with existing and proposed land uses in the areas through which they pass.

providing greater connectivity and access addresses some of the access concerns raised by

Discussion: The integrity of the areas through which arterials pass should be protected while meeting the citywide interests that arterials serve. Both the location and design of arterials are important to minimize negative impacts on adjacent areas. For example, new arterials that divide neighborhoods should be avoided. Existing arterials that pass through neighborhoods should be designed to allow people to cross the arterial safely. Arterials that pass through commercial areas should be designed to provide safe and convenient access to those areas for pedestrians and bicyclists, as well as drivers. Streets in commercial areas need to be commercially friendly. Examples

of specific design issues include the use of couplets and one-way versus two-way streets. This policy has strong links to policies TR 4.10, "Downtown Street Network" and TR 7.2, "Street Life."

TR 4.5 External Connections


Design subdivisions and planned unit developments to be well-connected to adjacent properties and streets on all sides.

Discussion: It is important that subdivisions and planned unit developments (PUDs) be connected to their surrounding areas and the larger community and not be physically isolated because of poor transportation connections. With good connections for pedestrians, bicyclists, and automobiles, traffic is spread more evenly, reducing congestion and impacts on adjacent land uses. One intent of this policy is to stop the development of gated communities that are isolated and disconnected from their surroundings. Subdivisions and PUDs should have multiple ingress and egress points to enable good transportation connections. The connections should not, however, result in inappropriate cut-through traffic through neighborhoods; connections should direct traffic onto appropriate streets. Connections are needed for all transportation users and can take the form of both streets and paths.

TR 4.6 Internal Connections

Design communities to have open, well-connected internal transportation connections.

Discussion: Internal transportation connections are important for neighborhoods, subdivisions, and PUDs to promote ease of access. Long, confusing routes should be avoided to create greater efficiency. Shorter block lengths, which result in more frequent intersections than longer block lengths, provide greater opportunities for connection, make it easier for people to find their way around the city, and have the



additional significant benefit of helping to keep vehicle speeds low. Block lengths could be tied to lot sizes and the number of lots in a block, instead of purely a block length measurement figure. Other ways to help accomplish a more open, well-connected network is by connecting streets and avoiding cul-de-sacs and vacating streets. Where cul-de-sacs or vacating streets cannot be avoided, pedestrian pathways, bikeways, and bike routes that link areas should be provided.

TR 4.7 Holistic Plans

Require a transportation master plan as part of any subdivision, PUD, institutional master plan, or other major land use decision process.

Discussion: The intent of this policy is to ensure that new communities that are planned within the city relate to and connect with the larger community. Developments should not be planned piecemeal. The plan should identify transportation features such as the external and internal connections, connecting streets, arterials, public paths for pedestrians and bicyclists, transit stops, and major transportation generators, such as schools, parks, and commercial areas.

TR 4.8 Freight and Commercial Goods

Accommodate moving freight and commercial goods in ways that are safe, cost efficient, energy efficient, and environmentally friendly.

Discussion: Freight and commercial goods are crucial to supporting the daily needs of people within the city. The movement of goods is also important to businesses for retaining existing business and providing for expansion. While planning for the movement of goods, it is also

important to maximize safety and quality of life in neighborhoods, the city, and the surrounding region. Ways to accomplish this include:

- Designating truck freight routes through the city that provide appropriate access without compromising neighborhood safety and livability. Concerns include noise, pollution, and congestion.
- ♦ Allowing small commercial trucks to travel on neighborhood streets to deliver supplies to home businesses.
- Giving priority and incentives to environmentally friendly and energy efficient modes of freight movement including rail, non-polluting vehicles, and alternative fuels.
- Supporting intermodal freight transfer facilities (land to air, rail to street, interstate trucking to local delivery).

TR 4.9 Downtown Accessibility

Ensure that downtown Spokane is accessible and friendly to all types of transportation users.

Discussion: It is especially important that the downtown area, as Spokane's heart and center, is accessible to everyone. Pedestrians, people in wheelchairs, bicyclists, and drivers should be welcome and able to travel safely and efficiently downtown.

TR 4.10 Downtown Street Network

Redesign and construct the downtown street network to encourage people to come to downtown Spokane and not to speed through it.

Discussion: While downtown traffic should flow smoothly, it should not be so fast that it is dangerous or uncomfortable to pedestrians or bicyclists and degrades street activity or otherwise detracts from commercial activity. Traffic moving rapidly through downtown is detrimental to pedestrian and bicyclist safety and comfort and does not encourage drivers to stop and use downtown; instead, downtown is perceived as a place through which to drive.

Traffic calming devices can be one way to implement this policy. Center islands, medians, and angled parking may be especially appropriate in downtown Spokane. Converting one-way streets to two-way streets can also slow the speed of traffic while making it easier to move around downtown.

This policy is directed to the speed of traffic through downtown, intending to avoid excessive speed. Traffic needs to flow smoothly, however, to avoid unwanted congestion and achieve air quality goals.

TR 4.11 Consistency of Rules

Strive for consistency in setting speed limits, designating and locating arterials, and developing other transportation rules.

Discussion: Inconsistencies or inequities in transportation rules lead to increased confusion and violations, both intentional and unintentional. Consistency of rules supports a greater common understanding, awareness, and acceptance. Speed limits, for example, that vary from street to street or from one section of an arterial to another are confusing and unclear. Examples of rules include speed limits, designation and location of arterials, and location of traffic calming devices.

TR 4.12 Law Enforcement

Enforce traffic laws for all modes of transportation rigorously to protect the public health and safety.

Discussion: Enforcing traffic laws for all transportation users is needed. This includes:

- Enforcing speed limits.
- Promoting respect for crosswalks, such as automobiles (whether parked or moving) not blocking crosswalks.
- Increasing drivers' knowledge of pedestrian and bicyclists' rights through education.
- Enforcing laws that pedestrians and bicyclists must obey to include preventing bicycles on sidewalks in the downtown business center.
- Enforcing laws against driving while under the influence of alcohol or drugs.

TR 4.13 Traffic Signals

Place and time traffic signals to ensure coordinated, smooth, and safe movement of traffic.

Discussion: Traffic signals should be placed and their timing adjusted to encourage smooth, safe traffic flow, both pedestrian and vehicular. Using traffic signals to control left turns can assist with traffic flow, as can altering traffic signals to accommodate periods of heavy traffic, such as morning and evening commute times. Adding cycling-specific/aware traffic signals along bike routes and bikeways would encourage bicycling and potentially add bicycle safety and awareness to vehicular commuters. Pedestrians need enough time to cross streets; providing pedestrian-activated traffic signals assists with this.

TR 4.14 Signs

Use signs to achieve transportation goals.

Discussion: Signs can help achieve Spokane's transportation goals. For example, signs can enhance mobility by facilitating efficient flow of traffic, improve the safety of pedestrians and bicyclists, and add to a sense of place. Signs should be clear, readable, and placed with care. Signs should not be hazardous to pedestrians or block their paths.

TR 4.15 Lighting

Provide different degrees of lighting for safety and convenience based on the use of streets and sidewalks and the needs of residents.

Discussion: Lighting enhances the safety of transportation users, especially pedestrians and transit users. Lighting is especially needed at bus stops, crosswalks, bicycle rack, and bicycle shelter areas. The hours and intensity of effective lighting varies according to the location. The placement, color, and intensity of lighting should all be addressed so that the lighting does not detract from surrounding areas while improving safety. The lighting should fit the character of the place it is illuminating.

TR 4.16 Safety Campaigns

Implement public safety campaigns aimed at driver, pedestrian, and bicyclist awareness of and respect for each other.

Discussion: Public safety campaigns can increase the safety of all transportation users, particularly pedestrians and bicyclists. These safety campaigns, which can be sponsored through schools, service clubs, public health, and other organizations, should include the need to respect all transportation users and the need for all transportation users to travel responsibly.

TR 4.17 Street Maintenance

Keep streets well maintained and clean for the benefit of drivers, bicyclists, and pedestrians.

Discussion: Well-maintained and clean streets have many benefits: improved conditions for driving and bicycling, increased city pride, and improved air quality. Well-maintained streets include the removal of debris, gravel, glass, and snow and the prompt filling of potholes. Poorly

maintained streets are especially hazardous to bicyclists. Better maintenance can be accomplished by placing a high priority on public spending for maintenance and cleaning.

TR 4.18 Sidewalk Maintenance

Keep sidewalks clean and well maintained.

Discussion: Gravel, snow, over-hanging vegetation, and cracks all present obstacles for pedestrians. Better maintenance by private property owners eliminates many of these problems. Neighborhood groups could also be used to address concerns.

TR 4.19 Awareness of ROW Streetscape Elements

Increase the understanding and awareness of the essential importance of pedestrian buffer strips, medians, traffic circles and other right-of-way streetscape elements in protecting public safety and enhancing community.

Discussion: Right-of-way (ROW) streetscape elements are key tools to help accomplish Spokane's transportation goals. Their design, placement, and maintenance greatly influence many transportation goals, including efficient and safe mobility, transportation options, sense of place, neighborhood protection, and environmental protection. An increased understanding and awareness of the importance of ROW streetscape elements and how they relate to Spokane's goals and desired future is essential. Only through increased understanding and awareness can they be intelligently planned for and the variety of issues related to them (such as design, maintenance, and placement) addressed.

TR 4.20 Design and Maintenance of ROW Streetscape Elements

Design pedestrian buffer strips, medians, traffic circles and other right-of-way streetscape elements so that they enhance public safety and Spokane's visual and environmental quality and can be effectively maintained.

Discussion: This policy is first directed towards ensuring that ROW elements are maintained in a way to achieve two purposes: (1) to enhance public safety and welfare and (2) to enhance Spokane's visual and environmental quality. This policy is also intended, however, to recognize and effectively utilize the key relationship between the *design* of right-of-way elements and their *maintenance*. For in addition to addressing the functional use and aesthetic appearance of ROW streetscape elements, design can also influence the type and level of maintenance that is required to maintain them.

The design of elements can and should vary according to the surrounding area (see policies TR 7.4, "Pedestrian Buffer Strips" and TR 5.3, "Neighborhood Traffic Issues"). One factor that may vary according to area is maintenance options. Some areas may be willing to support fairly maintenance-intensive design options, such as turf grass, annuals, and non-native ornamental shrubs. Other areas may favor more low-maintenance options, such as native and drought-tolerant groundcovers, perennials, or hardscape landscape treatments. Hardscape treatments, however, should be used with caution, both in their location and design. For example, policy TR 7.4, "Pedestrian Buffer Strips," states, "complete coverage of the pedestrian buffer strip with an impervious surface and no trees or ground over is discouraged." In addition, policy TR 7.3, "Street Trees," specifies that street trees should be planted "wherever possible to enhance the transportation environment." Thus, street trees should be a part of the streetscape, wherever possible.

Proper design that incorporates maintenance along with other issues identified in the plan can do much to address maintenance concerns regarding ROW streetscape elements. The City of Spokane could assist in recommending designs appropriate to the maintenance capabilities of the neighborhood or individual project.

TR 4.21 Maintenance Responsibility for ROW Streetscape Elements

The maintenance of pedestrian buffer strips, medians, traffic circles and other right of way streetscape elements is the responsibility of the adjacent property owner and/or neighborhood except for those elements specifically assumed by the City of Spokane.

Discussion: The City of Spokane assumes responsibility for only those ROW streetscape elements listed on the City of Spokane's maintenance responsibility list identified in the City of Spokane's Street Tree Ordinance. All other ROW streetscape elements are the responsibility of the adjacent property owner and/or neighborhood. The elements the city assumes responsibility for can change through time, as additional resources are identified and/or community priorities change.

Traditionally, the City of Spokane's Parks and Recreation Department has only maintained certain ROW streetscape elements along a very limited number of streets. Such streets have traditionally been limited to those of exceptional scenic or community interest, such as Mission Avenue, Manito Boulevard, Rockwood Boulevard, and High Drive. As the Comprehensive Plan is being adopted (spring of 2001) a multi-departmental team is working to identify maintenance issues and options.

Policy TR 4.20, "Design and Maintenance of ROW Streetscape Elements," addresses the key link between the design and maintenance of ROW streetscape elements, including how the design of elements should vary according to the surrounding area. This concept can greatly influence maintenance responsibility issues, particularly for those elements within the curbline of the right-of-way, such as traffic islands and medians. As two examples: neighborhoods that desire higher intensive landscaping of such features must be willing to assume the higher degree of maintenance they require. Also, the design of such elements will vary greatly depending on whether they are on arterials or local access streets, due to access and safety issues.

The Parks and Recreation Department has direct maintenance responsibilities for developed and undeveloped properties that are under direct control of the Spokane Park Board. Ownership of public lands for Park purposes is defined by the City Charter, the portion that describes the Spokane Park Board's duties and responsibilities. Simply put, for the Parks and Recreation Department to assume responsibility for additional ROW streetscape elements, the Spokane Park Board would have to formally decide on acceptance of ROW property as Park Board controlled land and have approval of design, as it would relate to long-term maintenance. Maintenance obligations would include any horticultural development, support of facilities that support the established plant material and future revision/replacement of the landscape development.

Another potential implementation strategy to address maintenance is for the City of Spokane to reinstate the leaf pick-up program for all leaves. Currently, the program only covers those leaves on the street.

TR 4.22 Awareness of Maintenance Responsibility for ROW Streetscape Elements

Increase the understanding and awareness of whose responsibility it is to maintain pedestrian buffer strips, medians, traffic circles and other streetscape right of way elements to improve the maintenance of these elements.

Discussion: Maintenance of ROW streetscape elements is a key concern. Poorly maintained ROW streetscape elements degrade Spokane's quality of life. One important aspect to address of this challenging issue of ensuring that ROW elements are appropriately maintained is to ensure that it is clear whose responsibility it is to maintain the various elements. Ignorance in this area leads to nonexistent or inappropriate maintenance.

Potential implementation strategies to increase understanding and awareness of maintenance responsibility include the use of Channel 5 television programs, utility bill inserts, and announcements by the Mayor or City Councilpersons. Such education strategies could also include the awareness needs behind policy TR 4.19, "Awareness of ROW Streetscape Elements."

TR 4.23 Transportation LOS

Set and maintain transportation level of service standards that support desired focused growth patterns and choices of transportation modes.

Discussion: The City of Spokane's transportation level of service standards differ between (1) areas targeted for growth and where transportation mode choices are available and (2) areas not targeted for growth and that have fewer transportation mode choices. These level of service standards apply to all modes—vehicle, transit, and pedestrian.

In order to encourage development where it is desired, reduced level of service for vehicles is permitted in center and corridor areas where growth is being encouraged and where adequate choice of non-vehicle transportation modes (such as transit, pedestrian) exist. Reducing level of service in these areas has several benefits. First, lowering the vehicle level of service in these areas reduces the cost of the infrastructure required to serve these areas and allows higher density development without costly mitigation measures. Another benefit is that it will lower vehicle speeds, which is compatible with the concept of these focused growth areas. In addition, higher availability of non-vehicle modes of transportation in these areas is expected to balance overall transportation needs.

It should be noted that level of service standards for pedestrians are expressed in the varying street design standards in the four area classifications (see section 4.6, "Street Standards") and with the greater pedestrian amenities expected in the focused growth areas.

To further help focus growth where it is desired, higher vehicle level of service standards are required in areas where intense development is not desired, such as on the edge of the urban area. Raising the vehicle level of service in these areas increases the infrastructure costs in theses areas and requires mitigation measures when intensity of development exceeds provided capacity. Furthermore, these higher vehicle level of service environments are generally more typical of low-intensity, suburban development on the edge of the urban area.

The level of service standards for the arterial street network are based on the Highway Capacity Manual capacity techniques.

Further information about the City of Spokane's transportation LOS and its concurrency management program can be found in the Draft Comprehensive Plan/EIS, Volume 2. Section 18.4, "Transportation LOS—Executive Summary," of the draft provides a summary of the City of Spokane's preliminary program for the LOS and concurrency management. Section 18.1, "Major Transportation Planning Issues" includes a more general discussion of LOS issues.

TR 4.24 Transportation LOS Coordination and Consistency

Coordinate the setting and maintaining of transportation level of service standards with other agencies and private providers of transportation so that they are consistent.

Discussion: The transportation system provides the structure for Spokane to interact with the rest of the world. A number of public agencies and private companies provide transportation services in, to, and through Spokane. The standards and goals established by these groups need to be considered in establishing transportation level of service standards.

The Spokane Regional Transportation Council is tasked in the adopted countywide planning policies with establishing level of service standards for the regional street network. SRTC establishes travel time standards in the principal travel corridors.

The Washington State Transportation Commission sets the level of service standards for highways of statewide significance. The Commission coordinates with the Spokane Regional Transportation Council to establish level of service standards for state routes not on the highways of statewide significance system. Transportation Facilities and Services of Statewide Significance (TFSSS), as designated by the Washington State Transportation Commission, are listed in section 4.5, "Existing and Proposed Transportation Systems."

Other agencies and private transportation providers of statewide significance establish level of service standards for their respective jurisdiction. The City of Spokane coordinates with these agencies where appropriate.

TR 4.25 Pedestrian and Bicyclist Access to Parks

Develop safe pedestrian access and bike ways/routes to city parks from surrounding neighborhoods.

Discussion: The city shall analyze the existing safety of pedestrian and bicycle access within a quarter mile walking distance of each park. Based on that analysis city departments shall implement projects that improve the pedestrian circulation safety.

TR 5 NEIGHBORHOOD PROTECTION

Goal: Protect neighborhoods from the impacts of the transportation system, including the impacts of increased and faster moving traffic.

Policies

TR 5.1 Neighborhoods for Pedestrians

Orient, design, and maintain neighborhoods for pedestrians.

Discussion: The quality of life of neighborhoods is greatly affected by the city's transportation system. In the past, the focus of transportation has been on moving a greater volume of automobile traffic at a faster rate. The results have not always been good for city neighborhoods or the people who live in them. Establishing pedestrians as the focus for neighborhoods is a clear statement of the City of Spokane's transportation priorities and its commitment to healthy neighborhoods.

TR 5.2 Neighborhood Transportation Options

Promote a variety of transportation options within neighborhoods.

Discussion: Providing for walking, bicycling, and transit use as viable transportation options gives residents more transportation choices and reduces the amount of traffic in neighborhoods. Transportation choices that are environmentally, culturally, and historically connected to neighborhoods produce healthy and cohesive neighborhoods.



One way to accomplish this is to provide paths for pedestrians and bicyclists in neighborhoods. Streets being considered for vacation could instead be made into paths to connect streets. These paths could be enhanced with trees and other features to encourage walking and bicycling and to strengthen a sense of place.

TR 5.3 Neighborhood Traffic Issues

Work with neighborhoods to identify, assess, and respond to the unique traffic issues and needs in each neighborhood.

Discussion: Working with neighborhoods provides the opportunity to apply the broad, citywide direction of the transportation element to the neighborhood level and to do so in a way that is responsive to the needs and character of individual neighborhoods while also following the citywide interests reflected in the element. A challenge in working with neighborhoods on traffic issues is the need to recognize that individual neighborhoods form a part of the larger city and have a relationship to it. The entire city's transportation needs must be considered as well as the neighborhood's. It is also important to assess the entire neighborhood and not react to just a small group of vocal people. Areas of transportation planning that are particularly dependent on neighborhood involvement include design issues (such as the selection of street tree types and landscaping choices for pedestrian buffer strips) and the location and type of traffic calming measures and traffic control.

TR 5.4 Traffic Calming Measures

Use traffic calming measures in neighborhoods to discourage speeding, reduce non-neighborhood traffic, and improve neighborhood safety.

Discussion: Traffic calming measures create safer and quieter streets. They help reduce traffic speed and discourage the inappropriate use of neighborhood streets by non-neighborhood residents as shortcuts to bypass arterials. They make neighborhoods healthier and more appealing places to live. Examples of traffic calming measures include narrowed streets, curved streets, roundabouts (traffic circles), pedestrian islands, textured crosswalks, and large street trees with overhanging canopies, and speed bumps and dips.



TR 5.5 Arterials and Neighborhoods

Locate and design arterials to minimize impacts on neighborhoods.

Discussion: The impacts of arterials on neighborhoods should be minimized. Arterials that through poor design or location divide neighborhoods should be avoided. Arterials do not have to be vast stretches of asphalt that separate and isolate neighborhoods. By directing that arterials should usually not pass through neighborhoods but instead form neighborhood boundaries, this policy identifies an ideal situation for most cases. In some cases, existing arterials already pass through neighborhoods. If carefully designed and appropriate to a particular neighborhood, an arterial might provide a focus for creating a neighborhood center. New neighborhoods might be centered on an arterial with the arterial and adjacent land uses forming the heart of the neighborhood.

TR 5.6 Neighborhood Traffic Speed

Ensure that neighborhood streets have a significantly lower traffic speed than arterial streets.

Discussion: Speeding traffic and thru-traffic seriously degrade neighborhood quality of life. There should be a distinct difference between the speeds of traffic moving on neighborhood streets versus arterial streets. Arterial streets should be established as a route of choice for non-neighborhood traffic.

Without a distinct difference between the speeds of traffic on neighborhood streets versus arterial streets, little incentive to use arterials exists. Some drivers shortcut through neighborhoods to avoid delays on arterials, which can be caused by traffic lights, buses that slow down the curb lane, and zones that slow automobiles, such as school crossings. This results in increased traffic and speeding traffic through neighborhoods. This poses significant safety hazards, especially for children and pets, and detracts from neighborhood livability.

Maintaining a speed difference will come from a number of different strategies, including speed limit enforcement, street design, and education.

TR 5.7 Neighborhood Parking

Preserve neighborhood on-street parking for neighborhood residents.

Discussion: Neighborhood residents and their guests need places to park. On-street parking also acts as an effective traffic calming measure, while re-stripping of on-street parking may help to encourage and enable safer bicycling. On-street parking is not intended, however, to be for long-term storage of vehicles; street sweeping and snow plowing require vehicles to be moved.

Methods to control on-street parking include establishing neighborhood-parking districts near large traffic generators, such as shopping centers, universities, and hospitals, where parking permits are needed. Furthermore, parking lanes can be marked with striping on wide streets so that drivers don't attempt to create another driving lane. Since this policy is directed towards neighborhood parking, it is intended to apply primarily to local access streets and residential collector arterials. Other types of arterials may have the competing need of potentially re-moving parking to facilitate traffic flow (see policy TR 4.1, "Street Design and Traffic Flow"). It should be noted that while the Comprehensive Plan identifies bicycle facilities, many remain non-designated and on-street parking that is slated for removal to accommodate the bicycle facilities continues to exist. As a part of development of bicycle facilities, it needs to be acknowledged that on-street parking may need to be removed to accommodate bicycle facilities.

TR 6 ENVIRONMENTAL PROTECTION

Goal: Minimize the impacts of the transportation system on the environment, including the region's air quality and environmental features, such as nature corridors.

Policies

TR 6.1 Pollution

Design, build, and operate transportation improvements to minimize air, water, and noise pollution and the disruption of natural surface water drainage and natural areas.

Discussion: To reach the City of Spokane's Transportation Vision and achieve the transportation goals, protection of the environment is essential. Protection should address the specific impacts transportation has on air and water quality and noise pollution, as well as transportation's more general impacts on Spokane's quality of life and sense of place.

Vegetation, especially street trees, has an important role to play in minimizing the negative environmental impacts of transportation. For example, large street trees that provide an overhanging canopy improve air quality, calm traffic, and act as buffers between people and automobiles. Motor oil disposal, however, remains as one transportation-related threat to the aquifer, making the aquifer the focus of special environmental concern.

TR 6.2 Land Respect

Plan and construct transportation improvements with care, considering natural land forms, geography, and nature corridors.

Discussion: Features such as the type and abundance of trees, rock formations, and the overall land form help define who we are as a community. The City of Spokane's policy is to consider such important environmental features in its transportation planning and development.

TR 6.3 Transportation Alternatives and the Environment

Promote the use of alternatives to driving alone, such as walking, bicycling, use of transit, and carpooling to reduce transportation impacts on the environment.

TR 6.4 Street Cleaning

Clean streets to protect air quality and make for a cleaner, safer Spokane.

TR 6.5 Traffic Congestion

Design streets and time traffic signals to reduce traffic congestion and vehicle idling time.

Discussion: Traffic signals can be used to benefit the environment by reducing congestion. This policy needs to be balanced, however, with other goals and policies pertaining to the dangers of speeding traffic and protection of neighborhoods.

TR 6.6 Vehicle-Related Air Pollution

Develop transportation control measures to reduce vehicle-related air pollution.

Discussion: Transportation control measures are measures contained in the State Implementation Plan (SIP) that are designed to reduce vehicle-related air pollution. Any agency, however, may implement other transportation control measures that are not included in the SIP.

The City of Spokane should work with the SCAPCA, SRTC, the State Department of Transportation, STA, and other jurisdictions and agencies to develop appropriate transportation control measures. Current measures include vehicle emission testing programs and use of oxygenated fuels. Potential new transportation control measures include:

- Promoting the purchase of fuel-efficient vehicles, alternative fuel vehicles, and new technology vehicles.
- Offering incentives for reducing miles traveled and using vehicles with high fuel efficiency.


TR 6.7 Street Paving

Place a high priority on public spending for paving dirt and gravel streets to reduce air pollution.

TR 6.8 City Hall Goes Green

Conduct City of Spokane business in a way that reduces the environmental impacts resulting from its transportation-related decisions.

Discussion: The City of Spokane should provide leadership and demonstrate to the community the environmental responsibility it expects from others. It should do this with the decisions it makes as to how it conducts its business. For true success and viability, a community's practices must be sustainable.



The City of Spokane should continue to provide employees with shower facilities and lockers, reduced-cost bus passes, and safe bicycle storage and should also consider additional strategies, such as:

- Providing employee parking only for carpools or vanpools.
- Replacing fleet vehicles with vehicles that meet zero emission standards.
- Using quieter, perhaps smaller garbage trucks.
- Using alternatives to automobiles to deliver city services.

- Pursuing alternative fuel options for vehicles.
- Planting street trees to mitigate exhaust of fossil fuel for transportation uses.

TR 7 SENSE OF PLACE

Goal: Foster a sense of community and identity through the availability of transportation choices and transportation design features, recognizing that both profoundly affect the way people interact and experience the city.

Policies

TR 7.1 Character and Pride

Create transportation improvements that promote Spokane's character, enhance the character of its neighborhoods, and foster community pride.

Discussion: Protecting Spokane from transportation impacts that infringe on the community's character or sense of place is important. Transportation elements to consider include street design, sidewalk design and materials, streetlights, large street trees, bus stops, transit stops and buildings, public squares, and traffic calming devices.

City of Spokane departments devoted to the arts, youth, parks, planning, and transportation can play a key role in promoting a sense of place through creating transportation improvements that are sensitive to local character. Communication and cooperation between city departments and neighborhoods is essential. Neighborhood councils and steering committees are key participants. One specific option for carrying out this policy is to create a process through which neighborhoods, including those downtown, participate in the process to identify and/or apply design standards and participate in the design review process.

TR 7.2 Street Life



Promote a healthy street life in commercial areas, especially downtown, through transportation facilities that are designed with care to enhance both their use and the surrounding street environment.

Discussion: A healthy street life is essential to creating healthy cities. A vital, active street life makes areas more appealing places to be, improves a sense of safety, and increases the public interaction essential to healthy community life.

Design features can either promote or hinder street life. For example, sidewalks that feature pedestrian buffer strips and are free from

barriers promote walking by creating a safe pedestrian environment. Transit stops or centers that include shelter, seating, and schedule information create a more appealing environment than those that don't. Other design features such as landscaping, public art, and fountains can help establish spaces as public gathering places that attract people as well as provide relief from harsher built environments. Design details matter. For example, sidewalks that adjoin buildings with plenty of windows and entrances are more people-friendly than sidewalks that run along buildings with blank walls.

TR 7.3 Street Trees

Plant street trees wherever possible to enhance the transportation environment.

Discussion: A healthy "urban forest" is one of the greatest assets a city can have. It is also one of the few infrastructure elements that appreciate in value with age. For transportation purposes, street trees have many benefits; they provide a traffic calming effect, help orient motorists,

provide shade and habitat, reduce glare, noise, erosion, and wind, and absorb carbon monoxide. Large trees with overhanging canopies of branches are especially desirable. Streets with a cathedral of trees overhead are an important aesthetic element that fosters community pride and identity.

One concern in planning for street trees is to ensure that public safety is protected by preventing sidewalks and curbs from being damaged by tree roots. This problem can be addressed through the design of the pedestrian buffer strip and the selection of the appropriate tree type for the planting site. In addition, planting techniques such as root barriers, "structural soil," and irrigation practices are helpful mechanisms in preventing tree roots from damaging sidewalks and curbs.

Poorly selected or poorly maintained trees can present other problems, including interfering with overhead utility lines, underground utilities, neighboring properties, and other plants and minimizing sight distances. Due to these potential problems, it is important that the appropriate type of tree be selected for each location and that trees be properly maintained. This is particularly true since trees are living organisms that grow larger each year, increasing in height, canopy width, and size of root system. It is important to consider what the size and shape of trees will be when they are mature. The Parks and Recreation Department's urban forestry program maintains a list of appropriate trees for planting in different environments. A permit is required to plant a tree in the

The potential problems caused by street trees should not be used to override their fundamental importance and overall value. It is imperative to remember that a city without trees isn't fit for a dog.

TR 7.4 Pedestrian Buffer Strips

right-of-way.

Develop pedestrian buffer strips in a way that is appropriate to the surrounding area and desired outcomes.

Discussion: Treatments of pedestrian buffer strips, also known as planting strips, vary greatly, from completely covered with hard surfaces to completely landscaped with soft surfaces and street trees. "Hard surfaces" include concrete, bricks, and other pavers; "soft surfaces" include sod, drought tolerant grass, and ground covers. Street trees can vary from small ornamental trees to large trees that provide overhanging canopies for streets.

How the pedestrian buffer strip is treated should relate to the surrounding environment and desired outcomes for that area. For example, grass should continue to be used in historic areas where grass is the traditional treatment.



35

Where traffic calming is desired, large street trees are preferred. In commercial areas, street trees with a hardscape treatment or tree grates may be appropriate. Sand-set pavers, cobbles, "grassblocks," and similar pervious materials are encouraged wherever hardscape is incorporated. Complete coverage of the pedestrian buffer strip with an impervious surface and no trees or ground cover is discouraged.

Pedestrian buffer strips are crucial to creating safe, useable sidewalks (see policy TR 2.7, "Safe Sidewalks"). They should be designed with care to enhance the pedestrian environment, relate to the surrounding environment, and achieve desired outcomes. For example, in planning for pedestrian buffer strip width, one factor that should be considered is whether or not on-street parking is provided. Areas without on-street parking and the associated buffering it provides should feature a wider pedestrian buffer strip than areas with on-street parking. The ultimate driver in designing pedestrian buffer strips for particular locations is to ensure that the pedestrian

buffer strip provides for safe pedestrian circulation while also being appropriate to the surrounding area.

TR 7.5 Building Setbacks

Reduce building setbacks from the street and distances between buildings in neighborhood commercial areas to improve pedestrian access and develop an urban form.

Discussion: Reducing building setbacks and distances between buildings reduces the distance pedestrians must walk to enter buildings. Buildings that are a considerable distance from the street or from each other are not inviting to pedestrians. Such settings can be intimidating to pedestrians, especially if they must cross large parking lots. Establishing maximum setbacks can help create a more pedestrian-friendly environment. Reducing the width of buildings or storefronts has the same effect. Finally, reducing setbacks and distances between buildings creates an urban form, as opposed to a suburban or rural form.

TR 7.6 Sidewalk Use

Allow businesses to utilize available sidewalks as long as pedestrian travel is not unreasonably impacted and the sidewalk's use and design is in character with the neighborhood.

Discussion: The use of sidewalks for sidewalk cafes or outdoor seating for coffee shops can add to the appeal and vitality of street life. Similarly, stores that bring their wares to the sidewalk in front of their shops can also add appeal. When using sidewalks for business purposes, however, it is imperative to maintain adequate and efficient pedestrian movement. Also, occupancy of sidewalk space should be limited to non-permanent structures and seasonal use.

TR 8 REGIONAL PLANNING

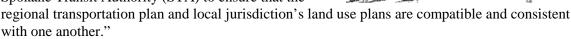
Goal: Plan for transportation on a regional basis.

Policies

TR 8.1 Plan Collaboratively

Work together to achieve a regional transportation plan that meets the goals and requirements of the GMA but also reflects the visions, values, and interests of the City of Spokane.

Discussion: The Countywide Planning Policies for Spokane County include a policy that states, "Regional transportation planning shall be conducted by the Spokane Regional Transportation Council (SRTC). The SRTC shall coordinate with local jurisdictions and the Spokane Transit Authority (STA) to ensure that the



The City of Spokane is dedicated to working with SRTC in its role of conducting and coordinating regional transportation planning, while also working to ensure that the City of Spokane's visions, values, and interests are reflected in the regional plan.

The City of Spokane, as a partner in planning for transportation regionally, recognizes that part of SRTC's role is to establish travel time-based level of service standards for the regional arterial network and determine the regional arterial network following appropriate federal and state requirements.

In addition, there are statewide transportation facilities within the city that impact the city while serving statewide needs and interests. Therefore, collaboration between the City of Spokane and

the appropriate state agency is imperative to ensure that both the City of Spokane and Washington State's interests are met. At the current time, two major collaborative study efforts, US 195 and the North Spokane Corridor, are underway.

TR 8.2 Efficient Regional Transportation

Coordinate with SRTC to ensure efficient, multimode transportation of people and goods between communities regionally.

TR 8.3 Countywide Planning Policies

Use the adopted Countywide Planning Policies (Capps) as additional guidance for transportation planning.

TR 8.4 Airfields

Protect the operations of Fairchild Air Force Base, Spokane International Airport and Felts Field with compatible land use regulations and ensure planning is coordinated and consistent with the airfields' respective Master Plans.

TR 8.5 Sharing Information

Share information between all transportation entities on a regular basis; planning information shall be shared during all phases of projects.

Discussion: Many transportation entities affect transportation in the area, such as SRTC, the Washington State Department of Transportation (WSDOT), STA, SCAPCA, and transportation and planning departments of local jurisdictions. Early and continuous communication between these entities is key for effective community planning.

TR 9 EQUITABLE FUNDING

Goal: Finance a balanced, multimode transportation system using resources efficiently and equitably.

Policies

TR 9.1 Cost Information for Citizens

Promote alternatives to private automobile use by informing citizens of the total economic costs and publicly financed subsidies to motor vehicle use.

TR 9.2 Environmental Impact Information

Provide information on the environmental impacts of motor vehicle use.

TR 9.3 Dedicated Funds for Retrofitting

The City of Spokane shall dedicate some amount of its annual transportation capital budget to retrofitting the street system to meet the city's pedestrian design standards.

Discussion: As noted in the "Street Standards" (section 4.6, see subsection titled "General Considerations"), the City of Spokane's street standards apply to *newly constructed* public and private streets. The standards are also applied in certain situations as land development occurs (such as where level of service is impacted or where development abuts an existing arterial). The standards, however, are not intended to apply to the resurfacing, restoration, or rehabilitation of existing arterials. Without this policy, little would be done to retrofit the City of Spokane's existing street system to meet the new pedestrian design standards and thus achieve the intent of the transportation element. (The Transportation Capital Facilities Program does include a program to construct sidewalks along arterials where they are missing, but no other such retrofitting program was planned as part of the comprehensive planning process.) This policy is a

practical, direct way to implement the City of Spokane's pedestrian standards and create Spokane's desired transportation future. The fundamental pedestrian standard to be implemented is the policy to provide for safe pedestrian circulation, primarily in the form of sidewalks with a pedestrian buffer strip (TR 2.7, "Safe Sidewalks").

This policy creates a project type of its own in the Transportation Capital Facilities Program (section 4.7), called "Pedestrian Facilities Retrofitting Program." To identify the funds to allocate to this program and thus implement this policy, each year City of Spokane staff will develop a proposal for an amount of the transportation capital budget to devote to fulfilling this policy. The city will develop a program to identify where and how to apply these funds (a task for, at least in part, the Pedestrian/Bicycle Coordination staff, policy TR 2.3).

TR 10 THE FUTURE

Goal: Prepare for the future and changing transportation needs resulting from changing populations, technology, and trends.

Policies

TR 10.1 Planning Integration

Integrate planning for transportation needs and facilities into project design, including for Pods, individual projects, and neighborhoods.

TR 10.2 Innovation to Meet Spirit

Review proposals for development projects in a way that allows innovative design and for solutions that meet the spirit and intent of the law, if not the letter of the law.

Discussion: Spokane has a wide variety of environments and conditions. Specific development proposals have their own limitations as well as opportunities for development. The variety of environments within the city and variety of development proposals makes it difficult if not impossible to have a detailed list of very specific rules, such as policies or design standards that must be followed in all cases. Though there are general rules that work in most cases, some room for discretion in applying them and allowing for deviations from them is needed.

This opportunity for discretion or deviation is needed for two reasons: first, to allow for opportunities for creative solutions to meet the goal or intent behind the rule, and second, to allow for exceptions to the rules where an exception is clearly necessary, such as where topographic features make them impossible to follow.

If a rule is not to be followed, however, the proponent needs to make it clear why it should not be followed as well as how the alternative being proposed in its place meets the intent of the rule. It is also important to recognize that while this provides for an opportunity to deviate from rules, such situations should indeed be exceptions to the rule and not the rule. In other words, it is expected that rules will be followed, except in necessary situations, as noted above.

Further information about how street standards will be implemented can be found in section 4.6, "Street Standards," under "Implementing the Standards."

TR 10.3 Education

Provide education on the transportation needs of the entire community, the benefits of transportation alternatives, and the rights and responsibilities of sharing the road.

Discussion: Education is the foundation of understanding, respect, and acceptance. A better understanding of the true costs of driving, respect for other users of our streets, and acceptance of

choices different than our own will make our streets safer and more enjoyable. Since people currently are so auto-dependent, knowledge of the impacts of driving is essential. This knowledge must also be balanced with a sense of responsibility connected with use of an automobile.

Dependence on the automobile has social, financial, and environmental impacts. These impacts have been well documented but are not generally known, acknowledged, or included in any education curriculum. This gap in the school curriculum and the general media should be addressed by educational programs.