

### **TABLE OF CONTENTS**

INTRODUCTION	iii
Resolutions	vii
Acronyms	X
FINANCIAL INFORMATION	
Funding Sources	1
Financial Summary	4
BRIDGE REHABILITATION PROGRAM	5
CAPITAL IMPROVEMENT PROGRAM	11
PEDESTRIAN & BIKEWAYS PROGRAM	91
NEIGHBORHOOD PROGRAM	121
IMPACT FEE PROGRAM	129
APPENDIX A: STREET OPERATIONS AND MAINTENANCE	141
PROJECT INDEX	

#### **City of Spokane Mayor and City Council Members**

Nadine Woodward - Mayor
Breean Beggs - Council President At Large
Kate Burke - Council Member District 1
Michael Cathcart - Council Member District 1
Betsy Wilkerson - Council Member District 2
Lori Kinnear - Council Member District 2
Candace Mumm - Council Member District 3
Karen Stratton - Council Member District 3

#### **City of Spokane Plan Commission Members**

Todd Beyreuther - President
Greg Francis - Vice President
John Dietzman - Member
Carole Shook - Member
Sylvia St. Clair - Member
Michael Baker - Member
Diana Painter - Member
Candace Mumm - City Council Liaison

#### **Integrated Capital Management**

Katherine E. Miller, P.E. – Director Marcia Davis, P.E. – Principal Engineer Kevin Picanco, P.E. – Senior Engineer

Date Printed: 4-24-2020

#### **INTRODUCTION**

The City of Spokane Comprehensive Plan. The City's first planning activities in the early 1900s were centered on parks and transportation. From these beginnings, planning in Spokane has continued to grow in significance and usefulness. In 1968, the City adopted its first land use plan as one element of the Comprehensive Plan. The 1968 Land Use Plan was updated in 1983. Over the years, topics in the Comprehensive Plan have expanded to include parks and open spaces, bikeways, water and wastewater facilities, shorelines, and individual neighborhoods.

In 1990, the State of Washington enacted the Growth Management Act (GMA) that established rules for communities (such as the City of Spokane) to accomplish community planning. The City conducted a thorough planning effort to create the 2000 Comprehensive Plan, (adopted in 2001) which complies with the GMA rules and consists of goals, policies, maps, illustrations, and implementation strategies that guide how the City should grow physically, socially, and economically. The 2000 Comprehensive Plan consists of over 30 official documents that encompass all aspects of city activities. A major update, completed and adopted in 2017, included a full revision of the transportation chapter.

Importantly, the GMA includes two provisions to ensure that the City follows Comprehensive Plan directives:

- The City must regulate land use and development consistent with the plan; the zoning code, subdivision code, environmental ordinances, and the building code must follow the plan's intent.
- The City must make capital budget decisions and capital project investments in conformance with the plan.

These two GMA rules give the new Comprehensive Plan a much-higher level of importance in managing and guiding the city's growth and development than previous editions of the plan.

Capital facilities planning. As defined in the Comprehensive Plan, Capital facilities and utilities are services and facilities that support the physical development and growth of the city. Section 1.1 of the Comprehensive Plan states that the "...city must make capital budget decisions and capital project investments in conformance with the plan." Further, it states, "In addition to ongoing needs for repair and maintenance, these lists of capital facilities include the immediate improvements necessary to support growth, in conformance with the Comprehensive Plan." The Comprehensive Plan, then, strives to contain and manage sprawl, and it encourages investment in infrastructure in support of managed growth areas including focusing high-intensity growth in specified Centers and Corridors and infill development in other areas of the City.

Section 5.3 of the Comprehensive Plan lists certain themes – "Visions and Values" – that Spokane citizen volunteers identified as being important in relation to Spokane's current and future growth. The capital facilities and utilities (CFU) "Vision" states:

• Public facilities and utilities will be provided concurrently with a growing population to meet the safety, utility, transportation, educational, and cultural needs of residents.

The "Values" related to sewer, water and transportation include:

- Ensuring good parks, schools, libraries, and streets in the neighborhoods.
- Providing services and facilities as growth occurs.

<u>Goals and policies.</u> Section 5.4 of the Comprehensive Plan addresses certain goals and policies for indicating desired directions, accomplishments, or aims in relation to the growth and development of Spokane. An important, but subtle, provision is included in CFU 1.2, <u>Operational Efficiency</u>. This powerful provision requires "...the development of capital improvement projects that either improve the city's operational efficiency or reduce costs by increasing the capacity, use, and/or life expectancy of existing facilities."

The concept of increasing the use of existing facilities implies – requires – a more dense development pattern, and not the physical extension of services to more consumers. Simply stated, maximizing the utilization of existing facilities reduces future capital costs by eliminating or delaying the need to expand the system in response to internal perimeter growth or external sprawl, and lowers the unit cost of service delivery by distributing capital and certain operational costs over a larger customer base.

Full realization of the CFU 1.2 goal, however, is akin to considering the "chicken or the egg" paradox. Obviously, the cost "savings" cannot be realized unless a more dense development pattern occurs. However, the mere existence of the infrastructure cannot of itself assure denser development without additional incentives: (1) proper or encouraging zoning/land use designation, (2) the shaping of corporate perception, (3) other stimuli. For this reason, the sewer and water utilities have included a provision in their budgets to eliminate the general facilities charge (GFC) for all areas within the state-designated Community Empowerment Zone. This provides a financial stimulus for developing/redeveloping within currently underutilized areas within the city.

In order to fully comply with the Comprehensive Plan, capital sewer, water, and street facilities planning must acknowledge and address at least four simultaneous goals:

- 1. Adequate infrastructure for infill development must be provided.
- 2. Facilities must be constructed within the Urban Growth Area (UGA), and also not to the detriment or in lieu of other development that is supportive of and necessary for designated Centers and Corridors.
- 3. Existing facilities and infrastructure must be maintained and upgraded as needed.
- 4. Facilities must be consistent with strategic system planning (50 to 100 years).

Occasionally for certain projects, the goals appear to be inconsistent or conflicting, particularly goals #2 and #4 – those dealing with the UGA and strategic planning. For example, assume a water tank project is proposed to be constructed in the next 6 years in a location not only outside the city limits, but also outside the Comprehensive Plan's UGA. On the surface, the proposal to construct this water tank, together with its requisite transmission main system connection, appears to promote development outside the UGA, which would be a clear contravention of the Comprehensive Plan. This project though is necessary to provide hydraulic consistency (relatively uniform water pressure) throughout the designated hydraulic zone, and the selected tank site meets the necessary engineering criteria under Section 5.13 of the Comprehensive Plan.

Consistency of the water tank project is assured by the policies of CFU 3.6, which direct the City to apply strict limitations for allowing service connections outside the UGA. Specifically, "Any mains that are subsequently extended outside the city's UGA for the overall operational benefit of the City of Spokane's utility system shall be for transmission purposes only, with no connections allowed within that portion of the city's utility service area that is outside the UGA."

<u>The Six-year Comprehensive Sewer, Water and Street Programs</u>. The City of Spokane prepares and publishes a Six-Year Capital Improvement Program (CIPs) annually for all of its capital investments,

including sections for street, water and sewer projects as part of its annual budget process. Additionally, the City adopts its 6-year Street Program separately in July of each year to meet state deadlines. These capital plans provide a blueprint for improving the City's sewer, water and transportation infrastructure in a rational, coordinated, cost-effective manner. These plans are prepared in support of the City's overall planning efforts:

- The City Sewer and Water (Utility) departments plan over a 20-year financial period, and 6-year capital plans for the utility services are designed to be consistent with each department's twenty-year financial plan.
- The City Comprehensive Plan uses a mandated 20-year planning period for growth, development and expansion, and the Six-Year Comprehensive Sewer, Water and Street Plans are reviewed annually for compliance with the City's overall Comprehensive Plan.
- In addition to the City Comprehensive Plan's 20-year planning horizon, each utility designates a strategic planning period of 50-100 years for major infrastructure elements, and the capital planning supports this strategic planning. In fact, some of the city's existing utility infrastructure is more than 100 years old. As materials improve, even longer useful life spans may be expected.

<u>The purpose of the Six-year Capital Plans</u>. The Six-Year Capital Plans for the utilities are used for five distinct purposes:

- 1. The City Utilities are "enterprise" activities that are managed similarly to many successful businesses. A utility builds, operates and maintains infrastructure (pipes, buildings, pumps, etc.) to provide a service to customers, and the fees charged to customers fund the utility activities, so that no City taxes are used to pay for utility operations. In order to operate a utility efficiently, the infrastructure must be constructed and maintained in an orderly, rational manner, and the Six-Year CIPs provide the planning structure that supports efficient system improvements.
- 2. The 20-year utility financial planning periods and the six-year capital plans are directly related and attempt to promote a predictable and even cash flow for the Utilities. By matching improvement projects with cash flow and revenues, peak capital spending can be minimized; projects can be spread out to minimize costly short-term borrowing; and large fee increases can be avoided.
- 3. Grants and low interest loans are available from federal and state agencies for utility infrastructure improvements. These agencies require that projects proposed for funding are part of an approved capital improvement program..
- 4. All infrastructure capital plans are closely coordinated with each other. This coordination allows efficient installation of utility improvements in conjunction with street projects and prevents costly multiple construction projects in the same area. In addition, the plans are shared with Spokane County and state agencies to ensure that other public projects are consistent with City projects.
- 5. The capital plans are used by the public. These programs contain information that supports redevelopment, private construction projects, and other City economic activities.

<u>New projects</u>. New projects are added annually to the Six-Year Sewer, Water and Street Programs, and completed (or cancelled) projects are removed from the programs. Proposed new projects must be "needs-driven" to be considered for inclusion in the programs. For street projects, considerations include the following goals from chapter 4 of the Comprehensive Plan:

• **Promote a Sense of Place** - Promote a sense of community and identity through the provision of context-sensitive transportation choices and transportation design features, recognizing that both profoundly affect the way people interact and experience the city.

- **Provide Transportation Choices** Meet mobility needs by providing facilities for transportation options including walking, bicycling, public transportation, private vehicles, and other choices
- Accommodate Access to Daily Needs and Priority Destinations Promote land use patterns that include transportation facilities and other urban features that advance Spokane's quality of life.
- **Promote Economic Opportunity** Implement projects that support and facilitate economic vitality and opportunity in support of the City's land use plan objectives
- Respect Natural & Community Assets Protect natural, community, and neighborhood assets to create and connect places where people live their daily lives in a safe and healthy environment
- Enhance Public Health & Safety Promote healthy communities by providing and maintaining a safe transportation system with viable active mode options that provides for the needs of all travelers particularly the most vulnerable users.

A citizen oversight committee was formed in 2015 to drive the selection of new street projects based on a 20-year Street Levy, which was approved by City voters in November 2014. A Transportation Subcommittee of the City's Plan Commission (PCTS) was created and worked through a process of project selection in which the above criteria, as well as existing physical conditions of arterial streets, were weighed against land-use designations that suggest economic potential and against opportunities for cost savings through integrating with utility needs and potential grants. A resulting project scoring matrix became a "first-cut" tool for prioritization of capital street projects. Through this tool, street projects are selected from the highest priority rankings.

The matrix was never expected to be a perfect tool for determining the priorities. Because of this, an additional method for justifying moving a low-scoring project into the program was developed. Such projects would be determined to be "Roadways of Significance". The method is used in rare circumstances to elevate the prioritization of an arterial roadway based on heightened economic activity or economic potential that aligns with City Council-adopted Target Investment Areas or similar designations. Roadways of Significance must still be presented and accepted through the PCTS and City Council as part of the proposed annual update to the Six-Year Comprehensive Street Program.

<u>The six-year capital program annual process</u>. Updating the City's Six-Year Capital Improvement Program is an annual activity that begins immediately after the most recent plan is adopted. A summary of the processes is provided below:

<u>Streets Program.</u> The six-year capital street program is required by State law to be completed by June 30 of each year:

July-December: Capital Programs solicits input from various City and agency sources.

January - February: A rough draft of the Program is prepared and then reviewed with City staff.

February-April: A working draft is prepared; the environmental process is started (SEPA checklist); and the draft is coordinated with the proposed utility budget.

**April-May**: The working draft is presented to the Public Infrastructure, Environment & Sustainability (PIES) Committee. The draft is then presented to the Plan Commission where the new program elements are critically reviewed for consistency with the city's overall Comprehensive Plan. Lastly, the final draft is then prepared and presented at a Plan Commission public hearing.

**June**: The pre-publication draft along with the Plan Commission's recommendation is presented to the City Council for acceptance.

# Page Reserved for Council Resolution

Pages Reserved for Plan Commission Findings of Fact, Conclusions and Recommendations

#### **ACRONYMS**

**ALEA** Aquatic Lands Enhancement Account

**BOND** 2004 Street Bond

BNSF Burlington Northern Sante Fe Railroad
CDBG Community Development Block Grant

CIP Capital Improvement Program

**CMAQ** Congestion Mitigation and Air Quality Improvement Program

DSP Downtown Spokane Partnership
Fed Disc Federal Appropriation funds

**FMSIB** Freight Mobility Strategic Investment Board

FTA Federal Transportation Administration

HIP Highway Infrastructure Program

**HPP** High Priority Projects

**HSIP** Highway Safety Improvement Programs

**Impact Fee** Funding source developed according to RCW 82.02.050

**Integrated** Integrated Utility Fund

**LEAP WA** Legislative Evaluation and Accountability Program for Washington State

**LEVY** Street and utility levy program fund

**Levy Match** Place-holder for grants anticipated to fulfill the street and utility levy program

**MVA** Motor Vehicle Administration

Other Place-holder for grants anticipated for partially funded projects

**Paths/Trails** Paths and Trails Reserve

**PDA** Public Development Authority

**Ped/Bike** Washington State Pedestrian and Bicycle Safety Program

PEIP Parking Environment Improvement Program
ProgMatch Programmatic Match (Additional STP funds)

**PWTF** Public Works Trust Fund

**RCO** Recreation and Conservation Office

**RedLight** Funds collected through red light camera program

**REET** Second 1/4% Real Estate Excise Tax

RET First 1/4% Real Estate Tax (Helps fund street maintenance work)
SAS State Arterial Street Fund (City share of the State Motor Fuel Tax)

SEC 112 Federal Discretionary Funds

**SRHD** Spokane Regional Health District

**SRTC** Spokane Regional Transportation Council

**SRTS** Safe Routes to Schools

#### **ACRONYMS (Continued)**

**SMFT** State Motor fuel Tax

STA Spokane Transit Authority (Cooperative project funds)

STP Surface Transportation Program (federal)

STBG Surface Transportation Block Grant program (federal replacement of STP)

TAP Transportation Alternatives Program (federal)TBD Transportation Benefit District (sidewalk portion)

**TBD Street** Transportation Benefit District (street maintenance portion) **TCSP** Transportation, Community, and System Preservation program

TIB Transportation Improvement Board
UDRA University District Revitalization Area

**Utility** Utility Revenue

**WQTIF** West Quadrant Tax Increment Finance

WSDOT Washington State Department of Transportation
WWRP Washington Wildlife and Recreation Program

#### **Financial Information**

#### **Funding Sources**

Several funding sources are available for financing the projects identified in this Six-Year Program. The "Funding Name" column, in the project description, lists the funding sources anticipated for each project. Potential local, State, and Federal funding sources are summarized below.

#### Local

#### **Traffic Calming and Transportation Benefit District Programs:**

Local project funds are derived from a number of sources. Two sources of funding include Redlight Camera revenue which is dedicated to traffic calming related projects, and Transportation Benefit District (TBD) revenue which is used mostly to provide pavement maintenance on residential streets. Ten to Fifteen percent of the TBD revenue is also dedicated to sidewalk infill projects, as listed in this program.

#### **Street Levy Program:**

In November of 2014 voters passed a Street Levy in replacement of the 2004 Street Bond. The Street Levy draws revenue through additional property tax within the City of Spokane. Funds from the Street Levy are used in combination with real estate excise tax and state motor fuel tax revenues to implement capital improvements to city streets. Part of the street levy also goes to street maintenance to supplement efforts to keep the existing street network in good serviceable condition.

#### **State Arterial Street Fund:**

This funding is received by the City through its share of the state motor fuel tax. Of the total received, a portion supports the maintenance of city streets. This portion of the fuel tax is called the Street Maintenance Fund. Street maintenance includes street cleaning, leaf pickup, snow plowing and street repair (potholes, cracks, patching, overlays, seals, etc.). For 2020 the projected revenue to be received from the State Arterial Street Fund is \$4,400,000 for the purpose of Street Maintenance.

#### **State**

#### **Urban Arterial Program (UAP)**

This source of funding is supported by the sale of state bonds. The purpose of this statewide program is to address congestion problems within urban areas. To provide funds for debt service on the bonds, 7.12 percent of the state collected fuel tax revenue is reserved.

The Urban Arterial Program is administered by the State Transportation Improvement Board (TIB), which distributes funds to five regions - based on population, vehicle travel, and needs. To utilize this program the City must provide minimum matching funds, which are currently set at 20 percent. Funding availability is dependent on a statewide/regional competitive application process reviewed and approved by the TIB.

#### **Sidewalk Program (SP)**

This source of funding is supported by 5% of the U.A.P. funds. The purpose of this program is to enhance and promote pedestrian mobility and safety as a viable transportation choice by providing funding for pedestrian projects that provide access and address system continuity and connectivity of pedestrian facilities. City matching funds of 20 percent are needed. Funding availability is dependent on a regional competitive application process reviewed and approved by the TIB.

#### **Federal**

On December 4<sup>th</sup>, 2015 the President signed into law the **Fixing America's Surface Transportation Act** (FAST ACT). With guaranteed funding for highways, highway safety, and public transportation totaling \$305 billion to be spent over the next 5 years. Four transportation bills preceded FAST to bring surface transportation into the 21<sup>st</sup> century—the Intermodal Surface Transportation Efficiency Act of 1991 (ISTEA); the Transportation Equity Act for the 21<sup>st</sup> Century (TEA-21); the Safe, Accountable, Flexible, Efficient Transportation Equity Act: a legacy for users (SAFETEA-LU); and Moving Ahead for Progress in the 21<sup>st</sup> Century Act (MAP-21) all—shaped this Nation's changing transportation needs.

Map-21 creates a streamlined, performance-based and multimodal program to address the many challenges facing the U.S. transportation system. These challenges include improving safety, maintaining infrastructure condition, reducing traffic congestion, improving efficiency of the system and freight movement, protecting the environment, and reducing delay in project delivery. Additional information can be found on the Internet at <a href="http://www.fhwa.dot.gov/map21/summaryinfo.cfm">http://www.fhwa.dot.gov/map21/summaryinfo.cfm</a>.

#### **Public Works Trust Fund**

The Public Works Trust Fund is a program featuring low-interest state loans to eligible local governments. It was established by the legislature in 1985 to provide a dependable, long-term source of funds for the repair and reconstruction of local public works systems. The fund is designed around a number of new concepts, which distinguish it from existing grant programs. These include an emphasis on local effort as well as project need in the loan application process, the provision of loans rather than grants, and a solid commitment to increasing local capital planning capacity.

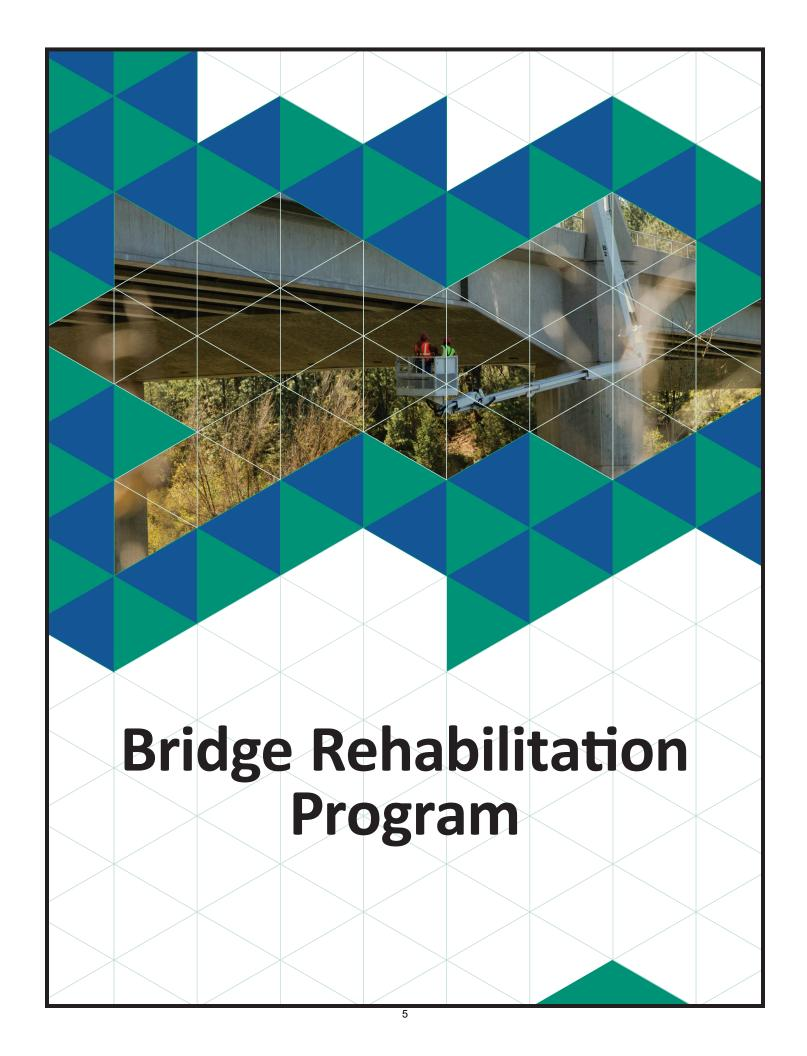
The Public Works Trust Fund will make low-interest loans for the repair, replacement, rehabilitation, reconstruction, or improvement of eligible public works systems to meet current standards and to adequately serve the needs of existing population. It is not designed to finance growth-related public works project expenditures. Eligible project categories include street and road, bridge, domestic water, storm sewer, and sanitary sewer system projects located in the public right-of-way. Approved Public Works Trust Fund-assisted projects must be completed within 24 months of the date of approval. The interest rate will be a function of the percent of local funds (State Arterial Street Funds) committed to a project for which Trust Fund financing assistance is being sought. The current relationship of loan interest rate to the level of local participation in a project is as follows:

Interest Rate	2%	1%	0.5%
Participation	5%	10%	15%

The loan term for all projects will be equal to the expected useful life of the improvements up to a maximum of 20 years. Loans for engineering studies may not exceed five years. A Public Works Trust Fund loan currently cannot exceed \$10,000,000 per biennium for jurisdictions with populations over 100,000.

The Public Works Board rates all project applications and prepares a prioritized list of qualifying projects to become part of an appropriation bill to be reviewed by the Legislature. The Legislature then has the authority to remove projects from the list, but cannot add projects. Once the Legislature has approved the appropriation measure the bill is forwarded to the Governor for signature.

# Page Reserved for Financial Summary



## **Street, Bridge Rehabilitation** Funding Summary (in thousands of dollars)

Fund Source	2021	2022	2023	2024	2025	2026
BRIDGE	\$9,098	\$500	\$0	\$0	\$0	\$0
Levy	\$0	\$0	\$0	\$0	\$0	\$0
REET	\$3	\$0	\$0	\$0	\$0	\$0
Sec 129	\$0	\$0	\$0	\$0	\$0	\$0
Total	\$9,100	\$500	\$0	\$0	\$0	\$0

#### **Hatch Rd Bridge Deck Replacement**

STR-2018-4

#### **Executive Summary**

Reconstruction of the Hatch Bridge deck to perpetuate the existing functionality.

#### **Project Justification**

Existing bridge deck requires costly regular maintenance. The new deck will extend the life and lower maintenance costs.

This project meets the following comprehensive plan goals and/or policies:

Meets TR Goal C. Accommodate Access to Daily Needs and Priority Destinations by maintaining a vital infrastructure link.

#### Location

Other Location

Hatch Rd Bridge over Hangman Creek adjacent to Highway 195

#### **Project Status**

Active

Project number: 2018085

#### **External Factors**

#### Maintenance

Maintenance of capital facilities, buildings and infrastructure has an impact on a Department's operating budget, and thus routine maintenance costs for new and ongoing projects are identified in the table below.

	2021	2022	2023	2024	2025	2026	Total
Expected Annual Maintenance	\$0	\$0	\$0	\$0	\$0	\$0	\$0

#### **Hatch Rd Bridge Deck Replacement**

STR-2018-4

#### **Spending**

Project Phase	Prior Spending	2020		Estimated Spending									
	opending		2021	2021 2022 2023 2024 2025 2026 6 Year Total									
Construction	\$0	\$0	\$1,600,436	\$0	\$0	\$0	\$0	\$0	\$1,600,436	\$1,600,436			
Design	\$10,061	\$311,689	\$0	\$0	\$0	\$0	\$0	\$0	\$0	\$321,750			
Total	\$10,061	\$311,689	\$1,600,436	\$0	\$0	\$0	\$0	\$0	\$1,600,436	\$1,922,186			

#### **Funding**

Funding Name	Source	Status*	Prior Funding	2020		Estimated Funding							
rame			i unung		2021	2022	2023	2024	2025	2026	6 Year Total		
BRIDGE	Federal	Funded	\$2,058	\$279,192	\$1,597,500	\$0	\$0	\$0	\$0	\$0	\$1,597,500	\$1,878,750	
REET	Federal	Funded	\$8,003	\$32,497	\$2,936	\$0	\$0	\$0	\$0	\$0	\$2,936	\$43,436	
Total			\$10,061	\$311,689	\$1,600,436	\$0	\$0	\$0	\$0	\$0	\$1,600,436	\$1,922,186	

- Unidentified: Funding source has not yet been determined
- Identified: Funding source has been found, but not yet requested
- Applied: Grant or loan application has been submitted, or budget has been requested
- Awarded: Grant or loan has been offered but the contract has not yet been signed or budget has not yet been approved by Council
- Encumbered: Project contract has been signed and funds have been allocated to spend on the project

#### Post Street Replacement Bridge

STR-2012-26

#### **Executive Summary**

Reconstruct the bridge, including foundation, superstructure, and full deck. New bridge will continue to support utility mains including sewer trunk-line and water transmission main, as well as conduit and cable for electrical, lighting and communication needs.

#### **Project Justification**

The current structure is deteriorating and needs to be replaced. A Type, Size, and Location (TS&L) study was conducted to address all modes of travel.

This project meets the following comprehensive plan goals and/or policies:

Meets TR Goal E. Respect natural & Community Assets by recreating a bridge that serves the community as an asset to the local network, the parks, the Centennial trail, etc. The level of integration and focus on effective delivery also meets TR Goal G. Maximize Public Benefits.

#### Location

Other Location

Post St. Crossing at Spokane River.

#### **Project Status**

Active

Project Number: 2017105(2001041) TS&L Study complete. Design is underway in 2018 via Progressive Design Build delivery format. Construction is scheduled to begin after the CSO 26.

#### **External Factors**

Coordination of timing with surrounding road closures will dictate actual construction start. CSO 26 and Riverfront Park projects will each impact this schedule.

#### Maintenance

Maintenance of capital facilities, buildings and infrastructure has an impact on a Department's operating budget, and thus routine maintenance costs for new and ongoing projects are identified in the table below.

	2021	2022	2023	2024	2025	2026	Total
Expected Annual Maintenance	\$0	\$0	\$0	\$0	\$0	\$0	\$0

#### Post Street Replacement Bridge

STR-2012-26

#### **Spending**

Project Phase	Prior Spending	2020		Estimated Spending								
	openang		2021	2022	2023	2024	2025	2026	6 Year Total			
Construction	\$0	\$4,000,000	\$7,500,000	\$500,000	\$0	\$0	\$0	\$0	\$8,000,000	\$12,000,000		
Design	\$1,790,429	\$20,000	\$0	\$0	\$0	\$0	\$0	\$0	\$0	\$1,810,429		
Total	\$1,790,429	\$4,020,000	\$7,500,000	\$500,000	\$0	\$0	\$0	\$0	\$8,000,000	\$13,810,429		

#### **Funding**

Funding Name	Source	Status*	Prior Funding	2020	Estimated Funding								
Name			Fullding		2021	2022	2023	2024	2025	2026	6 Year Total		
BRIDGE	Federal	Funded	\$0	\$4,000,000	\$7,500,000	\$500,000	\$0	\$0	\$0	\$0	\$8,000,000	\$12,000,000	
Levy	Local	Funded	\$421,429	\$20,000	\$0	\$0	\$0	\$0	\$0	\$0	\$0	\$441,429	
Sec 129	Federal	Funded	\$1,369,000	\$0	\$0	\$0	\$0	\$0	\$0	\$0	\$0	\$1,369,000	
Total			\$1,790,429	\$4,020,000	\$7,500,000	\$500,000	\$0	\$0	\$0	\$0	\$8,000,000	\$13,810,429	

- Unidentified: Funding source has not yet been determined
- Identified: Funding source has been found, but not yet requested
- Applied: Grant or loan application has been submitted, or budget has been requested
- Awarded: Grant or loan has been offered but the contract has not yet been signed or budget has not yet been approved by Council
- Encumbered: Project contract has been signed and funds have been allocated to spend on the project



# **Street, Street Capital** Funding Summary (in thousands of dollars)

(III tiloudullud di dolle						
Fund Source	2021	2022	2023	2024	2025	2026
CMAQ	\$405	\$67	\$0	\$0	\$0	\$0
FMSIB	\$0	\$0	\$0	\$200	\$320	\$4,550
Grant	\$0	\$200	\$3,367	\$2,810	\$6,838	\$3,328
HIP	\$0	\$1,000	\$470	\$0	\$0	\$0
Impact Fee	\$10	\$50	\$0	\$0	\$0	\$0
Levy	\$6,950	\$6,615	\$3,788	\$2,185	\$5,147	\$6,147
NHS	\$130	\$0	\$0	\$0	\$0	\$0
PDA	\$50	\$40	\$900	\$0	\$0	\$0
Private	\$0	\$50	\$500	\$0	\$0	\$0
Redlight	\$0	\$0	\$0	\$0	\$0	\$0
REET	\$1,534	\$680	\$685	\$835	\$1,054	\$4,719
SEPA	\$0	\$0	\$0	\$0	\$0	\$0
SIII-PDA-ROW	\$0	\$0	\$0	\$0	\$0	\$0
SIUE-RIVER	\$100	\$900	\$0	\$0	\$0	\$0
STA	\$7,910	\$1,235	\$0	\$0	\$0	\$0
STA Grant	\$0	\$0	\$0	\$0	\$0	\$0
STBG	\$540	\$4,210	\$2,391	\$355	\$295	\$3,200
TIB	\$0	\$1,185	\$1,865	\$180	\$680	\$6,875
UDRA	\$3,500	\$500	\$0	\$0	\$0	\$0
WSDOT	\$4,635	\$375	\$0	\$0	\$0	\$0
Total	\$25,764	\$17,107	\$13,966	\$6,565	\$14,334	\$28,819

12th Ave. - Deer Heights Rd. to Flint Rd.

STR-2020-22

#### **Executive Summary**

Construct new arterial roadway from Deer Heights to Flint Rd., connecting to existing 12th Ave. within Airway Heights at Deer Heights Rd.

#### **Project Justification**

Improve and increase east-west traffic capacity. Provide an alternative route to Hwy 2.

This project meets the following comprehensive plan goals and/or policies:

TR Goal B: Provide Transportation Choices; TR Goal D: Promote Economic Opportunity

#### Location

Other Location

12th Ave. from Deer Heights Rd. to Flint Rd.

#### **Project Status**

Active

Project planning underway by West Plains PDA.

#### **External Factors**

Securing additional funding for construction.

#### Maintenance

Maintenance of capital facilities, buildings and infrastructure has an impact on a Department's operating budget, and thus routine maintenance costs for new and ongoing projects are identified in the table below.

	2021	2022	2023	2024	2025	2026	Total
Expected Annual Maintenance	\$0	\$0	\$0	\$0	\$0	\$0	\$0

#### 12th Ave. - Deer Heights Rd. to Flint Rd.

STR-2020-22

#### **Spending**

Project Phase	Prior Spending	2020			Est	imated Spe	nding			Total
	opending		2021	2022	2023	2024	2025	2026	6 Year Total	
Construction	\$0	\$0	\$0	\$0	\$3,700,000	\$0	\$0	\$0	\$3,700,000	\$3,700,000
Design	\$0	\$0	\$50,000	\$250,000	\$0	\$0	\$0	\$0	\$300,000	\$300,000
Total	\$0	\$0	\$50,000	\$250,000	\$3,700,000	\$0	\$0	\$0	\$4,000,000	\$4,000,000

#### **Funding**

Funding Name	Source	Status*	Prior Funding	2020			Es	timated Fur	ding			Total
Name			i unumg		2021	2022	2023	2024	2025	2026	6 Year Total	
Grant	Unidentified	Unfunded	\$0	\$0	\$0	\$200,000	\$3,200,000	\$0	\$0	\$0	\$3,400,000	\$3,400,000
PDA	Local	Funded	\$0	\$0	\$50,000	\$0	\$0	\$0	\$0	\$0	\$50,000	\$50,000
Private	Unidentified	Unfunded	\$0	\$0	\$0	\$50,000	\$500,000	\$0	\$0	\$0	\$550,000	\$550,000
Total			\$0	\$0	\$50,000	\$250,000	\$3,700,000	\$0	\$0	\$0	\$4,000,000	\$4,000,000

- Unidentified: Funding source has not yet been determined
- Identified: Funding source has been found, but not yet requested
- Applied: Grant or loan application has been submitted, or budget has been requested
- Awarded: Grant or loan has been offered but the contract has not yet been signed or budget has not yet been approved by Council
- Encumbered: Project contract has been signed and funds have been allocated to spend on the project

#### 1st Avenue, Maple St to Monroe St

STR-2016-25

#### **Executive Summary**

Construct full depth roadway, repair sidewalk, provide for bike facilities, and upgrade signals & lighting. Integrate with utilities to include replacement of water main from Madison to Howard Streets. Also coordinate to complement Spokane Transit's Central City Line. Implement APS updates.

#### **Project Justification**

This section of roadway and utility infrastructure is in need of rehabilitation. Vaulted sidewalks are in need of attention to reduce risk of failure.

This project meets the following comprehensive plan goals and/or policies:

Meets TR Gaol D. Promote Economic Opportunity in supporting functionality of the CCL. Accommodates access to daily needs through a variety of transportation choices; meeting TR Goals B. Provide Transportation Choices and C. Accommodate Access to Daily Needs and Priority Destinations.

#### Location

Other Location

First Avenue between Maple Street and Monroe Street.

#### **Project Status**

Active

Project 2016091 Candidate for Alternative Delivery Scoping to begin in 2024; Design in 2026; Construction in 2027.

#### **External Factors**

Grant funds will be required to move into the construction phase.

#### Maintenance

Maintenance of capital facilities, buildings and infrastructure has an impact on a Department's operating budget, and thus routine maintenance costs for new and ongoing projects are identified in the table below.

	2021	2022	2023	2024	2025	2026	Total
Expected Annual Maintenance	\$0	\$0	\$0	\$0	\$0	\$0	\$0

#### 1st Avenue, Maple St to Monroe St

STR-2016-25

#### **Spending**

Project Phase	Prior Spending	2020		Estimated Spending								
	opending		2021	2022	2023	2024	2025	2026	6 Year Total			
Design	\$0	\$0	\$0	\$0	\$0	\$0	\$0	\$0	\$0	\$0		
Planning	\$0	\$0	\$0	\$0	\$0	\$0	\$15,000	\$0	\$15,000	\$15,000		
Total	\$0	\$0	\$0	\$0	\$0	\$0	\$15,000	\$0	\$15,000	\$15,000		

#### **Funding**

Funding Name	Source	Status*	Prior Funding	2020			Es	timated Fur	nding			Total
ruamo			, anding		2021	2022	2023	2024	2025	2026	6 Year Total	
Levy	Local	Funded	\$0	\$0	\$0	\$0	\$0	\$0	\$15,000	\$0	\$15,000	\$15,000
Total			\$0	\$0	\$0	\$0	\$0	\$0	\$15,000	\$0	\$15,000	\$15,000

- Unidentified: Funding source has not yet been determined
- Identified: Funding source has been found, but not yet requested
- Applied: Grant or loan application has been submitted, or budget has been requested
- Awarded: Grant or loan has been offered but the contract has not yet been signed or budget has not yet been approved by Council
- Encumbered: Project contract has been signed and funds have been allocated to spend on the project

#### 1st Avenue, Monroe St to Wall St

STR-2017-6

#### **Executive Summary**

Construct full depth roadway, repair sidewalk, provide for bike facilities, and upgrade signals & lighting. Integrate with utilities to include replacement of water main from Madison to Howard Streets. Also coordinate to complement Spokane Transit's Central City Line. Implement APS updates.

#### **Project Justification**

This section of roadway and utility infrastructure is deteriorating and is in need of rehabilitation. Vaulted sidewalks are in need of attention to reduce risk of failure.

This project meets the following comprehensive plan goals and/or policies:

Meets TR Goal D. Promote Economic Opportunity in supporting functionality of the CCL. Accommodates access to daily needs through a variety of transportation choices; meeting TR Goals B. Provide Transportation Choices and C. Accommodate Access to Daily Needs and Priority Destinations.

#### Location

Other Location

First Avenue between Monroe Street and Wall Street.

#### **Project Status**

Active

Project number: 2017078 candidate for Alternative Delivery

Scoping: 2024; Design 2027; Construction 2028 Project is

#### **External Factors**

Grant funds will be required to move into the construction phase.

#### Maintenance

Maintenance of capital facilities, buildings and infrastructure has an impact on a Department's operating budget, and thus routine maintenance costs for new and ongoing projects are identified in the table below.

	2021	2022	2023	2024	2025	2026	Total
Expected Annual Maintenance	\$0	\$0	\$0	\$0	\$0	\$0	\$0

#### 1st Avenue, Monroe St to Wall St

STR-2017-6

#### **Spending**

Project Phase	Prior Spending	2020			Est	imated Spe	nding			Total
	oponumg		2021	2022	2023	2024	2025	2026	6 Year Total	
Planning	\$0	\$0	\$0	\$0	\$0	\$0	\$15,000	\$0	\$15,000	\$15,000
Total	\$0	\$0	\$0	\$0	\$0	\$0	\$15,000	\$0	\$15,000	\$15,000

#### **Funding**

Funding Name	Source	Status*	Prior Funding	2020			Es	timated Fur	nding			Total
Name			1 unung		2021	2022	2023	2024	2025	2026	6 Year Total	
Levy	Local	Funded	\$0	\$0	\$0	\$0	\$0	\$0	\$15,000	\$0	\$15,000	\$15,000
Total			\$0	\$0	\$0	\$0	\$0	\$0	\$15,000	\$0	\$15,000	\$15,000

- Unidentified: Funding source has not yet been determined
- Identified: Funding source has been found, but not yet requested
- Applied: Grant or loan application has been submitted, or budget has been requested
- Awarded: Grant or loan has been offered but the contract has not yet been signed or budget has not yet been approved by Council
- Encumbered: Project contract has been signed and funds have been allocated to spend on the project

#### 1st Avenue, Wall St to Bernard St

STR-2017-87

#### **Executive Summary**

Construct full depth roadway, repair sidewalk, provide for bike facilities, and upgrade signals & lighting. Integrate with utilities to include replacement of water main from Madison to Howard Streets. Also coordinate to complement Spokane Transit's Central City Line. Implement APS updates.

#### **Project Justification**

This section of roadway and utility infrastructure is deteriorating and is in need of rehabilitation. Vaulted sidewalks are in need of attention to reduce risk of failure.

This project meets the following comprehensive plan goals and/or policies:

Meets TR Goal D. Promote Economic Opportunity in supporting functionality of the CCL. Accommodates access to daily needs through a variety of transportation choices; meeting TR Goals B. Provide Transportation Choices and C. Accommodate Access to Daily Needs and Priority Destinations.

#### Location

Other Location

First Avenue between Wall Street and Bernard Street.

#### **Project Status**

Active

Project number: 2017079 Scoping to begin in 2024; Design in 2028

#### **External Factors**

Grant funds will be required to move into the construction phase.

#### Maintenance

Maintenance of capital facilities, buildings and infrastructure has an impact on a Department's operating budget, and thus routine maintenance costs for new and ongoing projects are identified in the table below.

	2021	2022	2023	2024	2025	2026	Total
Expected Annual Maintenance	\$0	\$0	\$0	\$0	\$0	\$0	\$0

#### 1st Avenue, Wall St to Bernard St

STR-2017-87

#### **Spending**

Project Phase	Prior Spending	2020			Est	timated Spe	nding			Total
	oponumg		2021	2022	2023	2024	2025	2026	6 Year Total	
Planning	\$0	\$0	\$0	\$0	\$0	\$0	\$15,000	\$0	\$15,000	\$15,000
Total	\$0	\$0	\$0	\$0	\$0	\$0	\$15,000	\$0	\$15,000	\$15,000

#### **Funding**

Funding Name	Source	Status*	Prior Funding	2020			Es	timated Fur	nding			Total
Name			1 unung		2021	2022	2023	2024	2025	2026	6 Year Total	
Levy	Local	Funded	\$0	\$0	\$0	\$0	\$0	\$0	\$15,000	\$0	\$15,000	\$15,000
Total			\$0	\$0	\$0	\$0	\$0	\$0	\$15,000	\$0	\$15,000	\$15,000

- Unidentified: Funding source has not yet been determined
- Identified: Funding source has been found, but not yet requested
- Applied: Grant or loan application has been submitted, or budget has been requested
- Awarded: Grant or loan has been offered but the contract has not yet been signed or budget has not yet been approved by Council
- Encumbered: Project contract has been signed and funds have been allocated to spend on the project

#### 27th Avenue - SE Blvd to Ray

STR-2018-7

#### **Executive Summary**

Construct full depth roadway, repair sidewalk, and utility updates. Potential communication conduit and cable improvements.

#### **Project Justification**

Roadway and utility deterioration require attention.

This project meets the following comprehensive plan goals and/or policies:

Meets TR Goals B. Provide Transportation Choices and D. Promote Economic Opportunity by incorporating better transportation choices to all users while supporting the surrounding development potential.

#### Location

Other Location

27th Avenue between Southeast Boulevard and Ray Street

#### **Project Status**

Active

Project number: 2018087

#### **External Factors**

#### Maintenance

Maintenance of capital facilities, buildings and infrastructure has an impact on a Department's operating budget, and thus routine maintenance costs for new and ongoing projects are identified in the table below.

	2021	2022	2023	2024	2025	2026	Total
Expected Annual Maintenance	\$0	\$0	\$0	\$0	\$0	\$0	\$0

#### 27th Avenue - SE Blvd to Ray

STR-2018-7

#### **Spending**

Project Phase	Prior Spending	2020		Estimated Spending								
	opending		2021	2022	2023	2024	2025	2026	6 Year Total			
Construction	\$0	\$0	\$0	\$0	\$0	\$3,450,000	\$0	\$0	\$3,450,000	\$3,450,000		
Design	\$0	\$0	\$0	\$0	\$250,000	\$0	\$0	\$0	\$250,000	\$250,000		
Total	\$0	\$0	\$0	\$0	\$250,000	\$3,450,000	\$0	\$0	\$3,700,000	\$3,700,000		

#### Funding

Funding Name	Source	Status*	Prior Funding	2020	Estimated Funding						Total	
Hame			1 unung		2021	2022	2023	2024	2025	2026	6 Year Total	
Grant	Unidentified	Unfunded	\$0	\$0	\$0	\$0	\$166,675	\$2,300,115	\$0	\$0	\$2,466,790	\$2,466,790
Levy	Local	Funded	\$0	\$0	\$0	\$0	\$83,325	\$1,149,885	\$0	\$0	\$1,233,210	\$1,233,210
Total			\$0	\$0	\$0	\$0	\$250,000	\$3,450,000	\$0	\$0	\$3,700,000	\$3,700,000

- Unidentified: Funding source has not yet been determined
- Identified: Funding source has been found, but not yet requested
- Applied: Grant or loan application has been submitted, or budget has been requested
- Awarded: Grant or loan has been offered but the contract has not yet been signed or budget has not yet been approved by Council
- Encumbered: Project contract has been signed and funds have been allocated to spend on the project

#### 4th Avenue, Sunset Hwy to Maple St

STR-2016-30

#### **Executive Summary**

Construct full depth roadway, repair sidewalk. This project will also replace a segment of the water distribution main, provide for stormwater separation, replace electrical, lighting and upgrade signals at Maple to include APS as needed.

#### **Project Justification**

This section of roadway and infrastructure is deteriorating and is need of rehabilitation.

This project meets the following comprehensive plan goals and/or policies:

Meets TR Goals C. Accommodate Access to Daily Needs and Priority Destinations and E. Respect natural & Community Assets by accommodating access to daily needs. Also, as an integrated project, this investment maximizes public benefit; TR Goal G. Maximize Public Benefits and Fiscal Responsibility.

#### Location

Other Location

4th Avenue between Sunset Hwy and Maple Street

#### **Project Status**

Active

Project number: 2016095 Design: 2022; Construction: 2023

#### **External Factors**

Grant funds will be required to move into the construction phase.

#### Maintenance

Maintenance of capital facilities, buildings and infrastructure has an impact on a Department's operating budget, and thus routine maintenance costs for new and ongoing projects are identified in the table below.

	2021	2022	2023	2024	2025	2026	Total
Expected Annual Maintenance	\$0	\$0	\$0	\$0	\$0	\$0	\$0

# 4th Avenue, Sunset Hwy to Maple St

STR-2016-30

# **Spending**

Project Phase	Prior Spending	2020 Estimated Spending								Total
	opending		2021	2022	2023	2024	2025	2026	6 Year Total	
Construction	\$0	\$0	\$0	\$0	\$2,800,000	\$0	\$0	\$0	\$2,800,000	\$2,800,000
Design	\$0	\$0	\$0	\$280,000	\$0	\$0	\$0	\$0	\$280,000	\$280,000
Total	\$0	\$0	\$0	\$280,000	\$2,800,000	\$0	\$0	\$0	\$3,080,000	\$3,080,000

## **Funding**

Funding Name	Source	Status*	Prior Funding	2020	Estimated Funding							
Name			1 unung		2021	2022	2023	2024	2025	2026	6 Year Total	
Levy	Local	Funded	\$0	\$0	\$0	\$95,000	\$935,000	\$0	\$0	\$0	\$1,030,000	\$1,030,000
TIB	Identified	Unfunded	\$0	\$0	\$0	\$185,000	\$1,865,000	\$0	\$0	\$0	\$2,050,000	\$2,050,000
Total			\$0	\$0	\$0	\$280,000	\$2,800,000	\$0	\$0	\$0	\$3,080,000	\$3,080,000

- Unidentified: Funding source has not yet been determined
- Identified: Funding source has been found, but not yet requested
- Applied: Grant or loan application has been submitted, or budget has been requested
- Awarded: Grant or loan has been offered but the contract has not yet been signed or budget has not yet been approved by Council
- Encumbered: Project contract has been signed and funds have been allocated to spend on the project

## Aubrey L. White Parkway, Downriver to Treatment Plant

STR-2018-17

### **Executive Summary**

Roadway reconstruction to include updates to retaining walls and stormwater management, as necessary.

#### **Project Justification**

Roadway and drainage conditions have deteriorated and need to be addressed.

This project meets the following comprehensive plan goals and/or policies:

Meets TR Goals C. Accommodate Access to Daily Needs and Priority Destinations and G. Maximize Public Benefits and Fiscal Responsibility With Integration by accommodating roadway access and taking care of the assets of our community while updating an access point to wastewater facilities.

#### Location

Other Location

Aubrey L White Parkway between Downriver Drive and the Wastewater Treatment Plant

### **Project Status**

Active

Project number: 2018096

### **External Factors**

Work funded largely through wastewater treatment plant operations.

#### Maintenance

Maintenance of capital facilities, buildings and infrastructure has an impact on a Department's operating budget, and thus routine maintenance costs for new and ongoing projects are identified in the table below.

	2021	2022	2023	2024	2025	2026	Total
Expected Annual Maintenance	\$0	\$0	\$0	\$0	\$0	\$0	\$0

# **Aubrey L. White Parkway, Downriver to Treatment Plant**

STR-2018-17

# **Spending**

Project Phase	Prior Spending	2020		Estimated Spending								
	Openanig		2021	2021 2022 2023 2024 2025 2026 6 Year Total								
Construction	\$0	\$0	\$0	\$1,000,000	\$0	\$0	\$0	\$0	\$1,000,000	\$1,000,000		
Total	\$0	\$0	\$0	\$1,000,000	\$0	\$0	\$0	\$0	\$1,000,000	\$1,000,000		

## **Funding**

Funding Name	Source	Status*	Prior Funding	2020		Estimated Funding							
Name			Tunding		2021	2022	2023	2024	2025	2026	6 Year Total		
Levy	Local	Funded	\$0	\$0	\$0	\$1,000,000	\$0	\$0	\$0	\$0	\$1,000,000	\$1,000,000	
Total			\$0	\$0	\$0	\$1,000,000	\$0	\$0	\$0	\$0	\$1,000,000	\$1,000,000	

- Unidentified: Funding source has not yet been determined
- Identified: Funding source has been found, but not yet requested
- Applied: Grant or loan application has been submitted, or budget has been requested
- · Awarded: Grant or loan has been offered but the contract has not yet been signed or budget has not yet been approved by Council
- Encumbered: Project contract has been signed and funds have been allocated to spend on the project

## **Broadway Avenue - Cedar to Post**

STR-2018-10

## **Executive Summary**

Construct full depth roadway, repair sidewalk, communication conduit and cable, signal and utility updates. Implement APS updates as appropriate.

## **Project Justification**

Roadway and utility deterioration require attention.

This project meets the following comprehensive plan goals and/or policies:

Meets TR Goals B. Provide Transportation Choices and D. Promote Economic Opportunity by incorporating better transportation choices to all users while supporting the surrounding development potential.

## Location

Other Location

Broadway Avenue between Cedar Street and Post Street (initial phase). Future phases to cover Summit Blvd to Cedar St

## **Project Status**

Active

Project number: 2018090

### **External Factors**

Time around local development projects.

### Maintenance

Maintenance of capital facilities, buildings and infrastructure has an impact on a Department's operating budget, and thus routine maintenance costs for new and ongoing projects are identified in the table below.

	2021	2022	2023	2024	2025	2026	Total
Expected Annual Maintenance	\$0	\$0	\$0	\$0	\$0	\$0	\$0

# **Broadway Avenue – Cedar to Post**

STR-2018-10

# **Spending**

Project Phase	Prior Spending	2020	Estimated Spending									
	openang		2021	2021 2022 2023 2024 2025 2026 6 Year Total								
Construction	\$0	\$0	\$0	\$0	\$0	\$0	\$7,100,000	\$0	\$7,100,000	\$7,100,000		
Design	\$0	\$0	\$0	\$0	\$0	\$770,000	\$0	\$0	\$770,000	\$770,000		
Planning	\$0	\$0	\$0	\$15,000	\$0	\$0	\$0	\$0	\$15,000	\$15,000		
Total	\$0	\$0	\$0	\$15,000	\$0	\$770,000	\$7,100,000	\$0	\$7,885,000	\$7,885,000		

# Funding

Funding Name	Source	Status*	Prior Funding	2020		Estimated Funding						
ramo			, anding		2021	2022	2023	2024	2025	2026	6 Year Total	
Grant	Unidentified	Unfunded	\$0	\$0	\$0	\$0	\$0	\$510,000	\$4,730,000	\$0	\$5,240,000	\$5,240,000
Levy	Local	Funded	\$0	\$0	\$0	\$15,000	\$0	\$260,000	\$2,370,000	\$0	\$2,645,000	\$2,645,000
Total			\$0	\$0	\$0	\$15,000	\$0	\$770,000	\$7,100,000	\$0	\$7,885,000	\$7,885,000

- Unidentified: Funding source has not yet been determined
- Identified: Funding source has been found, but not yet requested
- Applied: Grant or loan application has been submitted, or budget has been requested
- Awarded: Grant or loan has been offered but the contract has not yet been signed or budget has not yet been approved by Council
- Encumbered: Project contract has been signed and funds have been allocated to spend on the project

## Flexible Arterial Maintenance Program

STR-2019-88

### **Executive Summary**

This program allows local capital street dollars that are scheduled for a given year to be re-assigned to maintenance activities when an anticipated grant is not awarded. The original capital projects that fall into this situation will be postponed for future grant opportunities.

### **Project Justification**

The investment premise for the 2014 Street Levy was to improve our arterial street network condition through capital and maintenance activities. This program holds an emphasis on the importance of preserving our streets as possible through timely investments.

This project meets the following comprehensive plan goals and/or policies:

Meets Transportation goals C. Accommodate Access to Daily Needs and Priority Destinations, and E. Respect natural & Community Assets by maintaining the roadway system in serviceable condition.

### Location

Other Location

Various arterial streets.

### **Project Status**

Active

Project selections will occur late in a year; given that anticipated grant dollars end up not being awarded. Dollars shown here-in are transferred to the Street Maintenance program.

#### **External Factors**

This funding will be programmed as it comes available. The programming will lean on the prioritization processes that select maintenance projects, and will thus accelerate the overall maintenance program.

#### Maintenance

Maintenance of capital facilities, buildings and infrastructure has an impact on a Department's operating budget, and thus routine maintenance costs for new and ongoing projects are identified in the table below.

	, ,						
	2021	2022	2023	2024	2025	2026	Total
Expected Annual Maintenance	\$0	\$0	\$0	\$0	\$0	\$0	\$0

# **Flexible Arterial Maintenance Program**

STR-2019-88

# **Spending**

Project Phase	Prior Spending	2020		Estimated Spending									
	oponumg		2021	2022	2023	2024	2025	2026	6 Year Total				
Construction	\$0	\$0	\$550,000	\$500,000	\$1,500,000	\$500,000	\$0	\$0	\$3,050,000	\$3,050,000			
Total	\$0	\$0	\$550,000	\$500,000	\$1,500,000	\$500,000	\$0	\$0	\$3,050,000	\$3,050,000			

## **Funding**

Funding Name	Source	Status*	Prior Funding	2020		Estimated Funding							
Hame			ranang		2021	2022	2023	2024	2025	2026	6 Year Total		
Levy	Local	Funded	\$0	\$0	\$550,000	\$500,000	\$1,500,000	\$500,000	\$0	\$0	\$3,050,000	\$3,050,000	
Total			\$0	\$0	\$550,000	\$500,000	\$1,500,000	\$500,000	\$0	\$0	\$3,050,000	\$3,050,000	

- Unidentified: Funding source has not yet been determined
- Identified: Funding source has been found, but not yet requested
- Applied: Grant or loan application has been submitted, or budget has been requested
- Awarded: Grant or loan has been offered but the contract has not yet been signed or budget has not yet been approved by Council
- Encumbered: Project contract has been signed and funds have been allocated to spend on the project

## Fort George Wright, Government Way to River

STR-2016-31

### **Executive Summary**

Construct full depth roadway and repair sidewalk. Project will replace the water main, separate stormwater, upgrade lighting and communication. Incorporate area plan: lane reconfiguration, signals, enhance transit, bicycle, and pedestrian routing as appropriate. Include APS as appropriate at signals

### **Project Justification**

This section of roadway and infrastructure is deteriorating and is need of rehabilitation.

This project meets the following comprehensive plan goals and/or policies:

Meets TR Goals B. Provide Transportation Choices and C. Accommodate Access to Daily Needs and Priority Destinations by improving upon all modes of transportation while accommodating access to priority destinations.

#### Location

Other Location

Fort George Wright between Government Way and the Spokane River

#### **Project Status**

Active

Project number: 2016096 Scoping in 2022; Design in 2023; Construction 2025 - 2026

#### **External Factors**

A planning effort around Land Use is progressing. This includes consideration for safety, STA routing, and future development potential. Initial results point to a very different cross section than what exists today. Traffic signals are also under consideration to accommodate future system requirements. Incorporate these planning efforts as project is chartered for design. Grant funds will be required to move into the construction phase.

#### Maintenance

Maintenance of capital facilities, buildings and infrastructure has an impact on a Department's operating budget, and thus routine maintenance costs for new and ongoing projects are identified in the table below.

	2021	2022	2023	2024	2025	2026	Total
Expected Annual Maintenance	\$10,000	\$10,000	\$0	\$0	\$0	\$0	\$60,000

# Fort George Wright, Government Way to River

STR-2016-31

# **Spending**

Project Phase	Prior Spending	2020			Total					
	Spending		2021	2022	2023	2024	2025	2026	6 Year Total	
Construction	\$0	\$0	\$0	\$0	\$0	\$0	\$0	\$4,500,000	\$4,500,000	\$4,500,000
Design	\$0	\$0	\$0	\$0	\$0	\$540,000	\$560,000	\$0	\$1,100,000	\$1,100,000
Planning	\$0	\$0	\$0	\$0	\$20,000	\$0	\$0	\$0	\$20,000	\$20,000
Total	\$0	\$0	\$0	\$0	\$20,000	\$540,000	\$560,000	\$4,500,000	\$5,620,000	\$5,620,000

# Funding

Funding Name	·								Total			
Name			I unumg		2021	2022	2023	2024	2025	2026	6 Year Total	
Levy	Local	Funded	\$0	\$0	\$0	\$0	\$20,000	\$180,000	\$190,000	\$1,500,000	\$1,890,000	\$1,890,000
STBG	Identified	Unfunded	\$0	\$0	\$0	\$0	\$0	\$180,000	\$185,000	\$1,500,000	\$1,865,000	\$1,865,000
TIB	Identified	Unfunded	\$0	\$0	\$0	\$0	\$0	\$180,000	\$185,000	\$1,500,000	\$1,865,000	\$1,865,000
Total			\$0	\$0	\$0	\$0	\$20,000	\$540,000	\$560,000	\$4,500,000	\$5,620,000	\$5,620,000

- Unidentified: Funding source has not yet been determined
- Identified: Funding source has been found, but not yet requested
- Applied: Grant or loan application has been submitted, or budget has been requested
- Awarded: Grant or loan has been offered but the contract has not yet been signed or budget has not yet been approved by Council
- Encumbered: Project contract has been signed and funds have been allocated to spend on the project

### Freya Street, Garland Avenue to Francis Avenue

STR-2017-8

### **Executive Summary**

Construct full depth roadway with drainage to bio-infiltration facilities aside the roadway. Roadway width is minimal, although intersections to be built for industrial freight movement. This implementation is a target investment strategy. Project split at Wellesley for delivery in two phases.

#### **Project Justification**

This project will prepare Freya Street to function in the capacity of the surrounding Industrial usage. Zoning and environmental improvements on adjacent properties are preparing this area for future development. These street improvements will facilitate such opportunities.

This project meets the following comprehensive plan goals and/or policies:

Meets TR Goals C. Accommodate Access to Daily Needs and Priority Destinations and D. Promote Economic Opportunity by accommodating access to daily needs through reconstruction that will support the freight network for this industrial area.

#### Location

Other Location

Freya Street between Garland Avenue and Francis Avenue Phase break at Wellesley with first phase to the north.

### **Project Status**

Active

Project Number: 2017081 Design in 2024; Construction to begin in 2025

#### **External Factors**

The area planning and environmental improvements continue to evolve and generate interest for prospective developments. The readiness of a large-scale development in the project vicinity could influence accelerated project delivery.

#### Maintenance

Maintenance of capital facilities, buildings and infrastructure has an impact on a Department's operating budget, and thus routine maintenance costs for new and ongoing projects are identified in the table below.

	2021	2022	2023	2024	2025	2026	Total
Expected Annual Maintenance	\$0	\$0	\$0	\$0	\$0	\$0	\$0

# Freya Street, Garland Avenue to Francis Avenue

STR-2017-8

# **Spending**

Project Phase	Prior Spending	2020	Estimated Spending								
	Spending		2021	2021 2022 2023 2024 2025 2026 6 Year Total							
Construction	\$0	\$0	\$0	\$0	\$0	\$0	\$0	\$6,500,000	\$6,500,000	\$6,500,000	
Design	\$0	\$0	\$0	\$0	\$0	\$300,000	\$380,000	\$0	\$680,000	\$680,000	
Land purchase	\$0	\$0	\$0	\$0	\$0	\$0	\$100,000	\$0	\$100,000	\$100,000	
Total	\$0	\$0	\$0	\$0	\$0	\$300,000	\$480,000	\$6,500,000	\$7,280,000	\$7,280,000	

# Funding

Funding Name	Source	Status*	Prior Funding	2020	Estimated Funding							Total
reamo			i anang		2021	2022	2023	2024	2025	2026	6 Year Total	
FMSIB	Identified	Unfunded	\$0	\$0	\$0	\$0	\$0	\$200,000	\$320,000	\$4,330,000	\$4,850,000	\$4,850,000
REET	Local	Funded	\$0	\$0	\$0	\$0	\$0	\$100,000	\$160,000	\$2,170,000	\$2,430,000	\$2,430,000
Total			\$0	\$0	\$0	\$0	\$0	\$300,000	\$480,000	\$6,500,000	\$7,280,000	\$7,280,000

- Unidentified: Funding source has not yet been determined
- Identified: Funding source has been found, but not yet requested
- Applied: Grant or loan application has been submitted, or budget has been requested
- Awarded: Grant or loan has been offered but the contract has not yet been signed or budget has not yet been approved by Council
- Encumbered: Project contract has been signed and funds have been allocated to spend on the project

## Geiger Road from Medical Lake Interchange to Grove Road Int

STR-2019-23

### **Executive Summary**

Street and utility reconstruction of the Geiger Road as part of a multi-jurisdictional project. Phase 1 construction is happening in 2019 and Phase 2 is scheduled to begin in 2020.

## **Project Justification**

Integrated multi-jurisdictional coordination to facilitate further economic development opportunities.

This project meets the following comprehensive plan goals and/or policies:

Meets Transportation goal G. Maximize Public Benefits and Fiscal Responsibility With Integration by working with Spokane County and WSDOT to deliver street and utility upgrades to promote economic opportunity.

### Location

Other Location

Geiger Road from Medical Lake interchange to Grove Road Interchange

## **Project Status**

Active

Project Number: 2019067 Phase 1 construction in 2019 and Phase 2 in 2020. Spokane County is lead on the project.

#### **External Factors**

#### Maintenance

Maintenance of capital facilities, buildings and infrastructure has an impact on a Department's operating budget, and thus routine maintenance costs for new and ongoing projects are identified in the table below.

	2021	2022	2023	2024	2025	2026	Total
Expected Annual Maintenance	\$0	\$0	\$0	\$0	\$0	\$0	\$0

# **Geiger Road from Medical Lake Interchange to Grove Road Int**

STR-2019-23

# **Spending**

Project Phase	Prior Spending	2020		Estimated Spending								
	Oponanig		2021	2022	2023	2024	2025	2026	6 Year Total			
Construction	\$0	\$500,000	\$200,000	\$0	\$0	\$0	\$0	\$0	\$200,000	\$700,000		
Total	\$0	\$500,000	\$200,000	\$0	\$0	\$0	\$0	\$0	\$200,000	\$700,000		

## **Funding**

Funding Name	Source	Status*	Prior Funding	2020		Estimated Funding							
Hame			ranang		2021	2022	2023	2024	2025	2026	6 Year Total		
Levy	Local	Funded	\$0	\$500,000	\$200,000	\$0	\$0	\$0	\$0	\$0	\$200,000	\$700,000	
Total			\$0	\$500,000	\$200,000	\$0	\$0	\$0	\$0	\$0	\$200,000	\$700,000	

- Unidentified: Funding source has not yet been determined
- Identified: Funding source has been found, but not yet requested
- Applied: Grant or loan application has been submitted, or budget has been requested
- Awarded: Grant or loan has been offered but the contract has not yet been signed or budget has not yet been approved by Council
- Encumbered: Project contract has been signed and funds have been allocated to spend on the project

## **General Engineering-Street**

STR-2012-99

## **Executive Summary**

Expenditures for scoping, design, right-of-way acquisition and construction management costs that are not covered by grants.

## **Project Justification**

This project is intended to fill the gaps for Design, right-of-way, and construction management costs that are not covered by grants.

This project meets the following comprehensive plan goals and/or policies:

This facilitates development of project concepts and integration for effective project deliveries; TR Goal G. Maximize Public Benefits and Fiscal Responsibility With Integration.

### Location

Other Location

Citywide

## **Project Status**

Active

Project number: n/a

### **External Factors**

### Maintenance

Maintenance of capital facilities, buildings and infrastructure has an impact on a Department's operating budget, and thus routine maintenance costs for new and ongoing projects are identified in the table below.

	2021	2022	2023	2024	2025	2026	Total
Expected Annual Maintenance	\$0	\$0	\$0	\$0	\$0	\$0	\$0

# **General Engineering-Street**

STR-2012-99

# **Spending**

Project Phase	Prior Spending	2020		Estimated Spending								
	oponumg		2021	2022	2023	2024	2025	2026	6 Year Total			
Planning	\$0	\$573,000	\$590,000	\$607,000	\$625,000	\$645,000	\$664,000	\$684,000	\$3,815,000	\$4,388,000		
Total	\$0	\$573,000	\$590,000	\$607,000	\$625,000	\$645,000	\$664,000	\$684,000	\$3,815,000	\$4,388,000		

## **Funding**

Funding Name	Source	Status*	Prior Funding	2020		Estimated Funding							
Hame			ranang		2021	2022	2023	2024	2025	2026	6 Year Total		
REET	Local	Funded	\$0	\$573,000	\$590,000	\$607,000	\$625,000	\$645,000	\$664,000	\$684,000	\$3,815,000	\$4,388,000	
Total			\$0	\$573,000	\$590,000	\$607,000	\$625,000	\$645,000	\$664,000	\$684,000	\$3,815,000	\$4,388,000	

- Unidentified: Funding source has not yet been determined
- Identified: Funding source has been found, but not yet requested
- Applied: Grant or loan application has been submitted, or budget has been requested
- Awarded: Grant or loan has been offered but the contract has not yet been signed or budget has not yet been approved by Council
- Encumbered: Project contract has been signed and funds have been allocated to spend on the project

## Havana Street - Sprague to Broadway

STR-2018-12

## **Executive Summary**

Construct full depth roadway, repair sidewalk, communication conduit and cable, signal and utility updates. Include APS as appropriate at signals.

## **Project Justification**

Roadway and utility deterioration require attention.

This project meets the following comprehensive plan goals and/or policies:

Meets TR Goals B. Provide Transportation Choices and D. Promote Economic Opportunity by incorporating better transportation choices to all users while supporting the surrounding development potential.

## Location

Other Location

Havana Street between Broadway Avenue and Sprague Avenue

## **Project Status**

Active

Project number: 2018092

#### **External Factors**

## Maintenance

Maintenance of capital facilities, buildings and infrastructure has an impact on a Department's operating budget, and thus routine maintenance costs for new and ongoing projects are identified in the table below.

	2021	2022	2023	2024	2025	2026	Total
Expected Annual Maintenance	\$0	\$0	\$0	\$0	\$0	\$0	\$0

# **Havana Street - Sprague to Broadway**

STR-2018-12

# **Spending**

Project Phase	Prior Spending	2020			Total					
	openang		2021	2022	2023	2024	2025	2026	6 Year Total	
Construction	\$0	\$0	\$0	\$0	\$0	\$0	\$0	\$0	\$0	\$0
Design	\$0	\$0	\$0	\$0	\$0	\$0	\$400,000	\$650,000	\$1,050,000	\$1,050,000
Total	\$0	\$0	\$0	\$0	\$0	\$0	\$400,000	\$650,000	\$1,050,000	\$1,050,000

## **Funding**

Funding Name	Source	Status*	Prior Funding	2020	Estimated Funding							Total
Name			1 unung		2021	2022	2023	2024	2025	2026	6 Year Total	
Grant	Unidentified	Unfunded	\$0	\$0	\$0	\$0	\$0	\$0	\$265,000	\$430,000	\$695,000	\$695,000
Levy	Local	Funded	\$0	\$0	\$0	\$0	\$0	\$0	\$135,000	\$220,000	\$355,000	\$355,000
Total			\$0	\$0	\$0	\$0	\$0	\$0	\$400,000	\$650,000	\$1,050,000	\$1,050,000

- Unidentified: Funding source has not yet been determined
- Identified: Funding source has been found, but not yet requested
- Applied: Grant or loan application has been submitted, or budget has been requested
- Awarded: Grant or loan has been offered but the contract has not yet been signed or budget has not yet been approved by Council
- Encumbered: Project contract has been signed and funds have been allocated to spend on the project

## Holland Avenue, Normandy St to Colton St

STR-2018-66

## **Executive Summary**

Roadway resurfacing in coordination with sewer work associated with the Marion Hay Intertie project.

## **Project Justification**

Utility work drives the need to resurface the roadway.

This project meets the following comprehensive plan goals and/or policies:

Meets TR Goal G. Maximize Public Benefits and Fiscal Responsibility With Integration by integrating street work with a major utility project investment.

### Location

Other Location

Holland Avenue between Normandy Street to Colton Street

## **Project Status**

Active

Project Number: 2017170

#### **External Factors**

## Maintenance

Maintenance of capital facilities, buildings and infrastructure has an impact on a Department's operating budget, and thus routine maintenance costs for new and ongoing projects are identified in the table below.

	2021	2022	2023	2024	2025	2026	Total
Expected Annual Maintenance	\$0	\$0	\$0	\$0	\$0	\$0	\$0

# Holland Avenue, Normandy St to Colton St

STR-2018-66

# **Spending**

Project Phase	Prior Spending	2020		Estimated Spending									
	Openanig		2021	2022	2023	2024	2025	2026	6 Year Total				
Construction	\$0	\$0	\$0	\$750,000	\$750,000	\$0	\$0	\$0	\$1,500,000	\$1,500,000			
Total	\$0	\$0	\$0	\$750,000	\$750,000	\$0	\$0	\$0	\$1,500,000	\$1,500,000			

## **Funding**

Funding Name	Source	Status*	Prior Funding	2020		Estimated Funding							
Hamo			Tunding		2021	2022	2023	2024	2025	2026	6 Year Total		
Levy	Local	Funded	\$0	\$0	\$0	\$750,000	\$750,000	\$0	\$0	\$0	\$1,500,000	\$1,500,000	
Total			\$0	\$0	\$0	\$750,000	\$750,000	\$0	\$0	\$0	\$1,500,000	\$1,500,000	

- Unidentified: Funding source has not yet been determined
- Identified: Funding source has been found, but not yet requested
- Applied: Grant or loan application has been submitted, or budget has been requested
- Awarded: Grant or loan has been offered but the contract has not yet been signed or budget has not yet been approved by Council
- Encumbered: Project contract has been signed and funds have been allocated to spend on the project

### **Howard St, Sprague Ave to Riverside Ave**

STR-2017-7

### **Executive Summary**

Pavement re-surfacing, sidewalk repair/updating, curb bump-outs, securing vaulted sidewalks, and upgrading lighting.

#### **Project Justification**

Pavement and utility infrastructure are aging and will need rehabilitation. Vaulted sidewalks need attention to reduce risk of failure.

This project meets the following comprehensive plan goals and/or policies:

Meets TR Goal D. Promote Economic Opportunity in supporting functionality of the CCL. Accommodates access to daily needs through a variety of transportation choices; meeting TR Goals B. Provide Transportation Choices and C. Accommodate Access to Daily Needs and Priority Destinations.

#### Location

Other Location

Howard Street between Sprague Avenue and Riverside Avenue.

### **Project Status**

Active

Project number: 2017082 Street re-surfacing to accommodate transit traffic and facilitate better active transportation as part of the CCL alignment.

#### **External Factors**

Spokane Transit Authority will fund this project as part of the Central City Line delivery.

#### Maintenance

Maintenance of capital facilities, buildings and infrastructure has an impact on a Department's operating budget, and thus routine maintenance costs for new and ongoing projects are identified in the table below.

	2021	2022	2023	2024	2025	2026	Total
Expected Annual Maintenance	\$0	\$0	\$0	\$0	\$0	\$0	\$0

# Howard St, Sprague Ave to Riverside Ave

STR-2017-7

# **Spending**

Project Phase	Prior Spending	2020	Estimated Spending							
	Openang		2021	2022	2023	2024	2025	2026	6 Year Total	
Construction	\$0	\$0	\$600,000	\$0	\$0	\$0	\$0	\$0	\$600,000	\$600,000
Design	\$0	\$70,000	\$0	\$0	\$0	\$0	\$0	\$0	\$0	\$70,000
Total	\$0	\$70,000	\$600,000	\$0	\$0	\$0	\$0	\$0	\$600,000	\$670,000

## **Funding**

Funding Name	Source	Status*	Prior Funding	2020		Estimated Funding							
ramo			, anding		2021	2022	2023	2024	2025	2026	6 Year Total		
STA	Local	Funded	\$0	\$70,000	\$600,000	\$0	\$0	\$0	\$0	\$0	\$600,000	\$670,000	
Total			\$0	\$70,000	\$600,000	\$0	\$0	\$0	\$0	\$0	\$600,000	\$670,000	

- Unidentified: Funding source has not yet been determined
- Identified: Funding source has been found, but not yet requested
- Applied: Grant or loan application has been submitted, or budget has been requested
- Awarded: Grant or loan has been offered but the contract has not yet been signed or budget has not yet been approved by Council
- Encumbered: Project contract has been signed and funds have been allocated to spend on the project

### Main Ave, Monroe St to Browne St

STR-2017-13

### **Executive Summary**

Pavement resurfacing, sidewalk repair/updates, curb bump-outs, storm drainage, securing vaulted sidewalks, and upgrading signals and lighting. Water lines need updates. Project will complement the Spokane Transit Central City Line. Include APS as appropriate. Candidate for Alternative Delivery.

### **Project Justification**

Pavement and utility infrastructure are aging and will need rehabilitation. Vaulted sidewalks need attention to reduce risk of failure.

This project meets the following comprehensive plan goals and/or policies:

Meets TR Goal D. Promote Economic Opportunity in supporting functionality of the CCL. Accommodates access to daily needs through a variety of transportation choices; meeting TR Goals B. Provide Transportation Choices and C. Accommodate Access to Daily Needs and Priority Destinations.

#### Location

Other Location

Main Avenue between Monroe Street and Browne Street

## **Project Status**

Active

Project number: 2017083

#### **External Factors**

Grant funds will be required to move into the construction phase.

### Maintenance

Maintenance of capital facilities, buildings and infrastructure has an impact on a Department's operating budget, and thus routine maintenance costs for new and ongoing projects are identified in the table below.

	2021	2022	2023	2024	2025	2026	Total
Expected Annual Maintenance	\$0	\$0	\$0	\$0	\$0	\$0	\$0

# Main Ave, Monroe St to Browne St

STR-2017-13

# **Spending**

Project Phase Prior 2020 Estimated Spending									Total	
	Spending		2021	2022	2023	2024	2025	2026	6 Year Total	
Construction	\$0	\$0	\$0	\$0	\$0	\$0	\$0	\$5,000,000	\$5,000,000	\$5,000,000
Design	\$0	\$0	\$0	\$0	\$0	\$0	\$250,000	\$0	\$250,000	\$250,000
Land purchase	\$0	\$0	\$0	\$0	\$0	\$0	\$80,000	\$0	\$80,000	\$80,000
Planning	\$0	\$0	\$0	\$0	\$75,000	\$0	\$0	\$0	\$75,000	\$75,000
Total	\$0	\$0	\$0	\$0	\$75,000	\$0	\$330,000	\$5,000,000	\$5,405,000	\$5,405,000

# Funding

Funding Name									Total			
Ivallie			Fullding		2021	2022	2023	2024	2025	2026	6 Year Total	
Levy	Local	Funded	\$0	\$0	\$0	\$0	\$75,000	\$0	\$110,000	\$1,600,000	\$1,785,000	\$1,785,000
STBG	Identified	Unfunded	\$0	\$0	\$0	\$0	\$0	\$0	\$110,000	\$1,700,000	\$1,810,000	\$1,810,000
TIB	Identified	Unfunded	\$0	\$0	\$0	\$0	\$0	\$0	\$110,000	\$1,700,000	\$1,810,000	\$1,810,000
Total			\$0	\$0	\$0	\$0	\$75,000	\$0	\$330,000	\$5,000,000	\$5,405,000	\$5,405,000

- Unidentified: Funding source has not yet been determined
- Identified: Funding source has been found, but not yet requested
- Applied: Grant or loan application has been submitted, or budget has been requested
- Awarded: Grant or loan has been offered but the contract has not yet been signed or budget has not yet been approved by Council
- Encumbered: Project contract has been signed and funds have been allocated to spend on the project

#### Mallon Avenue - Monroe to Howard

STR-2018-8

## **Executive Summary**

Construct full depth roadway, repair sidewalk, communication conduit and cable, signal and utility updates. Include APS as appropriate at signals.

## **Project Justification**

Roadway and utility deterioration require attention.

This project meets the following comprehensive plan goals and/or policies:

Meets TR Goals B. Provide Transportation Choices and D. Promote Economic Opportunity by incorporating better transportation choices to all users while supporting the surrounding development potential.

## Location

Other Location

Mallon Avenue between Monroe Street and Howard Street

## **Project Status**

Active

Project number: 2018088

#### **External Factors**

Time around local development projects.

### Maintenance

Maintenance of capital facilities, buildings and infrastructure has an impact on a Department's operating budget, and thus routine maintenance costs for new and ongoing projects are identified in the table below.

	2021	2022	2023	2024	2025	2026	Total
Expected Annual Maintenance	\$0	\$0	\$0	\$0	\$0	\$0	\$0

## Mallon Avenue - Monroe to Howard

STR-2018-8

# **Spending**

Project Phase	Prior Spending	2020	Estimated Spending									
	Spending		2021	2022	2023	2024	2025	2026	6 Year Total			
Construction	\$0	\$0	\$0	\$0	\$0	\$0	\$0	\$5,500,000	\$5,500,000	\$5,500,000		
Design	\$0	\$0	\$0	\$0	\$0	\$50,000	\$500,000	\$0	\$550,000	\$550,000		
Land purchase	\$0	\$0	\$0	\$0	\$0	\$0	\$75,000	\$0	\$75,000	\$75,000		
Planning	\$0	\$0	\$0	\$0	\$20,000	\$0	\$0	\$0	\$20,000	\$20,000		
Total	\$0	\$0	\$0	\$0	\$20,000	\$50,000	\$575,000	\$5,500,000	\$6,145,000	\$6,145,000		

# Funding

Funding Name	Source	Status*	Prior Funding	2020		Total						
rame			i unung		2021	2022	2023	2024	2025	2026	6 Year Total	
REET	Local	Funded	\$0	\$0	\$0	\$0	\$20,000	\$50,000	\$190,000	\$1,825,000	\$2,085,000	\$2,085,000
TIB	Identified	Unfunded	\$0	\$0	\$0	\$0	\$0	\$0	\$385,000	\$3,675,000	\$4,060,000	\$4,060,000
Total			\$0	\$0	\$0	\$0	\$20,000	\$50,000	\$575,000	\$5,500,000	\$6,145,000	\$6,145,000

- Unidentified: Funding source has not yet been determined
- Identified: Funding source has been found, but not yet requested
- Applied: Grant or loan application has been submitted, or budget has been requested
- Awarded: Grant or loan has been offered but the contract has not yet been signed or budget has not yet been approved by Council
- Encumbered: Project contract has been signed and funds have been allocated to spend on the project

## Maple Street, Riverside Ave to Pacific Ave

STR-2016-29

### **Executive Summary**

As part of Spokane Transit's Central City Line, this project will re-align some curblines and refresh the intersection of Maple and Pacific.

## **Project Justification**

The Central City Line system requires appropriate curb radii and traffic flow patterns.

This project meets the following comprehensive plan goals and/or policies:

Meets TR Goal D. Promote Economic Opportunity in supporting functionality of the CCL. Accommodates access to daily needs through a variety of transportation choices; meeting TR Goals B. Provide Transportation Choices and C. Accommodate Access to Daily Needs and Priority Destinations.

#### Location

Other Location

Maple Street between Riverside Avenue and Pacific Avenue

### **Project Status**

Active

Project number: 2016094 Design and Construction by STA as part of CCL

#### **External Factors**

Spokane Transit Authority has identified this project as part of the requisite updates for the CCL project. Funding and timing adjusted to that program.

#### Maintenance

Maintenance of capital facilities, buildings and infrastructure has an impact on a Department's operating budget, and thus routine maintenance costs for new and ongoing projects are identified in the table below.

	2021	2022	2023	2024	2025	2026	Total
Expected Annual Maintenance	\$0	\$0	\$0	\$0	\$0	\$0	\$0

# Maple Street, Riverside Ave to Pacific Ave

STR-2016-29

# **Spending**

Project Phase	Prior Spending	2020	Estimated Spending									
	Opending		2021	2022	2023	2024	2025	2026	6 Year Total			
Construction	\$0	\$0	\$720,000	\$0	\$0	\$0	\$0	\$0	\$720,000	\$720,000		
Design	\$1,055	\$58,945	\$0	\$0	\$0	\$0	\$0	\$0	\$0	\$60,000		
Total	\$1,055	\$58,945	\$720,000	\$0	\$0	\$0	\$0	\$0	\$720,000	\$780,000		

# Funding

Funding Name	Source	Status*	Prior Funding	2020		Estimated Funding							
			, and g		2021	2022	2023	2024	2025	2026	6 Year Total		
STA	Private	Unfunded	\$1,055	\$58,945	\$720,000	\$0	\$0	\$0	\$0	\$0	\$720,000	\$780,000	
Total			\$1,055	\$58,945	\$720,000	\$0	\$0	\$0	\$0	\$0	\$720,000	\$780,000	

- Unidentified: Funding source has not yet been determined
- Identified: Funding source has been found, but not yet requested
- Applied: Grant or loan application has been submitted, or budget has been requested
- Awarded: Grant or loan has been offered but the contract has not yet been signed or budget has not yet been approved by Council
- Encumbered: Project contract has been signed and funds have been allocated to spend on the project

## **Maple-Wellesley Intersection**

STR-2019-22

## **Executive Summary**

Widen the intersection to incorporate an independent right-turn lane and improve traffic flow. More storage for west-bound Thru. Include APS as appropriate. Design scheduled for 2020 with construction scheduled for 2022.

## **Project Justification**

This will improve safety for travel and reduce bottleneck congestion.

This project meets the following comprehensive plan goals and/or policies:

Meets Transportation Goal F. Enhance Public Health & Safety by improving conditions for vehicle travel on Maple Street.

#### Location

Other Location

Maple Street at Wellesley Avenue

## **Project Status**

Active

Project number: 2019107 Design in 2020 for Construction in 2021.

#### **External Factors**

## Maintenance

Maintenance of capital facilities, buildings and infrastructure has an impact on a Department's operating budget, and thus routine maintenance costs for new and ongoing projects are identified in the table below.

	2021	2022	2023	2024	2025	2026	Total
Expected Annual Maintenance	\$0	\$0	\$0	\$0	\$0	\$0	\$0

# **Maple-Wellesley Intersection**

STR-2019-22

# **Spending**

Project Phase	Prior Spending	2020	Estimated Spending									
	openang		2021	2022	2023	2024	2025	2026	6 Year Total			
Construction	\$0	\$0	\$575,700	\$100,000	\$0	\$0	\$0	\$0	\$675,700	\$675,700		
Design	\$0	\$90,000	\$13,000	\$0	\$0	\$0	\$0	\$0	\$13,000	\$103,000		
Land purchase	\$0	\$39,000	\$20,000	\$0	\$0	\$0	\$0	\$0	\$20,000	\$59,000		
Total	\$0	\$129,000	\$608,700	\$100,000	\$0	\$0	\$0	\$0	\$708,700	\$837,700		

# Funding

Funding Name	Source	Status*	Prior Funding	2020		Total						
rame			, anding		2021	2022	2023	2024	2025	2026	6 Year Total	
CMAQ	Federal	Funded	\$0	\$85,000	\$405,000	\$67,000	\$0	\$0	\$0	\$0	\$472,000	\$557,000
REET	Local	Funded	\$0	\$44,000	\$203,700	\$33,000	\$0	\$0	\$0	\$0	\$236,700	\$280,700
Total			\$0	\$129,000	\$608,700	\$100,000	\$0	\$0	\$0	\$0	\$708,700	\$837,700

- Unidentified: Funding source has not yet been determined
- Identified: Funding source has been found, but not yet requested
- Applied: Grant or loan application has been submitted, or budget has been requested
- Awarded: Grant or loan has been offered but the contract has not yet been signed or budget has not yet been approved by Council
- Encumbered: Project contract has been signed and funds have been allocated to spend on the project

#### **Minor Construction Assistance**

STR-2012-100

## **Executive Summary**

Expenditure for construction to assist in unforeseen, minor funding gaps on City related transportation projects.

## **Project Justification**

This project is intended to assist with unforeseen minor funding gaps in city related transportation projects.

This project meets the following comprehensive plan goals and/or policies:

#### Location

Other Location

Citywide

## **Project Status**

Active

Ongoing during every construction season

### **External Factors**

#### Maintenance

Maintenance of capital facilities, buildings and infrastructure has an impact on a Department's operating budget, and thus routine maintenance costs for new and ongoing projects are identified in the table below.

	2021	2022	2023	2024	2025	2026	Total
Expected Annual Maintenance	\$0	\$0	\$0	\$0	\$0	\$0	\$0

## **Minor Construction Assistance**

STR-2012-100

# **Spending**

Project Phase	Prior Spending	2020		Estimated Spending									
	openamy		2021	2022	2023	2024	2025	2026	6 Year Total				
Construction	\$0	\$40,000	\$40,000	\$40,000	\$40,000	\$40,000	\$40,000	\$40,000	\$240,000	\$280,000			
Total	\$0	\$40,000	\$40,000	\$40,000	\$40,000	\$40,000	\$40,000	\$40,000	\$240,000	\$280,000			

## **Funding**

Funding Name	Source	Status*	Prior Funding	2020		Estimated Funding							
Name			1 unung		2021	2022	2023	2024	2025	2026	6 Year Total		
REET	Local	Funded	\$0	\$40,000	\$40,000	\$40,000	\$40,000	\$40,000	\$40,000	\$40,000	\$240,000	\$280,000	
Total			\$0	\$40,000	\$40,000	\$40,000	\$40,000	\$40,000	\$40,000	\$40,000	\$240,000	\$280,000	

- Unidentified: Funding source has not yet been determined
- Identified: Funding source has been found, but not yet requested
- Applied: Grant or loan application has been submitted, or budget has been requested
- Awarded: Grant or loan has been offered but the contract has not yet been signed or budget has not yet been approved by Council
- Encumbered: Project contract has been signed and funds have been allocated to spend on the project

## Napa Street, Sprague Ave to 2nd Ave

STR-2016-28

### **Executive Summary**

Construct full depth roadway, and repair sidewalks. This project will also replace water distribution main, provide for stormwater separation, and incorporate necessary signal, lighting and conduit updates.

## **Project Justification**

This section of roadway and infrastructure is deteriorating and is need of rehabilitation.

This project meets the following comprehensive plan goals and/or policies:

Meets TR Goals C. Accommodate Access to Daily Needs and Priority Destinations and G. Maximize Public Benefits and Fiscal Responsibility With Integration by accommodating better access to daily needs while integrating utility updates into the project to maximize the public benefit.

#### Location

Other Location

Napa Street between Sprague Avenue and 2nd Avenue

### **Project Status**

Active

Project number: 2016093 Design: 2024; Construction: 2025

#### **External Factors**

Grant funds will be required to move into the construction phase.

#### Maintenance

Maintenance of capital facilities, buildings and infrastructure has an impact on a Department's operating budget, and thus routine maintenance costs for new and ongoing projects are identified in the table below.

	2021	2022	2023	2024	2025	2026	Total
Expected Annual Maintenance	\$1,800	\$1,800	\$0	\$0	\$0	\$0	\$7,200

# Napa Street, Sprague Ave to 2nd Ave

STR-2016-28

# **Spending**

Project Phase	Prior Spending	2020	Estimated Spending								
	openang		2021	2022	2023	2024	2025	2026	6 Year Total		
Construction	\$0	\$0	\$0	\$0	\$0	\$0	\$0	\$1,400,000	\$1,400,000	\$1,400,000	
Design	\$0	\$0	\$0	\$0	\$0	\$0	\$140,000	\$0	\$140,000	\$140,000	
Total	\$0	\$0	\$0	\$0	\$0	\$0	\$140,000	\$1,400,000	\$1,540,000	\$1,540,000	

## **Funding**

Funding Name	Source	Status*	Prior Funding	2020	Estimated Funding							Total
Name			1 unung		2021	2022	2023	2024	2025	2026	6 Year Total	
Grant	Unidentified	Unfunded	\$0	\$0	\$0	\$0	\$0	\$0	\$93,000	\$933,000	\$1,026,000	\$1,026,000
Levy	Local	Funded	\$0	\$0	\$0	\$0	\$0	\$0	\$47,000	\$467,000	\$514,000	\$514,000
Total			\$0	\$0	\$0	\$0	\$0	\$0	\$140,000	\$1,400,000	\$1,540,000	\$1,540,000

- Unidentified: Funding source has not yet been determined
- Identified: Funding source has been found, but not yet requested
- Applied: Grant or loan application has been submitted, or budget has been requested
- Awarded: Grant or loan has been offered but the contract has not yet been signed or budget has not yet been approved by Council
- Encumbered: Project contract has been signed and funds have been allocated to spend on the project

#### NSC - 2nd & 3rd Fiber Reroute

STR-2020-21

### **Executive Summary**

Relocate fiber along the realigned 2nd Ave and 3rd Ave from Thor to Freya including cabinets and structures as needed to support the NSC 2nd and 3rd Ave realignment project.

## **Project Justification**

This project is needed to maintain system operation during and after the realignment of 2nd and 3rd Ave for the NSC.

This project meets the following comprehensive plan goals and/or policies:

TR 2 Transportation Supporting Land Use Maintain an interconnected system of facilities that allows travel on multiple routes by multiple modes, balancing access, mobility and place-making functions with consideration and alignment with the existing and planned land use context of each corridor and

#### Location

Other Location

2nd and 3rd Ave from Thor to Freya

### **Project Status**

Active

This project is currently in the planning stages.

#### **External Factors**

Design and construction schedule of the NSC I-90 to Sprague project.

#### Maintenance

Maintenance of capital facilities, buildings and infrastructure has an impact on a Department's operating budget, and thus routine maintenance costs for new and ongoing projects are identified in the table below.

	2021	2022	2023	2024	2025	2026	Total
Expected Annual Maintenance	\$0	\$0	\$0	\$0	\$0	\$0	\$0

## NSC - 2nd & 3rd Fiber Reroute

STR-2020-21

# **Spending**

Project Phase	Prior Spending	2020	Estimated Spending								
	openang		2021	2022	2023	2024	2025	2026	6 Year Total		
Construction	\$0	\$0	\$575,000	\$0	\$0	\$0	\$0	\$0	\$575,000	\$575,000	
Design	\$0	\$50,000	\$0	\$0	\$0	\$0	\$0	\$0	\$0	\$50,000	
Planning	\$0	\$7,000	\$0	\$0	\$0	\$0	\$0	\$0	\$0	\$7,000	
Total	\$0	\$57,000	\$575,000	\$0	\$0	\$0	\$0	\$0	\$575,000	\$632,000	

# Funding

Funding Name	Source	Status*	Prior Funding	2020		Total						
Trainio			, anding		2021	2022	2023	2024	2025	2026	6 Year Total	
WSDOT	State	Funded	\$0	\$57,000	\$575,000	\$0	\$0	\$0	\$0	\$0	\$575,000	\$632,000
Total			\$0	\$57,000	\$575,000	\$0	\$0	\$0	\$0	\$0	\$575,000	\$632,000

- Unidentified: Funding source has not yet been determined
- Identified: Funding source has been found, but not yet requested
- Applied: Grant or loan application has been submitted, or budget has been requested
- Awarded: Grant or loan has been offered but the contract has not yet been signed or budget has not yet been approved by Council
- Encumbered: Project contract has been signed and funds have been allocated to spend on the project

## **NSC - Ermina & Greene Signal Changes**

STR-2020-36

### **Executive Summary**

Relocate the traffic signal pole located on the SE corner of Ermine and Greene. The current signal pole stands 30-33' tall while the future NSC structure clearance at this location is 23'. The scope of this project is to design new intersection signalization while meeting the clearance requirements

#### **Project Justification**

Current signal pole is in conflict with future NSC structure

This project meets the following comprehensive plan goals and/or policies:

TR3- Transportation Level of Service. Set and maintain transportation level of service standards that align desired growth patterns with optimal choices of transportation modes.

#### Location

Other Location

Intersection of Ermina & Greene

### **Project Status**

Active

Project is in the design phase

#### **External Factors**

WSDOT NSC River Crossing construction anticipated to start March 31, 2021

#### Maintenance

Maintenance of capital facilities, buildings and infrastructure has an impact on a Department's operating budget, and thus routine maintenance costs for new and ongoing projects are identified in the table below.

	2021	2022	2023	2024	2025	2026	Total
Expected Annual Maintenance	\$0	\$0	\$0	\$0	\$0	\$0	\$0

# **NSC - Ermina & Greene Signal Changes**

STR-2020-36

# **Spending**

Project Phase Prior 2020 Estimated Spending									Total	
	Spending		2021	2022	2023	2024	2025	2026	6 Year Total	
Construction	\$0	\$0	\$160,000	\$0	\$0	\$0	\$0	\$0	\$160,000	\$160,000
Design	\$0	\$21,500	\$0	\$0	\$0	\$0	\$0	\$0	\$0	\$21,500
Planning	\$0	\$5,000	\$0	\$0	\$0	\$0	\$0	\$0	\$0	\$5,000
Total	\$0	\$26,500	\$160,000	\$0	\$0	\$0	\$0	\$0	\$160,000	\$186,500

# Funding

Funding Name	Source	Status*	Prior Funding	2020		Total						
Trainio			, anding		2021	2022	2023	2024	2025	2026	6 Year Total	
WSDOT	State	Funded	\$0	\$26,500	\$160,000	\$0	\$0	\$0	\$0	\$0	\$160,000	\$186,500
Total			\$0	\$26,500	\$160,000	\$0	\$0	\$0	\$0	\$0	\$160,000	\$186,500

- Unidentified: Funding source has not yet been determined
- Identified: Funding source has been found, but not yet requested
- Applied: Grant or loan application has been submitted, or budget has been requested
- Awarded: Grant or loan has been offered but the contract has not yet been signed or budget has not yet been approved by Council
- Encumbered: Project contract has been signed and funds have been allocated to spend on the project

### **NSC - Ralph Street Improvements**

STR-2020-4

### **Executive Summary**

Provide design to WSDOT for rebuild of Ralph St including traffic calming treatments and roadside swales from Carlisle to Euclid and along Carlisle from Greene to Ralph.

### **Project Justification**

Ralph St will be rebuilt as a result of NSC construction. This project allows the City of Spokane to provide direction to the State prior to reconstruction

This project meets the following comprehensive plan goals and/or policies:

TR 14 Traffic Calming, Use context-sensitive traffic calming measures in neighborhoods to maintain acceptable speeds, manage cut-through traffic, and improve neighborhood safety to reduce traffic impacts and improve quality of life.

#### Location

Other Location

Ralph St, Upriver Drive to Euclid Ave

# **Project Status**

Active

This project is currently in the planning stage. Project 2020060

### **External Factors**

Final design to be completed by WSDOT NSC office as part of the NSC River Crossing project.

#### Maintenance

Maintenance of capital facilities, buildings and infrastructure has an impact on a Department's operating budget, and thus routine maintenance costs for new and ongoing projects are identified in the table below.

	2021	2022	2023	2024	2025	2026	Total
Expected Annual Maintenance	\$0	\$0	\$0	\$0	\$0	\$0	\$0

# **NSC - Ralph Street Improvements**

STR-2020-4

# **Spending**

Project Phase	Prior Spending	2020	Estimated Spending									
	openang		2021	2021 2022 2023 2024 2025 2026 6 Year Total								
Construction	\$0	\$0	\$0	\$30,000	\$0	\$0	\$0	\$0	\$30,000	\$30,000		
Design	\$0	\$190,000	\$0	\$0	\$0	\$0	\$0	\$0	\$0	\$190,000		
Planning	\$0	\$19,000	\$0	\$0	\$0	\$0	\$0	\$0	\$0	\$19,000		
Total	\$0	\$209,000	\$0	\$30,000	\$0	\$0	\$0	\$0	\$30,000	\$239,000		

# Funding

Funding Name	Source	Status*	Prior Funding	2020		Estimated Funding							
, tuillo			, anding		2021	2022	2023	2024	2025	2026	6 Year Total		
WSDOT	State	Unfunded	\$0	\$209,000	\$0	\$30,000	\$0	\$0	\$0	\$0	\$30,000	\$239,000	
Total			\$0	\$209,000	\$0	\$30,000	\$0	\$0	\$0	\$0	\$30,000	\$239,000	

- Unidentified: Funding source has not yet been determined
- Identified: Funding source has been found, but not yet requested
- Applied: Grant or loan application has been submitted, or budget has been requested
- Awarded: Grant or loan has been offered but the contract has not yet been signed or budget has not yet been approved by Council
- Encumbered: Project contract has been signed and funds have been allocated to spend on the project

### NSC - Wellesley Avenue PH 2, Haven to Market

STR-2019-6

### **Executive Summary**

Widen, realign, and re-grade Wellesley Avenue to tie into the new grades and alignment of the street as affected by the WSDOT North Spokane Corridor (NSC) project. Project includes utility adjustments and traffic signal reconstruction. Include APS as appropriate. Concrete paving as appropriate.

#### **Project Justification**

The roadway widening will facilitate the enhanced use levels with the North Spokane Corridor interchange. The elevations of the roadway will match, as necessary the adjustments taking place just east of this project for the NSC work. Design 2020 for Construction 2021

This project meets the following comprehensive plan goals and/or policies:

Meets Transportation goal G. Maximize Public Benefits and Fiscal Responsibility With Integration by integrating street work with major utility updates and by coordinating with the North Spokane Corridor project under WSDOT's purview.

#### Location

Other Location

Wellesley Avenue from Haven Street to Market Street.

#### **Project Status**

Active

Project number: 2019108 Preliminary design is underway. Project construction 2021 or 2022 and will be coordinated with WSDOT NSC work.

#### **External Factors**

NSC delivery schedule requires this work to occur within an appropriate timeframe. The expectation is to construct this project while Wellesley Ave. east of Market St. is closed for NSC construction.

#### Maintenance

Maintenance of capital facilities, buildings and infrastructure has an impact on a Department's operating budget, and thus routine maintenance costs for new and ongoing projects are identified in the table below.

	<i>,</i> ,						
	2021	2022	2023	2024	2025	2026	Total
Expected Annual Maintenance	\$0	\$0	\$0	\$0	\$0	\$0	\$0

# NSC - Wellesley Avenue PH 2, Haven to Market

STR-2019-6

# **Spending**

Project Phase	Prior Spending	2020	Estimated Spending									
	Spending		2021	2022	2023	2024	2025	2026	6 Year Total			
Construction	\$0	\$0	\$3,800,000	\$345,000	\$0	\$0	\$0	\$0	\$4,145,000	\$4,145,000		
Design	\$38,169	\$112,000	\$100,000	\$0	\$0	\$0	\$0	\$0	\$100,000	\$250,169		
Land purchase	\$0	\$25,000	\$0	\$0	\$0	\$0	\$0	\$0	\$0	\$25,000		
Total	\$38,169	\$137,000	\$3,900,000	\$345,000	\$0	\$0	\$0	\$0	\$4,245,000	\$4,420,169		

# Funding

Funding Name	Source	Status*	Prior Funding	2020	Estimated Funding							Total
Hame			, anding		2021	2022	2023	2024	2025	2026	6 Year Total	
Levy	Local	Funded	\$0	\$25,000	\$0	\$0	\$0	\$0	\$0	\$0	\$0	\$25,000
WSDOT	State	Funded	\$38,169	\$112,000	\$3,900,000	\$345,000	\$0	\$0	\$0	\$0	\$4,245,000	\$4,395,169
Total			\$38,169	\$137,000	\$3,900,000	\$345,000	\$0	\$0	\$0	\$0	\$4,245,000	\$4,420,169

- Unidentified: Funding source has not yet been determined
- Identified: Funding source has been found, but not yet requested
- Applied: Grant or loan application has been submitted, or budget has been requested
- Awarded: Grant or loan has been offered but the contract has not yet been signed or budget has not yet been approved by Council
- Encumbered: Project contract has been signed and funds have been allocated to spend on the project

### Post Street and Summit Ave Connections to Post Street Bridge

STR-2018-21

### **Executive Summary**

Adjust the street and sidewalk to fulfill the intents of the planned uses for trail and sidewalk connections to Riverfront Park and Downtown Spokane. This project is a component of the Post Street Bridge project intended to repair and replace both ends of the bridge utilized by the bridge project.

#### **Project Justification**

Recent changes to the park and bridge route pedestrian and bicycle traffic to the area, and Post Street needs to be updated to accommodate the high usage levels expected.

This project meets the following comprehensive plan goals and/or policies:

Meets TR Goals A. Promote a Sense of Place, B. Provide Transportation Choices and F. Enhance Public Health & Safety by connecting the new Post Street bridge to the park and facilitating active modes of transportation.

#### Location

Other Location

Post Street from Spokane Falls Blvd to the Post St Bridge

#### **Project Status**

Active

Project number: 2018098

#### **External Factors**

Timing will coordinate with Riverfront Park, Post Bridge, and Spokane Falls Blvd projects.

#### Maintenance

Maintenance of capital facilities, buildings and infrastructure has an impact on a Department's operating budget, and thus routine maintenance costs for new and ongoing projects are identified in the table below.

	2021	2022	2023	2024	2025	2026	Total
Expected Annual Maintenance	\$0	\$0	\$0	\$0	\$0	\$0	\$0

# Post Street and Summit Ave Connections to Post Street Bridge

STR-2018-21

# **Spending**

Project Phase	Prior Spending	2020		Estimated Spending								
	Openang		2021	2022	2023	2024	2025	2026	6 Year Total			
Construction	\$0	\$0	\$0	\$900,000	\$0	\$0	\$0	\$0	\$900,000	\$900,000		
Design	\$0	\$0	\$100,000	\$0	\$0	\$0	\$0	\$0	\$100,000	\$100,000		
Total	\$0	\$0	\$100,000	\$900,000	\$0	\$0	\$0	\$0	\$1,000,000	\$1,000,000		

# **Funding**

Funding Name	Source	Status*	Prior Funding	2020		Estimated Funding							
Trains			, anding		2021	2022	2023	2024	2025	2026	6 Year Total		
SIUE-RIVER	Local	Funded	\$0	\$0	\$100,000	\$900,000	\$0	\$0	\$0	\$0	\$1,000,000	\$1,000,000	
Total			\$0	\$0	\$100,000	\$900,000	\$0	\$0	\$0	\$0	\$1,000,000	\$1,000,000	

- Unidentified: Funding source has not yet been determined
- Identified: Funding source has been found, but not yet requested
- Applied: Grant or loan application has been submitted, or budget has been requested
- Awarded: Grant or loan has been offered but the contract has not yet been signed or budget has not yet been approved by Council
- Encumbered: Project contract has been signed and funds have been allocated to spend on the project

### Ray-Thor St, 17th Ave to Hartson Ave

STR-2015-17

### **Executive Summary**

Pavement surface rehabilitation of the arterial alignment of Ray St and Thor St between 17th and Hartson. Water main updates (17th to 11th), upgrades to ADA ramps and minor curb and sidewalk repairs are anticipated. Construction may be two phases split at 11th Avenue.

#### **Project Justification**

The purpose of this project is to reconstruct deteriorated roadway and utilities.

This project meets the following comprehensive plan goals and/or policies:

Meets TR Goals C. Accommodate Access to Daily Needs and Priority Destinations and G. Maximize Public Benefits and Fiscal Responsibility With Integration by accommodating better access to daily needs while integrating utility updates into the project to maximize the public benefit.

#### Location

Other Location

Ray St from 17th Ave to Hartson Ave

### **Project Status**

Active

Project number: 2014151

#### **External Factors**

Integrated with water utility work, and will be conducted on an appropriate schedule for the utility work.

#### Maintenance

Maintenance of capital facilities, buildings and infrastructure has an impact on a Department's operating budget, and thus routine maintenance costs for new and ongoing projects are identified in the table below.

	2021	2022	2023	2024	2025	2026	Total
Expected Annual Maintenance	\$0	\$0	\$0	\$0	\$0	\$0	\$0

# Ray-Thor St, 17th Ave to Hartson Ave

STR-2015-17

# **Spending**

Project Phase	Phase Prior 2020 Estimated Spending								Total	
	opending		2021	2022	2023	2024	2025	2026	6 Year Total	
Construction	\$0	\$0	\$0	\$1,500,000	\$0	\$0	\$0	\$0	\$1,500,000	\$1,500,000
Design	\$0	\$0	\$125,000	\$0	\$0	\$0	\$0	\$0	\$125,000	\$125,000
Total	\$0	\$0	\$125,000	\$1,500,000	\$0	\$0	\$0	\$0	\$1,625,000	\$1,625,000

# **Funding**

Funding Name	Source	Status*	Prior Funding	2020		Total						
Name			i unumg		2021	2022	2023	2024	2025	2026	6 Year Total	
Levy	Local	Funded	\$0	\$0	\$125,000	\$500,000	\$0	\$0	\$0	\$0	\$625,000	\$625,000
TIB	Identified	Unfunded	\$0	\$0	\$0	\$1,000,000	\$0	\$0	\$0	\$0	\$1,000,000	\$1,000,000
Total			\$0	\$0	\$125,000	\$1,500,000	\$0	\$0	\$0	\$0	\$1,625,000	\$1,625,000

- Unidentified: Funding source has not yet been determined
- Identified: Funding source has been found, but not yet requested
- Applied: Grant or loan application has been submitted, or budget has been requested
- Awarded: Grant or loan has been offered but the contract has not yet been signed or budget has not yet been approved by Council
- Encumbered: Project contract has been signed and funds have been allocated to spend on the project

#### Riverside Ave, Monroe St to Division St

STR-2020-29

### **Executive Summary**

Grind and overlay (Wall to Division), restripe (Monroe to Wall), pavement repair, ADA ramps, secure vaulted sidewalks at ADA ramps, bicycle markings, and upgrade signals (w/APS), limited utility replacement. Project to complement Spokane Transit's CCL and implement the Spokane Cultural Trail.

#### **Project Justification**

This section of roadway and utility infrastructure is deteriorating and is in need of rehabilitation. Vaulted sidewalks at ADA ramps are in need of attention to reduce risk of failure.

This project meets the following comprehensive plan goals and/or policies:

Meets TR Goal D. Promote Economic Opportunity in supporting functionality of the CCL. Accommodates access to daily needs through a variety of transportation choices; meeting TR Goals B. Provide Transportation Choices and C. Accommodate Access to Daily Needs and Priority Destinations.

#### Location

Other Location

Riverside Avenue between Monroe Street and Division Street

#### **Project Status**

Active

Project number: 2016120 Scoping and Design 2019-2020; Construction 2021-2022

#### **External Factors**

Grant funds will be required to move into the construction phase. This project aligns with the STA Central City Line, and will be prioritized to align with schedule for that program.

#### Maintenance

Maintenance of capital facilities, buildings and infrastructure has an impact on a Department's operating budget, and thus routine maintenance costs for new and ongoing projects are identified in the table below.

	2021	2022	2023	2024	2025	2026	Total
Expected Annual Maintenance	\$0	\$0	\$0	\$0	\$0	\$0	\$0

# **Riverside Ave, Monroe St to Division St**

STR-2020-29

# **Spending**

Project Phase	Prior Spending	2020			Total					
	Spending		2021	2022	2023	2024	2025	2026	6 Year Total	
Construction	\$0	\$0	\$8,750,000	\$2,000,000	\$0	\$0	\$0	\$0	\$10,750,000	\$10,750,000
Design	\$0	\$1,100,000	\$170,000	\$0	\$0	\$0	\$0	\$0	\$170,000	\$1,270,000
Land purchase	\$0	\$50,000	\$50,000	\$0	\$0	\$0	\$0	\$0	\$50,000	\$100,000
Planning	\$17,271	\$0	\$0	\$0	\$0	\$0	\$0	\$0	\$0	\$17,271
Total	\$17,271	\$1,150,000	\$8,970,000	\$2,000,000	\$0	\$0	\$0	\$0	\$10,970,000	\$12,137,271

# Funding

Funding Name	Source	Status*	Prior Funding	2020	0 Estimated Funding							Total
Name			1 unung		2021	2022	2023	2024	2025	2026	6 Year Total	
Levy	Local	Funded	\$17,271	\$477,700	\$3,460,000	\$765,000	\$0	\$0	\$0	\$0	\$4,225,000	\$4,719,971
STA	Federal	Funded	\$0	\$389,600	\$3,190,000	\$520,000	\$0	\$0	\$0	\$0	\$6,745,000	\$7,134,600
Total			\$17,271	\$1,150,000	\$8,970,000	\$2,000,000	\$0	\$0	\$0	\$0	\$10,970,000	\$12,137,271

- Unidentified: Funding source has not yet been determined
- Identified: Funding source has been found, but not yet requested
- Applied: Grant or loan application has been submitted, or budget has been requested
- Awarded: Grant or loan has been offered but the contract has not yet been signed or budget has not yet been approved by Council
- Encumbered: Project contract has been signed and funds have been allocated to spend on the project

### Riverside Avenue, Monroe St to Wall St

STR-2016-79

### **Executive Summary**

Construct full depth roadway, repair sidewalk, and upgrade signals (incl. APS as appropriate), conduit and lighting. Includes replacement of water line and storm system updates. Also incorporates the 'Spokane Cultural Trail'

### **Project Justification**

This section of roadway and infrastructure is deteriorating and is need of rehabilitation.

This project meets the following comprehensive plan goals and/or policies:

Meets TR Goal D. Promote Economic Opportunity in supporting functionality of the CCL. Accommodates access to daily needs through a variety of transportation choices; meeting TR Goals B. Provide Transportation Choices and C. Accommodate Access to Daily Needs and Priority Destinations.

#### Location

Other Location

Riverside Avenue between Monroe Street and Wall Street

### **Project Status**

Active

Project number: 2017087

#### **External Factors**

Grant funds will be required to move into the construction phase.

#### Maintenance

Maintenance of capital facilities, buildings and infrastructure has an impact on a Department's operating budget, and thus routine maintenance costs for new and ongoing projects are identified in the table below.

	2021	2022	2023	2024	2025	2026	Total
Expected Annual Maintenance	\$0	\$0	\$0	\$0	\$0	\$0	\$0

# Riverside Avenue, Monroe St to Wall St

STR-2016-79

# **Spending**

Project Phase	Prior Spending	2020			Total					
	Spending		2021	2022	2023	2024	2025	2026	6 Year Total	
Construction	\$0	\$0	\$0	\$0	\$0	\$0	\$4,000,000	\$3,500,000	\$7,500,000	\$7,500,000
Design	\$0	\$0	\$50,000	\$200,000	\$350,000	\$150,000	\$0	\$0	\$750,000	\$750,000
Land purchase	\$0	\$0	\$0	\$50,000	\$150,000	\$50,000	\$0	\$0	\$250,000	\$250,000
Planning	\$17,271	\$0	\$0	\$0	\$0	\$0	\$0	\$0	\$0	\$17,271
Total	\$17,271	\$0	\$50,000	\$250,000	\$500,000	\$200,000	\$4,000,000	\$3,500,000	\$8,500,000	\$8,517,271

# Funding

Funding Name	Source	Status*	Prior Funding	2020	Estimated Funding							
Ivallie			Funding		2021	2022	2023	2024	2025	2026	6 Year Total	
Grant	Unidentified	Unfunded	\$0	\$0	\$0	\$0	\$0	\$0	\$1,750,000	\$1,500,000	\$3,250,000	\$3,250,000
Levy	Local	Funded	\$17,271	\$0	\$10,000	\$40,000	\$75,000	\$25,000	\$2,250,000	\$2,000,000	\$4,400,000	\$4,417,271
STBG	Federal	Funded	\$0	\$0	\$40,000	\$210,000	\$425,000	\$175,000	\$0	\$0	\$850,000	\$850,000
Total			\$17,271	\$0	\$50,000	\$250,000	\$500,000	\$200,000	\$4,000,000	\$3,500,000	\$8,500,000	\$8,517,271

- Unidentified: Funding source has not yet been determined
- Identified: Funding source has been found, but not yet requested
- Applied: Grant or loan application has been submitted, or budget has been requested
- Awarded: Grant or loan has been offered but the contract has not yet been signed or budget has not yet been approved by Council
- Encumbered: Project contract has been signed and funds have been allocated to spend on the project

### Sherman / 5th Ave. Traffic Signal

STR-2020-24

### **Executive Summary**

Install a new traffic signal. Install new ADA ramps to current standards.

### **Project Justification**

Improve intersection capacity and mobility along the 5th Ave. and Sherman St. corridors.

This project meets the following comprehensive plan goals and/or policies:

Meets TR Goals F. Enhance Public Health & Safety by addressing intersection capacity issues.

#### Location

Other Location

Sherman St. at 5th Ave.

# **Project Status**

Active

Initiate planning in 2021, design in 2022

### **External Factors**

#### Maintenance

Maintenance of capital facilities, buildings and infrastructure has an impact on a Department's operating budget, and thus routine maintenance costs for new and ongoing projects are identified in the table below.

	2021	2022	2023	2024	2025	2026	Total
Expected Annual Maintenance	\$0	\$0	\$0	\$0	\$0	\$0	\$0

# Sherman / 5th Ave. Traffic Signal

STR-2020-24

# **Spending**

Project Phase	Prior Spending	2020			Est	imated Spe	nding			Total
	Openang		2021	2022	2023	2024	2025	2026	6 Year Total	
Construction	\$0	\$0	\$0	\$0	\$900,000	\$0	\$0	\$0	\$900,000	\$900,000
Design	\$0	\$0	\$0	\$90,000	\$0	\$0	\$0	\$0	\$90,000	\$90,000
Planning	\$0	\$0	\$10,000	\$0	\$0	\$0	\$0	\$0	\$10,000	\$10,000
Total	\$0	\$0	\$10,000	\$90,000	\$900,000	\$0	\$0	\$0	\$1,000,000	\$1,000,000

# Funding

Funding Name	Source	Status*	Prior Funding	2020		Estimated Funding						
rame			i anang		2021	2022	2023	2024	2025	2026	6 Year Total	
Impact Fee	Local	Funded	\$0	\$0	\$10,000	\$50,000	\$0	\$0	\$0	\$0	\$60,000	\$60,000
PDA	Unidentified	Unfunded	\$0	\$0	\$0	\$40,000	\$900,000	\$0	\$0	\$0	\$940,000	\$940,000
Total			\$0	\$0	\$10,000	\$90,000	\$900,000	\$0	\$0	\$0	\$1,000,000	\$1,000,000

- Unidentified: Funding source has not yet been determined
- Identified: Funding source has been found, but not yet requested
- Applied: Grant or loan application has been submitted, or budget has been requested
- Awarded: Grant or loan has been offered but the contract has not yet been signed or budget has not yet been approved by Council
- Encumbered: Project contract has been signed and funds have been allocated to spend on the project

### Spokane Falls Blvd - Post to Division

STR-2018-6

# **Executive Summary**

Construct full depth roadway, repair sidewalk, lighting, communication conduit and cable, signal and utility updates. APS signal updates as appropriate.

### **Project Justification**

Roadway and utility deterioration require attention.

This project meets the following comprehensive plan goals and/or policies:

Meets TR Goals B. Provide Transportation Choices and D. Promote Economic Opportunity by incorporating better transportation choices to all users while supporting the surrounding development potential.

### Location

Other Location

Spokane Falls Boulevard between Post Street and Division Street

#### **Project Status**

Active

Project number: 2018086

#### **External Factors**

After Riverfront Park improvements are complete.

### Maintenance

Maintenance of capital facilities, buildings and infrastructure has an impact on a Department's operating budget, and thus routine maintenance costs for new and ongoing projects are identified in the table below.

	2021	2022	2023	2024	2025	2026	Total
Expected Annual Maintenance	\$0	\$0	\$0	\$0	\$0	\$0	\$0

# **Spokane Falls Blvd – Post to Division**

STR-2018-6

# **Spending**

Project Phase	Prior Spending	2020	020 Estimated Spending							
	opending		2021	2022	2023	2024	2025	2026	6 Year Total	
Construction	\$0	\$0	\$0	\$0	\$0	\$0	\$0	\$0	\$0	\$0
Design	\$0	\$0	\$0	\$0	\$0	\$0	\$0	\$700,000	\$700,000	\$700,000
Planning	\$0	\$0	\$0	\$0	\$0	\$70,000	\$0	\$0	\$70,000	\$70,000
Total	\$0	\$0	\$0	\$0	\$0	\$70,000	\$0	\$700,000	\$770,000	\$770,000

# Funding

Funding Name	Source	Status*	Prior Funding	2020	Estimated Funding							Total
rtaino			, anding		2021	2022	2023	2024	2025	2026	6 Year Total	
Grant	Unidentified	Unfunded	\$0	\$0	\$0	\$0	\$0	\$0	\$0	\$465,000	\$465,000	\$465,000
Levy	Local	Funded	\$0	\$0	\$0	\$0	\$0	\$70,000	\$0	\$235,000	\$305,000	\$305,000
Total			\$0	\$0	\$0	\$0	\$0	\$70,000	\$0	\$700,000	\$770,000	\$770,000

- Unidentified: Funding source has not yet been determined
- Identified: Funding source has been found, but not yet requested
- Applied: Grant or loan application has been submitted, or budget has been requested
- Awarded: Grant or loan has been offered but the contract has not yet been signed or budget has not yet been approved by Council
- Encumbered: Project contract has been signed and funds have been allocated to spend on the project

### **Spokane Pavement Preservation - North**

STR-2018-5

### **Executive Summary**

Pavement rehabilitation by grind and overlay or chip seal of 6 street segments. The segments are: Wellesley - Driscoll to Milton; Sprague - Ivory to Scott; Nevada - North Foothills to Francis; Mission - Greene to Trent; Maple - Rowan to Country Homes; Ash - Rowan to Country Homes

#### **Project Justification**

Pavement maintenance project to prolong the life expectancy of these road segments.

This project meets the following comprehensive plan goals and/or policies:

Meets TR Goals A. Promote a Sense of Place and C. Accommodate Access to Daily Needs and Priority Destinations by accommodating roadway access and taking care of the assets of our community.

#### Location

Other Location

Miscellaneous street segments including Wellesley, Sprague, Nevada, Mission, Maple, and Ash

### **Project Status**

Active

Project number: 2017148 Design in 2018; Construction 2018 - 2020

#### **External Factors**

Time such that best roadways are completed last. Must be delivered under one contract, but the work can span multiple years. Sprague between Ivory and Helena also needs to be resurfaced.

#### Maintenance

Maintenance of capital facilities, buildings and infrastructure has an impact on a Department's operating budget, and thus routine maintenance costs for new and ongoing projects are identified in the table below.

	2021	2022	2023	2024	2025	2026	Total
Expected Annual Maintenance	\$0	\$0	\$0	\$0	\$0	\$0	\$0

# **Spokane Pavement Preservation - North**

STR-2018-5

# **Spending**

Project Phase	Prior Spending	2020	2020 Estimated Spending							
	openang		2021	2022	2023	2024	2025	2026	6 Year Total	
Construction	\$2,553,504	\$2,250,000	\$150,000	\$0	\$0	\$0	\$0	\$0	\$150,000	\$4,953,504
Design	\$210,812	\$0	\$0	\$0	\$0	\$0	\$0	\$0	\$0	\$210,812
Total	\$2,764,316	\$2,250,000	\$150,000	\$0	\$0	\$0	\$0	\$0	\$150,000	\$5,164,316

# **Funding**

Funding Name	Source	Status*	Prior Funding	2020	D Estimated Funding							Total
Name			runung		2021	2022	2023	2024	2025	2026	6 Year Total	
Levy	Local	Funded	\$1,000,428	\$300,000	\$20,000	\$0	\$0	\$0	\$0	\$0	\$20,000	\$1,320,428
NHS	Federal	Funded	\$1,763,888	\$1,950,000	\$130,000	\$0	\$0	\$0	\$0	\$0	\$130,000	\$3,843,888
SIII-PDA- ROW	Local	Funded	\$0	\$0	\$0	\$0	\$0	\$0	\$0	\$0	\$0	\$0
Total			\$2,764,316	\$2,250,000	\$150,000	\$0	\$0	\$0	\$0	\$0	\$150,000	\$5,164,316

- Unidentified: Funding source has not yet been determined
- Identified: Funding source has been found, but not yet requested
- Applied: Grant or loan application has been submitted, or budget has been requested
- Awarded: Grant or loan has been offered but the contract has not yet been signed or budget has not yet been approved by Council
- Encumbered: Project contract has been signed and funds have been allocated to spend on the project

### Sprague Avenue Investment Phase II - Bernard St to Scott St

STR-2016-69

### **Executive Summary**

Pavement reconstruction and maintenance. Options for extending 3-lane section to the west. Placement of streetscape, updated lighting and signals, and integrate stormwater disposal. Lane reconfiguration may facilitate sidewalk and parking improvements.

#### **Project Justification**

The purpose of this project is to improve transportation for all modes and thus promote a vibrant livable community.

This project meets the following comprehensive plan goals and/or policies:

Meets TR Goals C. Accommodate Access to Daily Needs and Priority Destinations and D. Promote Economic Opportunity by accommodating access to daily destinations while enacting the vision of the Target Investment Strategy. The Project will also integrate utility updates; TR Goal G. Maximize Public.

#### Location

Other Location

Sprague Avenue - Bernard Street to Scott Street

#### **Project Status**

Active

Project number: 2014155 Two phases of construction: Phase 2a to begin in 2019 including the section between Scott and Grant. Phase 2b reaching to Bernard to be completed in 2021.

#### **External Factors**

Possible funding through University District Revitalization Area (UDRA) revenue is under development.

#### Maintenance

Maintenance of capital facilities, buildings and infrastructure has an impact on a Department's operating budget, and thus routine maintenance costs for new and ongoing projects are identified in the table below.

	2021	2022	2023	2024	2025	2026	Total
Expected Annual Maintenance	\$0	\$0	\$0	\$0	\$0	\$0	\$0

# Sprague Avenue Investment Phase II - Bernard St to Scott St

STR-2016-69

# **Spending**

Project Phase	Prior Spending	2020	Estimated Spending							
	openang		2021	2022	2023	2024	2025	2026	6 Year Total	
Construction	\$2,744,483	\$290,000	\$3,525,000	\$500,000	\$0	\$0	\$0	\$0	\$4,025,000	\$7,059,483
Design	\$700,000	\$50,000	\$0	\$0	\$0	\$0	\$0	\$0	\$0	\$750,000
Total	\$3,444,483	\$340,000	\$3,525,000	\$500,000	\$0	\$0	\$0	\$0	\$4,025,000	\$7,809,483

# **Funding**

Funding Name	Source	Status*	Prior Funding	2020	Estimated Funding							
Name			Fullding		2021	2022	2023	2024	2025	2026	6 Year Total	
Levy	Local	Funded	\$3,004,983	\$340,000	\$25,000	\$0	\$0	\$0	\$0	\$0	\$25,000	\$3,369,983
STBG	Federal	Funded	\$439,500	\$0	\$0	\$0	\$0	\$0	\$0	\$0	\$0	\$439,500
UDRA	Local	Unfunded	\$0	\$0	\$3,500,000	\$500,000	\$0	\$0	\$0	\$0	\$4,000,000	\$4,000,000
Total			\$3,444,483	\$340,000	\$3,525,000	\$500,000	\$0	\$0	\$0	\$0	\$4,025,000	\$7,809,483

- Unidentified: Funding source has not yet been determined
- Identified: Funding source has been found, but not yet requested
- Applied: Grant or loan application has been submitted, or budget has been requested
- Awarded: Grant or loan has been offered but the contract has not yet been signed or budget has not yet been approved by Council
- Encumbered: Project contract has been signed and funds have been allocated to spend on the project

# Thor and Freya St, Hartson to Sprague Ave, Et. Al.

STR-2018-101

### **Executive Summary**

Pavement reconstruction with concrete paving, of the couplet Thor St, and Freya St between Hartson and Sprague Avenues. Water main updates, upgrades to ADA ramps and minor curb and sidewalk repairs are anticipated. Lighting and traffic signal updates to include APS as appropriate.

#### **Project Justification**

The purpose of this project is to reconstruct deteriorated roadway and utilities.

This project meets the following comprehensive plan goals and/or policies:

Meets TR Goals C. Accommodate Access to Daily Needs and Priority Destinations and G. Maximize Public Benefits and Fiscal Responsibility With Integration by accommodating better access to daily needs while integrating utility updates into the project to maximize the public benefit.

#### Location

Other Location

Thor and Freya Streets (couplet) from Hartson Ave to Sprague Ave

#### **Project Status**

Active

Project number: 2018084

#### **External Factors**

Grant funds will be required to move into construction.

#### Maintenance

Maintenance of capital facilities, buildings and infrastructure has an impact on a Department's operating budget, and thus routine maintenance costs for new and ongoing projects are identified in the table below.

	2021	2022	2023	2024	2025	2026	Total
Expected Annual Maintenance	\$0	\$0	\$0	\$0	\$0	\$0	\$0

# Thor and Freya St, Hartson to Sprague Ave, Et. Al.

STR-2018-101

# **Spending**

Project Phase Prior 2020 Estimated Spending										Total
	openang		2021	2022	2023	2024	2025	2026	6 Year Total	
Construction	\$0	\$0	\$0	\$5,450,000	\$2,785,605	\$0	\$0	\$0	\$8,235,605	\$8,235,605
Design	\$0	\$393,500	\$520,000	\$0	\$0	\$0	\$0	\$0	\$520,000	\$913,500
Land purchase	\$0	\$10,000	\$40,000	\$0	\$0	\$0	\$0	\$0	\$40,000	\$50,000
Total	\$0	\$403,500	\$560,000	\$5,450,000	\$2,785,605	\$0	\$0	\$0	\$8,795,605	\$9,199,105

# Funding

Funding Name	Source	Status*	Prior Funding	2020	0 Estimated Funding							
Name			i unumg		2021	2022	2023	2024	2025	2026	6 Year Total	
HIP	Federal	Funded	\$0	\$0	\$0	\$1,000,000	\$469,556	\$0	\$0	\$0	\$1,469,556	\$1,469,556
LEVY	Local	Funded	\$0	\$40,000	\$60,000	\$450,000	\$350,000	\$0	\$0	\$0	\$860,000	\$900,000
STBG	Federal	Funded	\$0	\$363,500	\$500,000	\$4,000,000	\$1,966,049	\$0	\$0	\$0	\$6,466,049	\$6,829,549
Total			\$0	\$403,500	\$560,000	\$5,450,000	\$2,785,605	\$0	\$0	\$0	\$8,795,605	\$9,199,105

- Unidentified: Funding source has not yet been determined
- Identified: Funding source has been found, but not yet requested
- Applied: Grant or loan application has been submitted, or budget has been requested
- Awarded: Grant or loan has been offered but the contract has not yet been signed or budget has not yet been approved by Council
- Encumbered: Project contract has been signed and funds have been allocated to spend on the project

# TJ Meenach Dr, TJ Meenach Bridge to Northwest Blvd

STR-2015-10

# **Executive Summary**

Complete a full depth roadway replacement from TJ Meenach Bridge to Northwest Blvd, including TJ Meenach Bridge on/off ramps. Improvements to sewer, water, lighting, and communication conduit included. A shared use path will be added and work will include minor ADA Ramp replacement.

#### **Project Justification**

This section of road is deteriorating and needs repair. Sewer pipe routing will be updated and improved. River access will also be improved.

This project meets the following comprehensive plan goals and/or policies:

Meets TR Goals B. Provide Transportation Choice and G. Maximize Public Benefits and Fiscal Responsibility With Integration by maximizing the opportunity of integrating utility and transportation work in a project that delivers better transportation choices at this important link between communities.

#### Location

Other Location

TJ Meenach Dr, TJ Meenach Bridge to Northwest Blvd, to include on and off ramps on/off TJ Meenach.

#### **Project Status**

Active

Project number: 2014153

### **External Factors**

Grant funds will be required to move into the construction phase. Delivery schedule will depend on construction sequencing for stormwater work.

#### Maintenance

Maintenance of capital facilities, buildings and infrastructure has an impact on a Department's operating budget, and thus routine maintenance costs for new and ongoing projects are identified in the table below.

	2021	2022	2023	2024	2025	2026	Total
Expected Annual Maintenance	\$3,000	\$3,000	\$0	\$0	\$0	\$0	\$6,000

# TJ Meenach Dr, TJ Meenach Bridge to Northwest Blvd

STR-2015-10

# **Spending**

Project Phase	Prior Spending	2020		Estimated Spending									
	Openang		2021	2021 2022 2023 2024 2025 2026 6 Year Total									
Construction	\$0	\$0	\$2,500,000	\$2,500,000	\$0	\$0	\$0	\$0	\$5,000,000	\$5,000,000			
Design	\$0	\$600,000	\$0	\$0	\$0	\$0	\$0	\$0	\$0	\$600,000			
Total	\$0	\$600,000	\$2,500,000	\$2,500,000	\$0	\$0	\$0	\$0	\$5,000,000	\$5,600,000			

# **Funding**

Funding Name	Source	Status*	Prior Funding	2020			Es	timated Fur	ding			Total
Trainio			, anding		2021	2022	2023	2024	2025	2026	6 Year Total	
Levy	Local	Funded	\$0	\$600,000	\$2,500,000	\$2,500,000	\$0	\$0	\$0	\$0	\$5,000,000	\$5,600,000
Total			\$0	\$600,000	\$2,500,000	\$2,500,000	\$0	\$0	\$0	\$0	\$5,000,000	\$5,600,000

- Unidentified: Funding source has not yet been determined
- Identified: Funding source has been found, but not yet requested
- Applied: Grant or loan application has been submitted, or budget has been requested
- Awarded: Grant or loan has been offered but the contract has not yet been signed or budget has not yet been approved by Council
- Encumbered: Project contract has been signed and funds have been allocated to spend on the project

#### Wall St, 1st Ave to Riverside Ave

STR-2017-14

### **Executive Summary**

Pavement re-surfacing, sidewalk repair/updating, curb bump-outs, securing vaulted sidewalks, and upgrading lighting. Storm facilities will be updated as needed. This project will also build upon and complement the Spokane Transit Central City Line improvements.

#### **Project Justification**

Pavement and utility infrastructure are aging and will need rehabilitation. Vaulted sidewalks need attention to reduce risk of failure.

This project meets the following comprehensive plan goals and/or policies:

Meets TR Goal D. Promote Economic Opportunity in supporting functionality of the CCL. Accommodates access to daily needs through a variety of transportation choices; meeting TR Goals B. Provide Transportation Choices and C. Accommodate Access to Daily Needs and Priority Destinations.

#### Location

Other Location

Wall Street between 1st Avenue and Main Avenue.

### **Project Status**

Active

Project number: 2017089 Project will be implemented as maintenance ahead of CCL in 2021. Full reconstruction will happen at a later time.

#### **External Factors**

Grant funds will be required to move into the construction phase. Also, STA is incorporating a portion of this project into their CCL implementation.

#### Maintenance

Maintenance of capital facilities, buildings and infrastructure has an impact on a Department's operating budget, and thus routine maintenance costs for new and ongoing projects are identified in the table below.

	<i>,</i> ,						
	2021	2022	2023	2024	2025	2026	Total
Expected Annual Maintenance	\$0	\$0	\$0	\$0	\$0	\$0	\$0

# Wall St, 1st Ave to Riverside Ave

STR-2017-14

# **Spending**

Project Phase	Prior Spending	2020		Estimated Spending									
	openang		2021	2021 2022 2023 2024 2025 2026 6 Year Total									
Construction	\$0	\$0	\$1,780,000	\$0	\$0	\$0	\$0	\$0	\$1,780,000	\$1,780,000			
Design	\$0	\$170,000	\$0	\$0	\$0	\$0	\$0	\$0	\$0	\$170,000			
Total	\$0	\$170,000	\$1,780,000	\$0	\$0	\$0	\$0	\$0	\$1,780,000	\$1,950,000			

# **Funding**

Funding Name	Source	Status*	Prior Funding	2020		Estimated Funding							
reamo			i anang		2021	2022	2023	2024	2025	2026	6 Year Total		
REET	Local	Funded	\$0	\$70,000	\$700,000	\$0	\$0	\$0	\$0	\$0	\$700,000	\$770,000	
STA	Identified	Unfunded	\$0	\$100,000	\$1,080,000	\$0	\$0	\$0	\$0	\$0	\$1,080,000	\$1,180,000	
Total			\$0	\$170,000	\$1,780,000	\$0	\$0	\$0	\$0	\$0	\$1,780,000	\$1,950,000	

- Unidentified: Funding source has not yet been determined
- Identified: Funding source has been found, but not yet requested
- Applied: Grant or loan application has been submitted, or budget has been requested
- Awarded: Grant or loan has been offered but the contract has not yet been signed or budget has not yet been approved by Council
- Encumbered: Project contract has been signed and funds have been allocated to spend on the project

### Wellesley Ave, Freya St to Havana St

STR-2018-3

# **Executive Summary**

Construction of full depth pavement, sidewalk, and bicycle infrastructure to align with present plans and future development expectations. Updates to water and stormwater utilities will take place as necessary.

### **Project Justification**

Industrial freight connection from 'The Yard' to the adjacent T-1 and Interstate truck routes.

This project meets the following comprehensive plan goals and/or policies:

Meets TR Goals B. Provide Transportation Choices and D. Promote Economic Opportunity by incorporating better transportation choices to all users while supporting the surrounding industrial development. Also promotes active transport; TR goal F. Enhance Public Health & Safety.

#### Location

Other Location

Wellesley Avenue between Freya Street and Havana Street

### **Project Status**

Active

Project number: 2018076

#### **External Factors**

NSC timing will have Wellesley Avenue closed for a 3-year period between Freya and Market.

#### Maintenance

Maintenance of capital facilities, buildings and infrastructure has an impact on a Department's operating budget, and thus routine maintenance costs for new and ongoing projects are identified in the table below.

	2021	2022	2023	2024	2025	2026	Total
Expected Annual Maintenance	\$0	\$0	\$0	\$0	\$0	\$0	\$0

# Wellesley Ave, Freya St to Havana St

STR-2018-3

# **Spending**

Project Phase	Prior Spending	2020		Estimated Spending									
	opending		2021	2022	2023	2024	2025	2026	6 Year Total				
Design	\$0	\$0	\$0	\$0	\$0	\$0	\$0	\$230,000	\$230,000	\$230,000			
Land purchase	\$0	\$0	\$0	\$0	\$0	\$0	\$0	\$100,000	\$100,000	\$100,000			
Total	\$0	\$0	\$0	\$0	\$0	\$0	\$0	\$330,000	\$330,000	\$330,000			

# **Funding**

Funding Name	Source	Status*	Prior Funding	2020		Estimated Funding							
Name			i unumg		2021	2022	2023	2024	2025	2026	6 Year Total		
FMSIB	Identified	Unfunded	\$0	\$0	\$0	\$0	\$0	\$0	\$0	\$220,000	\$220,000	\$220,000	
Levy	Local	Funded	\$0	\$0	\$0	\$0	\$0	\$0	\$0	\$110,000	\$110,000	\$110,000	
Total			\$0	\$0	\$0	\$0	\$0	\$0	\$0	\$330,000	\$330,000	\$330,000	

- Unidentified: Funding source has not yet been determined
- Identified: Funding source has been found, but not yet requested
- Applied: Grant or loan application has been submitted, or budget has been requested
- Awarded: Grant or loan has been offered but the contract has not yet been signed or budget has not yet been approved by Council
- Encumbered: Project contract has been signed and funds have been allocated to spend on the project

### Wellesley Avenue - Division to Nevada

STR-2018-11

### **Executive Summary**

Construct full depth roadway, repair sidewalk, communication conduit and cable, signal and utility updates. APS updates to signals as appropriate.

### **Project Justification**

Roadway and utility deterioration require attention.

This project meets the following comprehensive plan goals and/or policies:

Meets TR Goals B. Provide Transportation Choices and C. Accommodate Access to Daily Needs and Priority Destinations by accommodating daily access and also improving upon infrastructure for drivers and pedestrians.

### Location

Other Location

Wellesley Avenue between Division Street and Nevada Street

### **Project Status**

Active

Project number: 2018091

#### **External Factors**

### Maintenance

Maintenance of capital facilities, buildings and infrastructure has an impact on a Department's operating budget, and thus routine maintenance costs for new and ongoing projects are identified in the table below.

	2021	2022	2023	2024	2025	2026	Total
Expected Annual Maintenance	\$0	\$0	\$0	\$0	\$0	\$0	\$0

# Wellesley Avenue - Division to Nevada

STR-2018-11

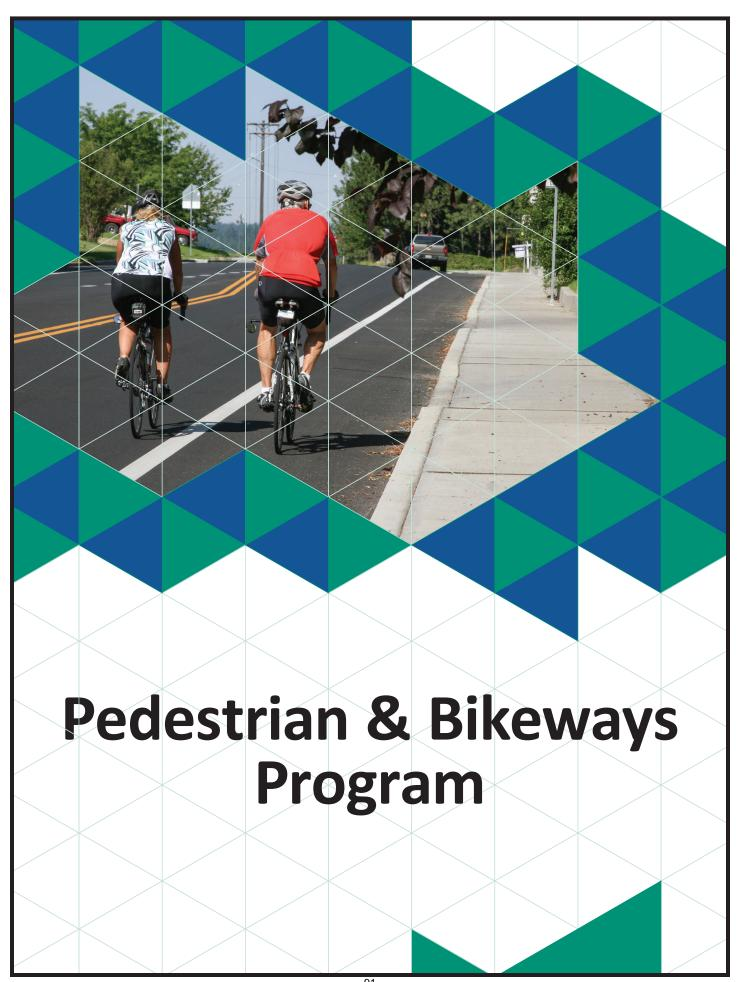
# **Spending**

Project Phase	Prior Spending	2020			Est	imated Spe	nding			Total		
	openang		2021	2021 2022 2023 2024 2025 2026 6 Year Total								
Planning	\$0	\$0	\$0	\$0	\$0	\$0	\$0	\$15,000	\$15,000	\$15,000		
Total	\$0	\$0	\$0	\$0	\$0	\$0	\$0	\$15,000	\$15,000	\$15,000		

# **Funding**

Funding Name	Source	Status*	Prior Funding	2020			Es	timated Fur	nding			Total
Name			1 unung		2021	2022	2023	2024	2025	2026	6 Year Total	
Levy	Local	Funded	\$0	\$0	\$0	\$0	\$0	\$0	\$0	\$15,000	\$15,000	\$15,000
Total			\$0	\$0	\$0	\$0	\$0	\$0	\$0	\$15,000	\$15,000	\$15,000

- Unidentified: Funding source has not yet been determined
- Identified: Funding source has been found, but not yet requested
- Applied: Grant or loan application has been submitted, or budget has been requested
- Awarded: Grant or loan has been offered but the contract has not yet been signed or budget has not yet been approved by Council
- Encumbered: Project contract has been signed and funds have been allocated to spend on the project



# **Street, Pedestrian and Bikeways** Funding Summary (in thousands of dollars)

Fund Source	2021	2022	2023	2024	2025	2026
CMAQ	\$255	\$165	\$0	\$0	\$0	\$0
Commerce	\$0	\$0	\$0	\$0	\$0	\$0
Grant	\$0	\$0	\$0	\$0	\$100	\$0
Levy	\$739	\$285	\$305	\$3,245	\$125	\$25
Parks Grant	\$0	\$0	\$0	\$300	\$2,700	\$0
PED-BIKE	\$267	\$0	\$0	\$0	\$0	\$0
PEIP	\$125	\$125	\$125	\$125	\$125	\$125
Private	\$0	\$0	\$0	\$0	\$0	\$0
RCO	\$0	\$0	\$0	\$300	\$2,700	\$0
RCO-ALEA	\$0	\$0	\$0	\$0	\$0	\$0
RCO-WWRP	\$0	\$0	\$0	\$0	\$0	\$0
Redlight	\$0	\$0	\$0	\$0	\$300	\$610
REET	\$24	\$10	\$10	\$10	\$10	\$10
SIUE-River	\$0	\$0	\$0	\$0	\$1,250	\$0
STBG-SA	\$28	\$0	\$165	\$2,675	\$475	\$145
TAP	\$66	\$0	\$0	\$0	\$0	\$0
TBD	\$34	\$0	\$0	\$0	\$0	\$0
TIB	\$365	\$0	\$0	\$0	\$0	\$0
TIB SW	\$0	\$0	\$0	\$0	\$0	\$0
Total	\$1,903	\$585	\$605	\$6,655	\$7,785	\$915

#### Street/Pedestrian and Bikeways

### Ben Burr Crossings of 2nd and 3rd Ave

STR-2019-19

# **Executive Summary**

Install HAWK signals at the Ben Burr crossings of 2nd and 3rd Avenues (the Perry St alignment).

### **Project Justification**

Safety of the trail crossing has been proven to be lacking, given the higher, uninterrupted traffic speeds of 2nd and 3rd Avenues in this vicinity.

This project meets the following comprehensive plan goals and/or policies:

Meets TR Goal F. Enhance Public Health & Safety by improving the conditions of the trail crossings of Arterial Streets.

#### Location

Other Location

Ben Burr Trail crossings of 2nd Avenue and 3rd Avenue adjacent to Perry Street.

### **Project Status**

Active

Design 2019 for Construction in 2020

Project Number: 2019106

#### **External Factors**

#### Maintenance

Maintenance of capital facilities, buildings and infrastructure has an impact on a Department's operating budget, and thus routine maintenance costs for new and ongoing projects are identified in the table below.

	2021	2022	2023	2024	2025	2026	Total
Expected Annual Maintenance	\$0	\$0	\$0	\$0	\$0	\$0	\$0

# Street/Pedestrian and Bikeways

# Ben Burr Crossings of 2nd and 3rd Ave

STR-2019-19

# **Spending**

Project Phase	Prior Spending	2020	Estimated Spending							
	Spending		2021	2022	2023	2024	2025	2026	6 Year Total	
Construction	\$0	\$748,136	\$295,000	\$0	\$0	\$0	\$0	\$0	\$295,000	\$1,043,136
Design	\$6,915	\$77,893	\$0	\$0	\$0	\$0	\$0	\$0	\$0	\$84,808
Land purchase	\$0	\$20,000	\$0	\$0	\$0	\$0	\$0	\$0	\$0	\$20,000
Total	\$6,915	\$846,029	\$295,000	\$0	\$0	\$0	\$0	\$0	\$295,000	\$1,147,944

# Funding

Funding Name	Source	Status*	Prior Funding	2020	Estimated Funding							Total
rame			, anding		2021	2022	2023	2024	2025	2026	6 Year Total	
PED-BIKE	State	Funded	\$5,684	\$760,466	\$267,000	\$0	\$0	\$0	\$0	\$0	\$267,000	\$1,033,150
STBG-SA	Federal	Funded	\$1,231	\$85,563	\$28,000	\$0	\$0	\$0	\$0	\$0	\$28,000	\$114,794
Total			\$6,915	\$846,029	\$295,000	\$0	\$0	\$0	\$0	\$0	\$295,000	\$1,147,944

- Unidentified: Funding source has not yet been determined
- Identified: Funding source has been found, but not yet requested
- Applied: Grant or loan application has been submitted, or budget has been requested
- Awarded: Grant or loan has been offered but the contract has not yet been signed or budget has not yet been approved by Council
- Encumbered: Project contract has been signed and funds have been allocated to spend on the project

#### Street/Pedestrian and Bikeways

### **Bike Route Signing and Striping**

STR-2012-63

# **Executive Summary**

Striping and conversion of signs to MUTCD standards

### **Project Justification**

Bicycle lane signing and striping standards have changed. This project is intended to bring our bicycle lanes up to MUTCD standards throughout the city.

This project meets the following comprehensive plan goals and/or policies:

Meets TR Goal B. Provide Transportation Choices by improving the bicycle network.

#### Location

Other Location

Citywide

# **Project Status**

Active

This is an ongoing project that is accomplished during every construction season as need arises.

#### **External Factors**

#### Maintenance

Maintenance of capital facilities, buildings and infrastructure has an impact on a Department's operating budget, and thus routine maintenance costs for new and ongoing projects are identified in the table below.

	2021	2022	2023	2024	2025	2026	Total
Expected Annual Maintenance	\$0	\$0	\$0	\$0	\$0	\$0	\$0

# **Bike Route Signing and Striping**

STR-2012-63

# **Spending**

Project Phase	Prior Spending	2020		Estimated Spending									
	Openang		2021	2022	2023	2024	2025	2026	6 Year Total				
Construction	\$0	\$10,000	\$10,000	\$10,000	\$10,000	\$10,000	\$10,000	\$10,000	\$60,000	\$70,000			
Total	\$0	\$10,000	\$10,000	\$10,000	\$10,000	\$10,000	\$10,000	\$10,000	\$60,000	\$70,000			

## **Funding**

Funding Name	Source	Status*	Prior Funding	2020		Estimated Funding							
Hame			1 unung		2021	2022	2023	2024	2025	2026	6 Year Total		
REET	Local	Funded	\$0	\$10,000	\$10,000	\$10,000	\$10,000	\$10,000	\$10,000	\$10,000	\$60,000	\$70,000	
Total			\$0	\$10,000	\$10,000	\$10,000	\$10,000	\$10,000	\$10,000	\$10,000	\$60,000	\$70,000	

- Unidentified: Funding source has not yet been determined
- Identified: Funding source has been found, but not yet requested
- Applied: Grant or loan application has been submitted, or budget has been requested
- Awarded: Grant or loan has been offered but the contract has not yet been signed or budget has not yet been approved by Council
- Encumbered: Project contract has been signed and funds have been allocated to spend on the project

## Centennial Trail, Mission Ave Gap Phase 2

STR-2016-77

## **Executive Summary**

This project will make a safety improvement where the Centennial Trail crosses Mission Avenue by providing grade separation. This project will implement the recommendations of the feasibility study to bridge over Mission Avenue and tunnel under the railroad tracks to the south of Mission Ave.

## **Project Justification**

This existing at-grade crossing is presently complex and risky with the volume of vehicles, bicyclists, and pedestrians and the non-intuitive nature of the crossing. The actual crossing location is often confused with the railroad tracks. Separation of pedestrian facilities from the traveled way is important to comfort and safety.

This project meets the following comprehensive plan goals and/or policies:

Meets TR Goals E. Respect natural & Community Assets and F. Enhance Public Health & Safety by improving upon the existing trail and providing safety enhancements that apply to all transportation modes.

#### Location

Other Location

Centennial Trail at Mission Ave, through Mission Park next to BNSF R/R tracks across Mission and East toward Upriver Drive

## **Project Status**

Active

Project number: 2016141 Grant applications being sought.

## **External Factors**

This project will fall after phase 1 which will install surface improvements.

#### Maintenance

Maintenance of capital facilities, buildings and infrastructure has an impact on a Department's operating budget, and thus routine maintenance costs for new and ongoing projects are identified in the table below.

	2021	2022	2023	2024	2025	2026	Total
Expected Annual Maintenance	\$0	\$0	\$0	\$0	\$0	\$0	\$0

# **Centennial Trail, Mission Ave Gap Phase 2**

STR-2016-77

# **Spending**

Project Phase	Prior Spending	2020	Estimated Spending								
	opending		2021	2022	2023	2024	2025	2026	6 Year Total		
Design	\$0	\$0	\$0	\$0	\$0	\$0	\$300,000	\$320,000	\$620,000	\$620,000	
Land purchase	\$0	\$0	\$0	\$0	\$0	\$0	\$0	\$290,000	\$290,000	\$290,000	
Total	\$0	\$0	\$0	\$0	\$0	\$0	\$300,000	\$610,000	\$910,000	\$910,000	

## **Funding**

Funding Name	Source	Status*	Prior Funding	2020		Estimated Funding						
Trainio			, anding		2021	2022	2023	2024	2025	2026	6 Year Total	
Redlight	Local	Funded	\$0	\$0	\$0	\$0	\$0	\$0	\$300,000	\$610,000	\$910,000	\$910,000
Total			\$0	\$0	\$0	\$0	\$0	\$0	\$300,000	\$610,000	\$910,000	\$910,000

- Unidentified: Funding source has not yet been determined
- Identified: Funding source has been found, but not yet requested
- Applied: Grant or loan application has been submitted, or budget has been requested
- Awarded: Grant or loan has been offered but the contract has not yet been signed or budget has not yet been approved by Council
- Encumbered: Project contract has been signed and funds have been allocated to spend on the project

## Centennial Trail-Summit Blvd Gap, Boone Ave to Pettet Drive

STR-2017-17

## **Executive Summary**

Multi-use trail to be built along the ridge adjacent to Summit Blvd and West Point Drive between Boone Ave and Pettet Drive. This is a continuation of the Centennial Trail, and should be built to that standard.

## **Project Justification**

The Centennial Trail through Spokane is the backbone of the active transportation system. There are several gaps in the trail, of which this is one. This new trail would serve to separate vehicles from active transportation modes.

This project meets the following comprehensive plan goals and/or policies:

Meets TR Goals B. Provide Transportation Choices and E. Respect natural & Community Assets by enhancing the active modes of transportation in this corridor and further investing in the Centennial Trail, a community asset.

#### Location

Other Location

West Central Spokane along Summit Boulevard

## **Project Status**

Active

Project Number: 2017080 Design to begin in 2019. Construction as early as 2020.

#### **External Factors**

Depending on the ultimate alignment and scope, there may be right-of-way elements that will affect the delivery timeframe.

#### Maintenance

Maintenance of capital facilities, buildings and infrastructure has an impact on a Department's operating budget, and thus routine maintenance costs for new and ongoing projects are identified in the table below.

	2021	2022	2023	2024	2025	2026	Total
Expected Annual Maintenance	\$0	\$0	\$0	\$0	\$0	\$0	\$0

# Centennial Trail-Summit Blvd Gap, Boone Ave to Pettet Drive

STR-2017-17

# **Spending**

Project Phase	Project Phase Prior 2020 Estimated Spending									Total
	openang		2021	2022	2023	2024	2025	2026	6 Year Total	
Construction	\$0	\$2,000,000	\$243,000	\$0	\$0	\$0	\$0	\$0	\$243,000	\$2,243,000
Design	\$135,095	\$225,000	\$0	\$0	\$0	\$0	\$0	\$0	\$0	\$360,095
Land purchase	\$0	\$75,000	\$0	\$0	\$0	\$0	\$0	\$0	\$0	\$75,000
Total	\$135,095	\$2,300,000	\$243,000	\$0	\$0	\$0	\$0	\$0	\$243,000	\$2,678,095

# Funding

Funding Name	Source	Status*	Prior Funding	2020	Estimated Funding							
Name			1 unung		2021	2022	2023	2024	2025	2026	6 Year Total	
CMAQ	Federal	Funded	\$46,073	\$1,950,000	\$210,000	\$0	\$0	\$0	\$0	\$0	\$210,000	\$2,206,073
Levy	Local	Funded	\$89,022	\$350,000	\$33,000	\$0	\$0	\$0	\$0	\$0	\$33,000	\$472,022
Total			\$135,095	\$2,300,000	\$243,000	\$0	\$0	\$0	\$0	\$0	\$243,000	\$2,678,095

- Unidentified: Funding source has not yet been determined
- Identified: Funding source has been found, but not yet requested
- Applied: Grant or loan application has been submitted, or budget has been requested
- Awarded: Grant or loan has been offered but the contract has not yet been signed or budget has not yet been approved by Council
- Encumbered: Project contract has been signed and funds have been allocated to spend on the project

## Cincinnati Greenway

STR-2016-12

## **Executive Summary**

Perform Greenway street enhancements to include new sidewalks where none exist, ADA compliance, distinctive Greenway information/directional signage, bike facilities, specific traffic signage and traffic calming elements. Also, crossing enhancements will be necessary at major intersections.

## **Project Justification**

This project will be Spokane's first Greenway street, intended to promote healthy and safe non-motorized transportation options to access a variety of key destination points. This greenway corridor was selected and prioritized by a citizen advisory committee brought together specifically for that purpose in 2012.

This project meets the following comprehensive plan goals and/or policies:

Meets TR Goals A and B by creating a sense of place that is unique to a greenway, which prioritizes active modes of transportation.

## Location

Other Location

Cincinnati Street from Spokane Falls Blvd to Euclid Ave

#### **Project Status**

Active

Project number: 2016081 Design to begin in 2018. Construction planned to begin in 2019.

#### **External Factors**

Adjacent street work on Hamilton Street will need to be sequenced carefully as both projects are scheduled to begin in 2019. This work also need to coordinate with STA's Central City Line work that will take place south of Mission Avenue.

#### Maintenance

Maintenance of capital facilities, buildings and infrastructure has an impact on a Department's operating budget, and thus routine maintenance costs for new and ongoing projects are identified in the table below.

	2021	2022	2023	2024	2025	2026	Total
Expected Annual Maintenance	\$11,500	\$11,500	\$0	\$0	\$0	\$0	\$69,000

# **Cincinnati Greenway**

STR-2016-12

# **Spending**

Project Phase	Prior Spending	2020		Estimated Spending								
	Openang		2021	2022	2023	2024	2025	2026	6 Year Total			
Construction	\$0	\$775,000	\$58,000	\$0	\$0	\$0	\$0	\$0	\$58,000	\$833,000		
Design	\$102,081	\$0	\$0	\$0	\$0	\$0	\$0	\$0	\$0	\$102,081		
Total	\$102,081	\$775,000	\$58,000	\$0	\$0	\$0	\$0	\$0	\$58,000	\$935,081		

## **Funding**

Funding Name	Source	Status*	Prior Funding	2020	Estimated Funding							
Name			runung		2021	2022	2023	2024	2025	2026	6 Year Total	
CMAQ	Federal	Funded	\$29,262	\$430,000	\$10,000	\$0	\$0	\$0	\$0	\$0	\$10,000	\$469,262
REET	Local	Funded	\$0	\$90,000	\$14,000	\$0	\$0	\$0	\$0	\$0	\$14,000	\$104,000
TBD	Local	Funded	\$72,819	\$255,000	\$34,000	\$0	\$0	\$0	\$0	\$0	\$34,000	\$361,819
Total			\$102,081	\$775,000	\$58,000	\$0	\$0	\$0	\$0	\$0	\$58,000	\$935,081

- Unidentified: Funding source has not yet been determined
- Identified: Funding source has been found, but not yet requested
- Applied: Grant or loan application has been submitted, or budget has been requested
- Awarded: Grant or loan has been offered but the contract has not yet been signed or budget has not yet been approved by Council
- Encumbered: Project contract has been signed and funds have been allocated to spend on the project

#### Fish Lake Trail - Phase 3b

STR-2012-68

## **Executive Summary**

Includes the remaining paving to reach Fish Lake as well as bridge construction over the railroads.

#### **Project Justification**

This trail will complete the gap that will provide 11 miles of trail connecting the City of Spokane and the City of Cheney. This system is identified in the Comprehensive plan as a corridor to preserve and improve.

This project meets the following comprehensive plan goals and/or policies:

Meets TR Goals B. Provide Transportation Choices and E. Respect natural & Community Assets by improving upon the trail length under ownership by the City, and opening that trail to public use, providing a transportation and recreation choice.

#### Location

Other Location

Fish Lake Trail, Queen Lucas Lake to Fish Lake

## **Project Status**

Active

Project number: 2010048 Applications for Grant funding for construction.

#### **External Factors**

Funding for phase 3b is not yet secure. Negotiations with BNSF for aerial rights for bridges will take some time.

#### Maintenance

Maintenance of capital facilities, buildings and infrastructure has an impact on a Department's operating budget, and thus routine maintenance costs for new and ongoing projects are identified in the table below.

	2021	2022	2023	2024	2025	2026	Total
Expected Annual Maintenance	\$0	\$0	\$0	\$0	\$0	\$0	\$0

## Fish Lake Trail - Phase 3b

STR-2012-68

# **Spending**

Project Phase	Prior Spending	2020			Est	imated Spe	nding			Total
	Openang		2021	2022	2023	2024	2025	2026	6 Year Total	
Construction	\$0	\$0	\$0	\$0	\$0	\$0	\$5,400,000	\$0	\$5,400,000	\$5,400,000
Design	\$0	\$0	\$0	\$0	\$0	\$350,000	\$0	\$0	\$350,000	\$350,000
Land purchase	\$0	\$0	\$0	\$0	\$0	\$250,000	\$0	\$0	\$250,000	\$250,000
Total	\$0	\$0	\$0	\$0	\$0	\$600,000	\$5,400,000	\$0	\$6,000,000	\$6,000,000

# Funding

Funding Name	Source	Status*	Prior Funding	2020		Estimated Funding						Total
ramo			, anding		2021	2022	2023	2024	2025	2026	6 Year Total	
Parks Grant	Unidentified	Unfunded	\$0	\$0	\$0	\$0	\$0	\$300,000	\$2,700,000	\$0	\$3,000,000	\$3,000,000
RCO	Identified	Unfunded	\$0	\$0	\$0	\$0	\$0	\$300,000	\$2,700,000	\$0	\$3,000,000	\$3,000,000
Total			\$0	\$0	\$0	\$0	\$0	\$600,000	\$5,400,000	\$0	\$6,000,000	\$6,000,000

- Unidentified: Funding source has not yet been determined
- Identified: Funding source has been found, but not yet requested
- Applied: Grant or loan application has been submitted, or budget has been requested
- Awarded: Grant or loan has been offered but the contract has not yet been signed or budget has not yet been approved by Council
- Encumbered: Project contract has been signed and funds have been allocated to spend on the project

#### **Fish Lake Trail to Centennial Trail Connection**

STR-2016-22

## **Executive Summary**

Design study to determine best route option for the Fish Lake trail extension to connect to the Centennial Trail at the existing Sandifur Bridge trailhead at Peoples' Park.

## **Project Justification**

Study to review various trail routes and determine best option for project design and construction. This route will complete the connection between the existing Fish Lake Trail terminus and the Centennial Trail.

This project meets the following comprehensive plan goals and/or policies:

Meets TR Goals B. Provide Transportation Choices and E. Respect natural & Community Assets by connecting regional shared-use trails to extend these backbone active transport providers and maximize the utility of these existing community assets.

#### Location

Other Location

Fish Lake Trailhead at Milton/Lindeke to Centennial Trail via Sandifur Bridge.

#### **Project Status**

Active

Project number: 2016089 Study scheduled for 2019.

## **External Factors**

#### Maintenance

Maintenance of capital facilities, buildings and infrastructure has an impact on a Department's operating budget, and thus routine maintenance costs for new and ongoing projects are identified in the table below.

	2021	2022	2023	2024	2025	2026	Total
Expected Annual Maintenance	\$0	\$0	\$0	\$0	\$0	\$0	\$0

## **Fish Lake Trail to Centennial Trail Connection**

STR-2016-22

# **Spending**

Project Phase	Prior Spending	2020			Est	imated Spe	nding			Total
	Openang		2021	2022	2023	2024	2025	2026	6 Year Total	
Design	\$0	\$0	\$90,000	\$0	\$0	\$0	\$150,000	\$0	\$240,000	\$240,000
Planning	\$0	\$150,000	\$10,000	\$0	\$0	\$0	\$0	\$0	\$10,000	\$160,000
Total	\$0	\$150,000	\$100,000	\$0	\$0	\$0	\$150,000	\$0	\$250,000	\$400,000

## **Funding**

Funding Name	Source	Status*	Prior Funding	2020	Estimated Funding							Total
Ivaille			i unung		2021	2022	2023	2024	2025	2026	6 Year Total	
Grant	Unidentified	Unfunded	\$0	\$0	\$0	\$0	\$0	\$0	\$100,000	\$0	\$100,000	\$100,000
Levy	Local	Funded	\$0	\$50,000	\$33,750	\$0	\$0	\$0	\$50,000	\$0	\$83,750	\$133,750
TAP	Federal	Funded	\$0	\$100,000	\$66,250	\$0	\$0	\$0	\$0	\$0	\$66,250	\$166,250
Total			\$0	\$150,000	\$100,000	\$0	\$0	\$0	\$150,000	\$0	\$250,000	\$400,000

- Unidentified: Funding source has not yet been determined
- Identified: Funding source has been found, but not yet requested
- Applied: Grant or loan application has been submitted, or budget has been requested
- Awarded: Grant or loan has been offered but the contract has not yet been signed or budget has not yet been approved by Council
- Encumbered: Project contract has been signed and funds have been allocated to spend on the project

#### Millwood Trail, from SCC to Felts Field

STR-2014-29

## **Executive Summary**

Study to select routing and begin design of a multi-use Path from Spokane Community College to Felts Field along the Spokane River. The trail will also coordinate with the future Children of the Sun connections to the Centennial Trail and Tuffy's Trail

#### **Project Justification**

The city is committed to connecting the trail system and provide multimodal transportation throughout the region.

This project meets the following comprehensive plan goals and/or policies:

Meets TR Goals A. Promote a Sense of Place and E. Respect natural & Community Assets by developing a trail connection between neighborhoods that this area can take pride in and adopt more fully into their transportation network.

#### Location

Other Location

From Spokane Community College to Felts Field.

#### **Project Status**

Active

Project number: 2014059 Project is in Planning phase. Applying for grant funding for construction. Project must advance to the next phase (ROW) with Local Agency Agreement by September 30, 2025.

#### **External Factors**

Study will determine feasibility option for routing the trail through Spokane Community College Campus.

#### Maintenance

Maintenance of capital facilities, buildings and infrastructure has an impact on a Department's operating budget, and thus routine maintenance costs for new and ongoing projects are identified in the table below.

	2021	2022	2023	2024	2025	2026	Total
Expected Annual Maintenance	\$0	\$0	\$0	\$0	\$0	\$0	\$0

# Millwood Trail, from SCC to Felts Field

STR-2014-29

## **Spending**

Project Phase	Prior Spending	2020			Est	imated Spe	nding			Total
	Openang		2021	2022	2023	2024	2025	2026	6 Year Total	
Design	\$0	\$0	\$0	\$0	\$0	\$100,000	\$250,000	\$170,000	\$520,000	\$520,000
Land purchase	\$0	\$0	\$0	\$0	\$0	\$0	\$300,000	\$0	\$300,000	\$300,000
Planning	\$144,340	\$0	\$0	\$0	\$0	\$0	\$0	\$0	\$0	\$144,340
Total	\$144,340	\$0	\$0	\$0	\$0	\$100,000	\$550,000	\$170,000	\$820,000	\$964,340

# Funding

Funding Name	Source	Status*	Prior Funding	2020	Estimated Funding							
Hamo			1 unung		2021	2022	2023	2024	2025	2026	6 Year Total	
CMAQ	Federal	Funded	\$117,058	\$0	\$0	\$0	\$0	\$0	\$0	\$0	\$0	\$117,058
Levy	Local	Funded	\$27,282	\$0	\$0	\$0	\$0	\$100,000	\$75,000	\$25,000	\$200,000	\$227,282
STBG-SA	Identified	Unfunded	\$0	\$0	\$0	\$0	\$0	\$0	\$475,000	\$145,000	\$620,000	\$620,000
Total			\$144,340	\$0	\$0	\$0	\$0	\$100,000	\$550,000	\$170,000	\$820,000	\$964,340

- Unidentified: Funding source has not yet been determined
- Identified: Funding source has been found, but not yet requested
- Applied: Grant or loan application has been submitted, or budget has been requested
- Awarded: Grant or loan has been offered but the contract has not yet been signed or budget has not yet been approved by Council
- Encumbered: Project contract has been signed and funds have been allocated to spend on the project

## North Gorge Trail STUDY - Post Bridge to Suspension Bridge

STR-2018-14

## **Executive Summary**

A study of the type and placement requirements to connect a trail along the north bank of the river. A look into geotechnical, structural, and environmental requirements.

## **Project Justification**

Connectivity of park and neighborhood assets is desirable.

This project meets the following comprehensive plan goals and/or policies:

Meets TR Goals A. Promote a Sense of Place, B. Provide Transportation Choices, and F. Enhance Public Health & Safety, by creating active transportation connections that the community can enjoy and take pride in while experiencing the natural assets of our City.

#### Location

Other Location

North bank of the Spokane River between the Post Bridge and the Suspension Pedestrian Bridge

## **Project Status**

Active

Project number: 2018094

#### **External Factors**

#### Maintenance

Maintenance of capital facilities, buildings and infrastructure has an impact on a Department's operating budget, and thus routine maintenance costs for new and ongoing projects are identified in the table below.

	2021	2022	2023	2024	2025	2026	Total
Expected Annual Maintenance	\$0	\$0	\$0	\$0	\$0	\$0	\$0

# North Gorge Trail STUDY - Post Bridge to Suspension Bridge

STR-2018-14

# **Spending**

Project Phase	Prior Spending	2020		Estimated Spending									
	Oponanig		2021	2022	2023	2024	2025	2026	6 Year Total				
Planning	\$0	\$0	\$0	\$150,000	\$100,000	\$0	\$0	\$0	\$250,000	\$250,000			
Total	\$0	\$0	\$0	\$150,000	\$100,000	\$0	\$0	\$0	\$250,000	\$250,000			

## **Funding**

Funding Name	Source	Status*	Prior Funding	2020		Estimated Funding							
Name			ranang		2021	2022	2023	2024	2025	2026	6 Year Total		
Levy	Local	Funded	\$0	\$0	\$0	\$150,000	\$100,000	\$0	\$0	\$0	\$250,000	\$250,000	
Total			\$0	\$0	\$0	\$150,000	\$100,000	\$0	\$0	\$0	\$250,000	\$250,000	

- Unidentified: Funding source has not yet been determined
- Identified: Funding source has been found, but not yet requested
- Applied: Grant or loan application has been submitted, or budget has been requested
- · Awarded: Grant or loan has been offered but the contract has not yet been signed or budget has not yet been approved by Council
- Encumbered: Project contract has been signed and funds have been allocated to spend on the project

## North River Dr. Sidewalk - East of Washington St.

STR-2020-26

## **Executive Summary**

## **Project Justification**

This project meets the following comprehensive plan goals and/or policies:

#### Location

Other Location

North River Dr., Washington St. to 900 feet east of Washington

## **Project Status**

Active

Project Number: 2019179

#### **External Factors**

#### Maintenance

Maintenance of capital facilities, buildings and infrastructure has an impact on a Department's operating budget, and thus routine maintenance costs for new and ongoing projects are identified in the table below.

	2021	2022	2023	2024	2025	2026	Total
Expected Annual Maintenance	\$0	\$0	\$0	\$0	\$0	\$0	\$0

# North River Dr. Sidewalk - East of Washington St.

STR-2020-26

# **Spending**

Project Phase Prior 2020 Estimated								nated Spending					
	openang		2021	2022	2023	2024	2025	2026	6 Year Total				
Construction	\$0	\$0	\$1,022,000	\$0	\$0	\$0	\$0	\$0	\$1,022,000	\$1,022,000			
Design	\$0	\$100,000	\$0	\$0	\$0	\$0	\$0	\$0	\$0	\$100,000			
Land purchase	\$0	\$25,000	\$0	\$0	\$0	\$0	\$0	\$0	\$0	\$25,000			
Total	\$0	\$125,000	\$1,022,000	\$0	\$0	\$0	\$0	\$0	\$1,022,000	\$1,147,000			

# Funding

Funding Name	Source	Status*	Prior Funding	2020	Estimated Funding							Total
reamo			, unumg		2021	2022	2023	2024	2025	2026	6 Year Total	
Levy	Local	Funded	\$0	\$89,602	\$657,398	\$0	\$0	\$0	\$0	\$0	\$657,398	\$747,000
TIB	State	Funded	\$0	\$35,398	\$364,602	\$0	\$0	\$0	\$0	\$0	\$364,602	\$400,000
Total			\$0	\$125,000	\$1,022,000	\$0	\$0	\$0	\$0	\$0	\$1,022,000	\$1,147,000

- Unidentified: Funding source has not yet been determined
- Identified: Funding source has been found, but not yet requested
- Applied: Grant or loan application has been submitted, or budget has been requested
- Awarded: Grant or loan has been offered but the contract has not yet been signed or budget has not yet been approved by Council
- Encumbered: Project contract has been signed and funds have been allocated to spend on the project

## **Parking Environment Improvement Program**

STR-2016-71

## **Executive Summary**

Improve the parking environment in the downtown core by installing street furniture, way-finding, trees, lighting and electrical, tree grates, and by placing new sidewalk or replacing poor sidewalk. This funding program will also update downtown gateways and incorporate the 'Spokane Cultural Trail'.

#### **Project Justification**

Parking revenue will improve the atmosphere of downtown. Thus inviting more use and improving the downtown core of Spokane.

This project meets the following comprehensive plan goals and/or policies:

Meets TR Goal E. Respect natural & Community Assets by developing the parking and pedestrian connection to businesses downtown.

#### Location

Other Location

Downtown Core

#### **Project Status**

Active

This program conducts downtown beautification, participates in downtown core projects to extend goals of the Parking Advisory Committee (PAC), and directly funds special projects approved by the PAC. The first project, the Maple/Ash Gateway will be constructed with a SIP loan which PEIP funds will pay back until 2023 at a rate of \$125,000 per year.

#### **External Factors**

Guidance through the Parking Advisory Committee.

#### Maintenance

Maintenance of capital facilities, buildings and infrastructure has an impact on a Department's operating budget, and thus routine maintenance costs for new and ongoing projects are identified in the table below.

	2021	2022	2023	2024	2025	2026	Total
Expected Annual Maintenance	\$0	\$0	\$0	\$0	\$0	\$0	\$0

# **Parking Environment Improvement Program**

STR-2016-71

# **Spending**

Project Phase	Project Phase Prior 2020 Estimated Spending									Total
	openang		2021	2022	2023	2024	2025	2026	6 Year Total	
Construction	\$0	\$0	\$0	\$0	\$0	\$0	\$0	\$0	\$0	\$0
Planning	\$0	\$125,000	\$125,000	\$125,000	\$125,000	\$125,000	\$125,000	\$125,000	\$750,000	\$875,000
Total	\$0	\$125,000	\$125,000	\$125,000	\$125,000	\$125,000	\$125,000	\$125,000	\$750,000	\$875,000

## **Funding**

Funding Name	Source	Status*	Prior Funding	2020		Estimated Funding							
, tuillo			, anding		2021	2022	2023	2024	2025	2026	6 Year Total		
PEIP	Local	Funded	\$0	\$125,000	\$125,000	\$125,000	\$125,000	\$125,000	\$125,000	\$125,000	\$750,000	\$875,000	
Total			\$0	\$125,000	\$125,000	\$125,000	\$125,000	\$125,000	\$125,000	\$125,000	\$750,000	\$875,000	

- Unidentified: Funding source has not yet been determined
- Identified: Funding source has been found, but not yet requested
- Applied: Grant or loan application has been submitted, or budget has been requested
- Awarded: Grant or loan has been offered but the contract has not yet been signed or budget has not yet been approved by Council
- Encumbered: Project contract has been signed and funds have been allocated to spend on the project

## South Gorge Trail Connection - Main Ave to CSO 26

STR-2018-20

## **Executive Summary**

Trail connection along the rim of the south bank of the Spokane River that continues the South Gorge Trail under the Monroe Street Bridge to connect up to the plaza atop CSO 26.

## **Project Justification**

This will fill one of the final gaps for the Spokane River Gorge loop trail.

This project meets the following comprehensive plan goals and/or policies:

Meets TR Goals A. Promote a Sense of Place, B. Provide Transportation Choices and E. Respect natural & Community Assets by connecting regional shared-use trails to expand the trail network and maximize the utility of these existing community assets.

#### Location

Other Location

North side of the Spokane Club between Main Avenue and the CSO 26 Plaza.

## **Project Status**

Active

Project number: 2018097

#### **External Factors**

An easement will be required to cross the Spokane Club property along the river bank.

#### Maintenance

Maintenance of capital facilities, buildings and infrastructure has an impact on a Department's operating budget, and thus routine maintenance costs for new and ongoing projects are identified in the table below.

	2021	2022	2023	2024	2025	2026	Total
Expected Annual Maintenance	\$0	\$0	\$0	\$0	\$0	\$0	\$0

# South Gorge Trail Connection - Main Ave to CSO 26

STR-2018-20

# **Spending**

Project Phase	Prior Spending	2020	Estimated Spending							
	Opending		2021	2022	2023	2024	2025	2026	6 Year Total	
Construction	\$0	\$0	\$0	\$0	\$0	\$0	\$1,250,000	\$0	\$1,250,000	\$1,250,000
Design	\$0	\$0	\$0	\$0	\$0	\$0	\$0	\$0	\$0	\$0
Total	\$0	\$0	\$0	\$0	\$0	\$0	\$1,250,000	\$0	\$1,250,000	\$1,250,000

## **Funding**

Funding Name	Source	Status*	Prior Funding	2020		Estimated Funding							
Trains			, anding		2021	2022	2023	2024	2025	2026	6 Year Total		
SIUE-RIVER	Local	Funded	\$0	\$0	\$0	\$0	\$0	\$0	\$1,250,000	\$0	\$1,250,000	\$1,250,000	
Total			\$0	\$0	\$0	\$0	\$0	\$0	\$1,250,000	\$0	\$1,250,000	\$1,250,000	

- Unidentified: Funding source has not yet been determined
- Identified: Funding source has been found, but not yet requested
- Applied: Grant or loan application has been submitted, or budget has been requested
- Awarded: Grant or loan has been offered but the contract has not yet been signed or budget has not yet been approved by Council
- Encumbered: Project contract has been signed and funds have been allocated to spend on the project

## **South University Gateway Bicycle E-W Linkage**

STR-2019-35

## **Executive Summary**

Implement feasible bicycle pathway connections across the Hamilton on/off ramp to reach the Downtown or the University Gateway Bridge. Implementation will depend on funding, but is tentatively scheduled for 2023.

## **Project Justification**

The University Gateway Bridge provides new opportunities for bicycle travel to safely traverse from southeast Spokane into the University District and Downtown. However, further development of the bike network reaching the bridge from the neighborhood is needed to lower the stress of traversing through this part of town.

This project meets the following comprehensive plan goals and/or policies:

Meets Transportation Goals B. Provide Transportation Choices, C. Accommodate Access to Daily Needs and Priority Destinations, and F. Enhance Public Health & Safety by finding safe and effective pathways to connect to goods and services by active modes of transportation.

#### Location

Other Location

South University District and East Sprague area from Division Street to Perry Street and 2nd Avenue to MLK JR Way.

#### **Project Status**

Active

This project will follow the results of the similarly named Feasibility Study to implement the resulting recommendations.

#### **External Factors**

With the University Gateway Bridge now open to bicycle use, travel patterns are trackable.

#### Maintenance

Maintenance of capital facilities, buildings and infrastructure has an impact on a Department's operating budget, and thus routine maintenance costs for new and ongoing projects are identified in the table below.

	2021	2022	2023	2024	2025	2026	Total
Expected Annual Maintenance	\$0	\$0	\$0	\$0	\$0	\$0	\$0

# **South University Gateway Bicycle E-W Linkage**

STR-2019-35

# **Spending**

Project Phase	Prior Spending	2020	Estimated Spending								
	Spending		2021	2021 2022 2023 2024 2025 2026 6 Year Total							
Construction	\$0	\$0	\$0	\$0	\$0	\$2,720,000	\$0	\$0	\$2,720,000	\$2,720,000	
Design	\$0	\$0	\$0	\$100,000	\$80,000	\$0	\$0	\$0	\$180,000	\$180,000	
Land purchase	\$0	\$0	\$0	\$0	\$100,000	\$0	\$0	\$0	\$100,000	\$100,000	
Total	\$0	\$0	\$0	\$100,000	\$180,000	\$2,720,000	\$0	\$0	\$3,000,000	\$3,000,000	

# Funding

Funding Name	Source	Status*	Prior Funding	2020		Total						
			, and g		2021	2022	2023	2024	2025	2026	6 Year Total	
Levy	Local	Funded	\$0	\$0	\$0	\$100,000	\$180,000	\$2,720,000	\$0	\$0	\$3,000,000	\$3,000,000
Total			\$0	\$0	\$0	\$100,000	\$180,000	\$2,720,000	\$0	\$0	\$3,000,000	\$3,000,000

- Unidentified: Funding source has not yet been determined
- Identified: Funding source has been found, but not yet requested
- Applied: Grant or loan application has been submitted, or budget has been requested
- Awarded: Grant or loan has been offered but the contract has not yet been signed or budget has not yet been approved by Council
- Encumbered: Project contract has been signed and funds have been allocated to spend on the project

## Sunset Highway Bike Path - Royal to Deer Heights - Design

STR-2016-13

## **Executive Summary**

Construct 3.2-mile ped/bike path along Sunset Hwy. Connect to a bicycle facility project at Royal St. and continue west as a shared-use path. Strategic sidewalk segments will facilitate transit stops and pedestrian street crossings. Install conduit for future use and include stormwater mitigation.

#### **Project Justification**

This project will provide a direct bicycle connection to businesses along US 2. Generators on the corridor include restaurants, hotels, a casino, a nearby university, airport and recreational activities. The project will also create a complete bike connection to downtown Spokane and the regional bike network.

This project meets the following comprehensive plan goals and/or policies:

Meets TR Goals B. Provide Transportation Choices and F. Enhance Public Health & Safety by creating a safe opportunity to use this highway corridor by foot or bike.

#### Location

Other Location

Sunset Highway between Royal Street and Deer Heights

## **Project Status**

Active

Project number: 2016087 Design 2020

#### **External Factors**

Planned construction of Capital Project on Sunset Highway within this project's limits.

#### Maintenance

Maintenance of capital facilities, buildings and infrastructure has an impact on a Department's operating budget, and thus routine maintenance costs for new and ongoing projects are identified in the table below.

	2021	2022	2023	2024	2025	2026	Total
Expected Annual Maintenance	\$0	\$0	\$0	\$0	\$0	\$0	\$0

# Sunset Highway Bike Path - Royal to Deer Heights - Design

STR-2016-13

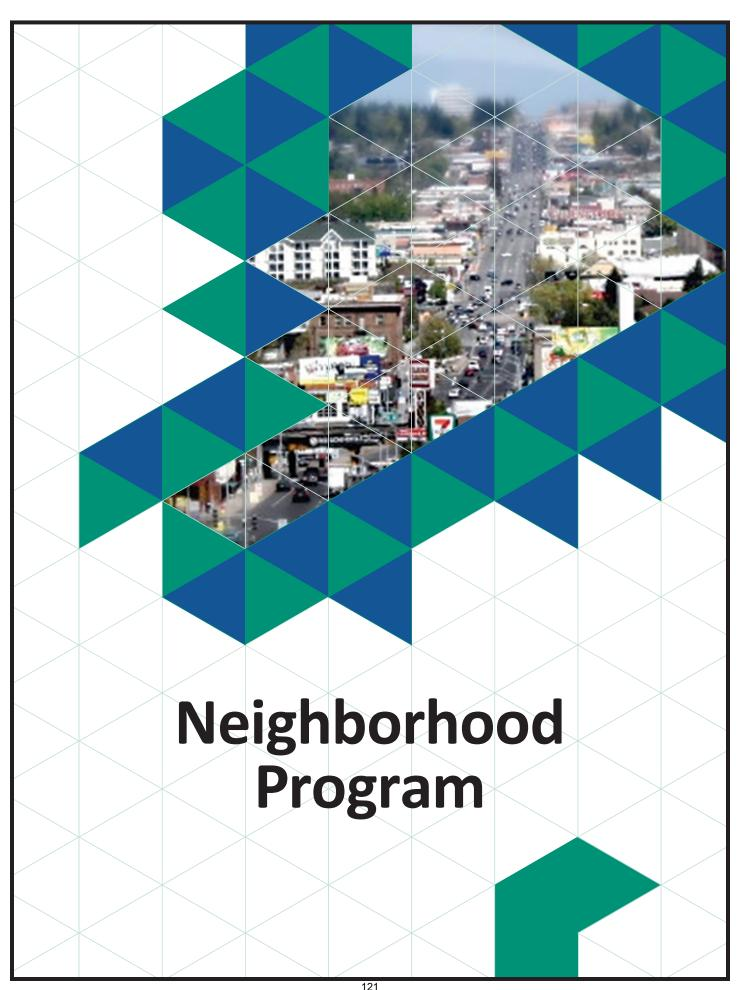
# **Spending**

Project Phase	Prior Spending	2020	Estimated Spending										
	openang		2021	2022	2023	2024	2025	2026	6 Year Total				
Construction	\$0	\$0	\$0	\$0	\$0	\$3,100,000	\$0	\$0	\$3,100,000	\$3,100,000			
Design	\$0	\$125,000	\$50,000	\$200,000	\$0	\$0	\$0	\$0	\$250,000	\$375,000			
Land purchase	\$0	\$0	\$0	\$0	\$190,000	\$0	\$0	\$0	\$190,000	\$190,000			
Total	\$0	\$125,000	\$50,000	\$200,000	\$190,000	\$3,100,000	\$0	\$0	\$3,540,000	\$3,665,000			

# Funding

Funding Source Status* Prior 2020 Estima Name Funding								timated Fun	Total			
Name			i unumg		2021	2022	2023	2024	2025	2026	6 Year Total	
CMAQ	Federal	Funded	\$0	\$100,000	\$35,000	\$165,000	\$0	\$0	\$0	\$0	\$200,000	\$300,000
Levy	Local	Funded	\$0	\$25,000	\$15,000	\$35,000	\$25,000	\$425,000	\$0	\$0	\$500,000	\$525,000
STBG-SA	Identified	Unfunded	\$0	\$0	\$0	\$0	\$165,000	\$2,675,000	\$0	\$0	\$2,840,000	\$2,840,000
Total			\$0	\$125,000	\$50,000	\$200,000	\$190,000	\$3,100,000	\$0	\$0	\$3,540,000	\$3,665,000

- Unidentified: Funding source has not yet been determined
- Identified: Funding source has been found, but not yet requested
- Applied: Grant or loan application has been submitted, or budget has been requested
- Awarded: Grant or loan has been offered but the contract has not yet been signed or budget has not yet been approved by Council
- Encumbered: Project contract has been signed and funds have been allocated to spend on the project



# **Street, Neighborhood** Funding Summary (in thousands of dollars)

Fund Source	2021	2022	2023	2024	2025	2026
Redlight	\$450	\$450	\$450	\$450	\$450	\$450
Speed Zone	\$2,000	\$2,000	\$2,000	\$2,000	\$2,000	\$2,000
Street Maintenance	\$0	\$0	\$0	\$0	\$0	\$0
Total	\$2,450	\$2,450	\$2,450	\$2,450	\$2,450	\$2,450

## **School Safety Program**

STR-2019-87

## **Executive Summary**

School safety infrastructure including crossings, signals, sidewalks, and other equipment or safety programs. Project construction will be conducted annually.

## **Project Justification**

The City holds a responsibility to provide and promote safe and effective access to schools.

This project meets the following comprehensive plan goals and/or policies:

Meets TR Goals B. Provide Transportation Choices, C. Accommodate Access to Daily Needs and Priority Destinations, and F. Enhance Public Health & Safety by providing better infrastructure for accessing schools.

#### Location

Other Location

Varies, generally located near schools.

#### **Project Status**

Active

This program is a new program that will design and install school safety infrastructure and implement safety programs on an annual basis.

## **External Factors**

The program is driven by applications for projects throughout the year. The implementation of projects will come in groupings, generally bid as projects in the springtime.

#### Maintenance

Maintenance of capital facilities, buildings and infrastructure has an impact on a Department's operating budget, and thus routine maintenance costs for new and ongoing projects are identified in the table below.

	2021	2022	2023	2024	2025	2026	Total
Expected Annual Maintenance	\$0	\$0	\$0	\$0	\$0	\$0	\$0

# **School Safety Program**

STR-2019-87

# **Spending**

Project Phase Prior 2020 Estimated Spending Spending										Total
	openang		2021	2022	2023	2024	2025	2026	6 Year Total	
Construction	\$0	\$1,900,000	\$1,900,000	\$1,900,000	\$1,900,000	\$1,900,000	\$1,900,000	\$1,900,000	\$11,400,000	\$13,300,000
Design	\$0	\$100,000	\$100,000	\$100,000	\$100,000	\$100,000	\$100,000	\$100,000	\$600,000	\$700,000
Total	\$0	\$2,000,000	\$2,000,000	\$2,000,000	\$2,000,000	\$2,000,000	\$2,000,000	\$2,000,000	\$12,000,000	\$14,000,000

## **Funding**

Funding Name	Source	Status*	Prior Funding	2020		Estimated Funding								
ranic			i anang		2021	2022	2023	2024	2025	2026	6 Year Total			
Speed Zone	Local	Funded	\$0	\$2,000,000	\$2,000,000	\$2,000,000	\$2,000,000	\$2,000,000	\$2,000,000	\$2,000,000	\$12,000,000	\$14,000,000		
Total			\$0	\$2,000,000	\$2,000,000	\$2,000,000	\$2,000,000	\$2,000,000	\$2,000,000	\$2,000,000	\$12,000,000	\$14,000,000		

- Unidentified: Funding source has not yet been determined
- Identified: Funding source has been found, but not yet requested
- Applied: Grant or loan application has been submitted, or budget has been requested
- Awarded: Grant or loan has been offered but the contract has not yet been signed or budget has not yet been approved by Council
- Encumbered: Project contract has been signed and funds have been allocated to spend on the project

## **Traffic Calming Program**

STR-2014-23

## **Executive Summary**

Program installs traffic calming measures in response to neighborhood applications for calming needs.

#### **Project Justification**

This program fulfills the red light traffic calming ordinance.

This project meets the following comprehensive plan goals and/or policies:

Meets TR Goals A. Promote a Sense of Place and F. Enhance Public Health & Safety by allowing neighborhoods to participate in the street development process by prioritizing and addressing community safety concerns.

#### Location

Other Location

Citywide

## **Project Status**

Active

This annual program is run in coordination between Office of Neighborhood Services, Integrated Capital Management, and Streets.

#### **External Factors**

Applications for use come through Neighborhood Councils and are approved by the Traffic Calming Committee.

#### Maintenance

Maintenance of capital facilities, buildings and infrastructure has an impact on a Department's operating budget, and thus routine maintenance costs for new and ongoing projects are identified in the table below.

	2021	2022	2023	2024	2025	2026	Total
Expected Annual Maintenance	\$0	\$0	\$0	\$0	\$0	\$0	\$0

# **Traffic Calming Program**

STR-2014-23

# **Spending**

Project Phase	Prior Spending	2020			Est	imated Spe	nding			Total
	Openang		2021	2022	2023	2024	2025	2026	6 Year Total	
Construction	\$0	\$400,000	\$400,000	\$400,000	\$400,000	\$400,000	\$400,000	\$400,000	\$2,400,000	\$2,800,000
Design	\$0	\$50,000	\$50,000	\$50,000	\$50,000	\$50,000	\$50,000	\$50,000	\$300,000	\$350,000
Total	\$0	\$450,000	\$450,000	\$450,000	\$450,000	\$450,000	\$450,000	\$450,000	\$2,700,000	\$3,150,000

## **Funding**

Funding Name	Source	Status*	Prior Funding	2020			Es	timated Fun	ding			Total
					2021	2022	2023	2024	2025	2026	6 Year Total	
Redlight	Local	Funded	\$0	\$450,000	\$450,000	\$450,000	\$450,000	\$450,000	\$450,000	\$450,000	\$2,700,000	\$3,150,000
Total			\$0	\$450,000	\$450,000	\$450,000	\$450,000	\$450,000	\$450,000	\$450,000	\$2,700,000	\$3,150,000

- Unidentified: Funding source has not yet been determined
- Identified: Funding source has been found, but not yet requested
- Applied: Grant or loan application has been submitted, or budget has been requested
- Awarded: Grant or loan has been offered but the contract has not yet been signed or budget has not yet been approved by Council
- Encumbered: Project contract has been signed and funds have been allocated to spend on the project

## **Unpaved Roadway Paving Program**

STR-2019-86

## **Executive Summary**

New paving of streets that are yet unpaved. The intent is to pave the roadway as cost-efficiently as possible. First year programming will begin design in the fall of 2019 for construction in 2020.

## **Project Justification**

Unpaved streets require annual maintenance to remain drivable. Pavement will significantly reduce the maintenance load, and will facilitate reliable travel for citizens.

This project meets the following comprehensive plan goals and/or policies:

Meets TR Goals B. Provide Transportation Choices; C. Accommodate Access to Daily Needs and Priority Destinations; and F. Enhance Public Health & Safety by providing infrastructure that is reliable and functional.

#### Location

Other Location

Location will vary as streets are selected in each district each year.

## **Project Status**

Active

New program based on Resolution 2018-0096 with funding from Street Maintenance budget. The project streets will be listed here as they are prioritized. District 1: Napa from Francis to Decatur; Napa from Decatur to Dalke; Lacey from Boone to Sharp; and Lacey from Desmet to Boone. District 2: Altamont from 49th to 46th; 44th Ave from Stone to Crestline

#### **External Factors**

City Council will provide initial prioritization of unpaved segments within each district. The Citizens Transportation Advisory Board (CTAB) may be tasked with prioritization. Work will be completed as budget allows.

#### Maintenance

Maintenance of capital facilities, buildings and infrastructure has an impact on a Department's operating budget, and thus routine maintenance costs for new and ongoing projects are identified in the table below.

	<i>,</i> ,						
	2021	2022	2023	2024	2025	2026	Total
Expected Annual Maintenance	\$0	\$0	\$0	\$0	\$0	\$0	\$0

# **Unpaved Roadway Paving Program**

STR-2019-86

# **Spending**

Project Phase	Prior Spending	2020	Estimated Spending									
	openang		2021	2022	2023	2024	2025	2026	6 Year Total			
Construction	\$0	\$325,000	\$35,000	\$0	\$0	\$0	\$0	\$0	\$35,000	\$360,000		
Design	\$0	\$40,000	\$0	\$0	\$0	\$0	\$0	\$0	\$0	\$40,000		
Total	\$0	\$365,000	\$35,000	\$0	\$0	\$0	\$0	\$0	\$35,000	\$400,000		

## **Funding**

Funding Name	Source	Status*	Prior Funding	2020		Estimated Funding								
Tiam's			, anding		2021	2022	2023	2024	2025	2026	6 Year Total			
Street Maintenance	Local	Funded	\$0	\$365,000	\$35,000	\$0	\$0	\$0	\$0	\$0	\$35,000	\$400,000		
Total			\$0	\$365,000	\$35,000	\$0	\$0	\$0	\$0	\$0	\$35,000	\$400,000		

- Unidentified: Funding source has not yet been determined
- Identified: Funding source has been found, but not yet requested
- Applied: Grant or loan application has been submitted, or budget has been requested
- Awarded: Grant or loan has been offered but the contract has not yet been signed or budget has not yet been approved by Council
- Encumbered: Project contract has been signed and funds have been allocated to spend on the project



# **Street, Impact Fee Projects** Funding Summary (in thousands of dollars)

Fund Source	2021	2022	2023	2024	2025	2026
CMAQ	\$1,275	\$0	\$0	\$0	\$0	\$0
Grant	\$0	\$415	\$0	\$1,500	\$0	\$2,050
Impact Fee	\$465	\$85	\$190	\$600	\$125	\$600
REET	\$360	\$0	\$0	\$0	\$0	\$0
Total	\$2,100	\$500	\$190	\$2,100	\$125	\$2,650

## Street/Impact Fee Projects

## Freya Ave. / Palouse Hwy Roundabout

STR-2020-20

## **Executive Summary**

Reconstruct the intersection as a roundabout.

## **Project Justification**

Improve intersection capacity to accommodate continued traffic growth related to development

This project meets the following comprehensive plan goals and/or policies:

This project will improve intersection capacity. Meets Transportation Goal F. Enhance Public Health & Safety by improving intersection capacity.

#### Location

Other Location

Intersection of Freya Avenue and Palouse Highway

## **Project Status**

Active

Initiate planning/design in 2021.

## **External Factors**

Need to secure additional funding for construction. Potential ROW acquisition.

#### Maintenance

Maintenance of capital facilities, buildings and infrastructure has an impact on a Department's operating budget, and thus routine maintenance costs for new and ongoing projects are identified in the table below.

	2021	2022	2023	2024	2025	2026	Total
Expected Annual Maintenance	\$0	\$0	\$0	\$0	\$0	\$0	\$0

# Freya Ave. / Palouse Hwy Roundabout

STR-2020-20

# **Spending**

Project Phase	roject Phase Prior 2020 Estimated Spending								Total	
	Spending		2021	2022	2023	2024	2025	2026	6 Year Total	
Construction	\$0	\$0	\$0	\$0	\$0	\$0	\$0	\$1,300,000	\$1,300,000	\$1,300,000
Design	\$0	\$0	\$0	\$0	\$25,000	\$25,000	\$75,000	\$0	\$125,000	\$125,000
Land purchase	\$0	\$0	\$0	\$0	\$0	\$50,000	\$0	\$0	\$50,000	\$50,000
Planning	\$0	\$0	\$25,000	\$0	\$0	\$0	\$0	\$0	\$25,000	\$25,000
Total	\$0	\$0	\$25,000	\$0	\$25,000	\$75,000	\$75,000	\$1,300,000	\$1,500,000	\$1,500,000

# Funding

Funding Name	Source	Status*	Prior Funding	2020	Estimated Funding							Total
Name			1 unung		2021	2022	2023	2024	2025	2026	6 Year Total	
Grant	Unidentified	Unfunded	\$0	\$0	\$0	\$0	\$0	\$0	\$0	\$900,000	\$900,000	\$900,000
Impact Fee	Local	Funded	\$0	\$0	\$25,000	\$0	\$25,000	\$75,000	\$75,000	\$400,000	\$600,000	\$600,000
Total			\$0	\$0	\$25,000	\$0	\$25,000	\$75,000	\$75,000	\$1,300,000	\$1,500,000	\$1,500,000

- Unidentified: Funding source has not yet been determined
- Identified: Funding source has been found, but not yet requested
- Applied: Grant or loan application has been submitted, or budget has been requested
- Awarded: Grant or loan has been offered but the contract has not yet been signed or budget has not yet been approved by Council
- Encumbered: Project contract has been signed and funds have been allocated to spend on the project

#### **Garland Pathway**

STR-2020-19

#### **Executive Summary**

Construct a shared use path on the north side of Garland Ave. from approximately Cook St. and Shaw Middle School to Market St.

#### **Project Justification**

Improve the bike & pedestrian route and infrastructure for the heavily traveled route.

This project meets the following comprehensive plan goals and/or policies:

Pedesitrian priority near Shaw Middle School. Meets TR Goal B. Provide Transportation Choices by improving the pedestrian and bicycle infrastructure.

#### Location

Other Location

Garland Ave. - Cook St. to Market St.

#### **Project Status**

Active

Planning with Spokane Schools in process.

#### **External Factors**

Securing additional funding for construction.

#### Maintenance

Maintenance of capital facilities, buildings and infrastructure has an impact on a Department's operating budget, and thus routine maintenance costs for new and ongoing projects are identified in the table below.

	2021	2022	2023	2024	2025	2026	Total
Expected Annual Maintenance	\$0	\$0	\$0	\$0	\$0	\$0	\$0

# **Garland Pathway**

STR-2020-19

# **Spending**

Project Phase	Prior Spending	2020	Estimated Spending								
	opending		2021	2022	2023	2024	2025	2026	6 Year Total		
Construction	\$0	\$0	\$0	\$450,000	\$0	\$0	\$0	\$0	\$450,000	\$450,000	
Design	\$0	\$0	\$65,000	\$0	\$0	\$0	\$0	\$0	\$65,000	\$65,000	
Total	\$0	\$0	\$65,000	\$450,000	\$0	\$0	\$0	\$0	\$515,000	\$515,000	

#### **Funding**

Funding Name	Source	Status*	Prior Funding	2020		Estimated Funding						
Name			Tunung		2021	2022	2023	2024	2025	2026	6 Year Total	
Grant	Unidentified	Unfunded	\$0	\$0	\$0	\$415,000	\$0	\$0	\$0	\$0	\$415,000	\$415,000
Impact Fee	Local	Funded	\$0	\$0	\$65,000	\$35,000	\$0	\$0	\$0	\$0	\$100,000	\$100,000
Total			\$0	\$0	\$65,000	\$450,000	\$0	\$0	\$0	\$0	\$515,000	\$515,000

- Unidentified: Funding source has not yet been determined
- Identified: Funding source has been found, but not yet requested
- Applied: Grant or loan application has been submitted, or budget has been requested
- Awarded: Grant or loan has been offered but the contract has not yet been signed or budget has not yet been approved by Council
- Encumbered: Project contract has been signed and funds have been allocated to spend on the project

#### **Hamilton St. Corridor Enhancement Project**

STR-2013-109

#### **Executive Summary**

Construct traffic signal modifications to accommodate protected or protected/permitted signal phasing for left-turn movements and to improve coordination and traffic flow. Left turn pocket channelization is also subject to change.

#### **Project Justification**

This is an impact fee project intended for congestion mitigation.

This project meets the following comprehensive plan goals and/or policies:

Meets TR Goals E. Respect natural & Community Assets and F. Enhance Public Health & Safety by enhancing the Hamilton corridor to be a stronger community asset while also improving the safety and efficiency of all travelers.

#### Location

Other Location

Hamilton St from Desmet Ave to North Foothills Drive

#### **Project Status**

Active

Project number: 2010056 Currently in design for construction start in 2019-2021.

#### **External Factors**

Actual start of construction will depend on schedules of nearby arterial street construction closures that would be compounded by closures on Hamilton. This project can be built in phases, intersection by intersection, as necessary.

#### Maintenance

Maintenance of capital facilities, buildings and infrastructure has an impact on a Department's operating budget, and thus routine maintenance costs for new and ongoing projects are identified in the table below.

	2021	2022	2023	2024	2025	2026	Total
Expected Annual Maintenance	\$0	\$0	\$0	\$0	\$0	\$0	\$0

# **Hamilton St. Corridor Enhancement Project**

STR-2013-109

# **Spending**

Project Phase	Prior Spending	2020	Estimated Spending							
	Spending		2021	2021 2022 2023 2024 2025 2026 6 Year Total						
Construction	\$0	\$2,118,000	\$2,000,000	\$0	\$0	\$0	\$0	\$0	\$2,000,000	\$4,118,000
Design	\$512,098	\$20,000	\$0	\$0	\$0	\$0	\$0	\$0	\$0	\$532,098
Land purchase	\$134	\$0	\$0	\$0	\$0	\$0	\$0	\$0	\$0	\$134
Total	\$512,232	\$2,138,000	\$2,000,000	\$0	\$0	\$0	\$0	\$0	\$2,000,000	\$4,650,232

# Funding

Funding Name	Source	Status*	Prior Funding	2020	Estimated Funding							
Name			1 unung		2021	2022	2023	2024	2025	2026	6 Year Total	
CMAQ	Federal	Funded	\$172,009	\$1,337,000	\$1,275,000	\$0	\$0	\$0	\$0	\$0	\$1,275,000	\$2,784,009
Impact Fee	Local	Funded	\$170,112	\$401,000	\$365,000	\$0	\$0	\$0	\$0	\$0	\$365,000	\$936,112
REET	Local	Funded	\$170,111	\$400,000	\$360,000	\$0	\$0	\$0	\$0	\$0	\$360,000	\$930,111
Total			\$512,232	\$2,138,000	\$2,000,000	\$0	\$0	\$0	\$0	\$0	\$2,000,000	\$4,650,232

- Unidentified: Funding source has not yet been determined
- Identified: Funding source has been found, but not yet requested
- Applied: Grant or loan application has been submitted, or budget has been requested
- Awarded: Grant or loan has been offered but the contract has not yet been signed or budget has not yet been approved by Council
- Encumbered: Project contract has been signed and funds have been allocated to spend on the project

#### Meadow Lane Rd. / US 195 Intersection

STR-2020-18

#### **Executive Summary**

Intersection improvements to address safety and capacity.

#### **Project Justification**

Intersection improvements are needed to address continued traffic growth along the US 195 corridor and anticipated growth in traffic from continued development in the Eagle Ridge area.

This project meets the following comprehensive plan goals and/or policies:

This is an transportation impact fee project intended for congestion mitigation. Meets TR Goals F. Enhance Public Health & Safety by addressing intersection capacity and safety issues.

#### Location

Other Location

US 195 at Meadow Lane Rd.

#### **Project Status**

Active

US 195 corridor study in process. Initial planning/design for this intersection planned for 2021/22.

#### **External Factors**

WSDOT coordination and concurrence required.

#### Maintenance

Maintenance of capital facilities, buildings and infrastructure has an impact on a Department's operating budget, and thus routine maintenance costs for new and ongoing projects are identified in the table below.

	2021	2022	2023	2024	2025	2026	Total
Expected Annual Maintenance	\$0	\$0	\$0	\$0	\$0	\$0	\$0

#### Meadow Lane Rd. / US 195 Intersection

STR-2020-18

# **Spending**

Project Phase	Prior Spending	Prior 2020 Estimated Spending								
	opending		2021	2022	2023	2024	2025	2026	6 Year Total	
Construction	\$0	\$0	\$0	\$0	\$0	\$1,875,000	\$0	\$0	\$1,875,000	\$1,875,000
Design	\$0	\$0	\$0	\$50,000	\$165,000	\$0	\$0	\$0	\$215,000	\$215,000
Planning	\$0	\$0	\$10,000	\$0	\$0	\$0	\$0	\$0	\$10,000	\$10,000
Total	\$0	\$0	\$10,000	\$50,000	\$165,000	\$1,875,000	\$0	\$0	\$2,100,000	\$2,100,000

# Funding

Funding Name	Source	Status*	Prior Funding	2020	Estimated Funding							Total
rame			i anang		2021	2022	2023	2024	2025	2026	6 Year Total	
Grant	Unidentified	Unfunded	\$0	\$0	\$0	\$0	\$0	\$1,500,000	\$0	\$0	\$1,500,000	\$1,500,000
Impact Fee	Local	Funded	\$0	\$0	\$10,000	\$50,000	\$165,000	\$375,000	\$0	\$0	\$600,000	\$600,000
Total			\$0	\$0	\$10,000	\$50,000	\$165,000	\$1,875,000	\$0	\$0	\$2,100,000	\$2,100,000

- Unidentified: Funding source has not yet been determined
- Identified: Funding source has been found, but not yet requested
- Applied: Grant or loan application has been submitted, or budget has been requested
- Awarded: Grant or loan has been offered but the contract has not yet been signed or budget has not yet been approved by Council
- Encumbered: Project contract has been signed and funds have been allocated to spend on the project

#### Nevada / Lincoln Rd. Intersection/Signal Improvements

STR-2020-25

#### **Executive Summary**

Modify the eastbound and westbound approaches to provide dedicated left turn lanes. Modify and replace the traffic signal system.

#### **Project Justification**

Modify the intersection to increase capacity and accommodate continued traffic growth and demand in the areas.

This project meets the following comprehensive plan goals and/or policies:

This is an impact fee project intended for congestion mitigtion.

Meets TR F. Enhance Public Health & Safety by enhancing intersection capacity and improving safety and efficiency for all travelers.

#### Location

Other Location

Lincoln Rd. at Nevada St.

#### **Project Status**

Active

Initiate design 2024.

#### **External Factors**

Ability to secure grants or outside funding will impact the timing and schedule of construction.

#### Maintenance

Maintenance of capital facilities, buildings and infrastructure has an impact on a Department's operating budget, and thus routine maintenance costs for new and ongoing projects are identified in the table below.

	2021	2022	2023	2024	2025	2026	Total
Expected Annual Maintenance	\$0	\$0	\$0	\$0	\$0	\$0	\$0

# Nevada / Lincoln Rd. Intersection/Signal Improvements

STR-2020-25

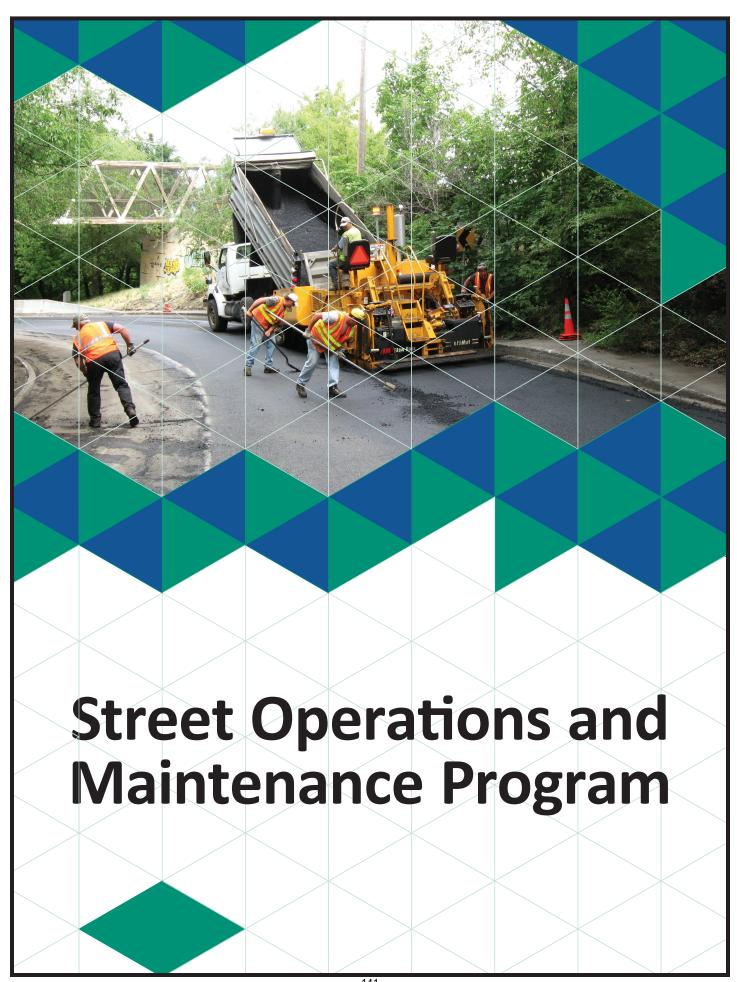
# **Spending**

Project Phase	Prior Spending	2020			Est	imated Spe	nding			Total
	Spending		2021	2022	2023	2024	2025	2026	6 Year Total	
Construction	\$0	\$0	\$0	\$0	\$0	\$0	\$0	\$1,350,000	\$1,350,000	\$1,350,000
Design	\$0	\$0	\$0	\$0	\$0	\$150,000	\$0	\$0	\$150,000	\$150,000
Land purchase	\$0	\$0	\$0	\$0	\$0	\$0	\$50,000	\$0	\$50,000	\$50,000
Total	\$0	\$0	\$0	\$0	\$0	\$150,000	\$50,000	\$1,350,000	\$1,550,000	\$1,550,000

# Funding

Funding Name	Source	Status*	Prior Funding	2020			Es	timated Fun	ding			Total
Hame			i unung		2021	2022	2023	2024	2025	2026	6 Year Total	
Grant	Unidentified	Unfunded	\$0	\$0	\$0	\$0	\$0	\$0	\$0	\$1,150,000	\$1,150,000	\$1,150,000
Impact Fee	Local	Funded	\$0	\$0	\$0	\$0	\$0	\$150,000	\$50,000	\$200,000	\$400,000	\$400,000
Total			\$0	\$0	\$0	\$0	\$0	\$150,000	\$50,000	\$1,350,000	\$1,550,000	\$1,550,000

- Unidentified: Funding source has not yet been determined
- Identified: Funding source has been found, but not yet requested
- Applied: Grant or loan application has been submitted, or budget has been requested
- Awarded: Grant or loan has been offered but the contract has not yet been signed or budget has not yet been approved by Council
- Encumbered: Project contract has been signed and funds have been allocated to spend on the project



# HOLD for Appendix A: Street Maintenance Program

# Project Index <u>Alpha</u>

Project Number	Project Name	Page No.
2020076	12th Ave Deer Heights to Flint Rd.	13
2016091	1st Ave, Maple St to Monroe St.	15
2017078	1st Ave, Monroe St to Wall St.	17
2017079	1st Ave, Wall St. to Bernard St.	19
2018087	27 <sup>th</sup> Avenue – SE Blvd to Ray	21
2016095	4th Ave, Sunset Hwy. to Maple St.	23
2018096	Aubrey L White Parkway, Downriver to Treatment Plant	25
2019106	Ben Burr Crossings of 2nd and 3rd Avenues	93
N/A	Bike Route Signing & Striping	95
2018090	Broadway Avenue – Cedar to Post	27
2016141	Centennial Trail, Mission Ave Gap Phase 2	97
2017080	Centennial Trail, Summit Blvd Gap, Boone to Pettet	99
2016081	Cincinnati Greenway, Spokane Falls Blvd to Euclid Ave	101
N/A	Freya / Palouse Hwy Roundabout	131
2010048	Fish lake Trail Phase 3b	103
2016089	Fish Lake Trail to Centennial Trail Connection	105
N/A	Flexible Arterial Maintenance Program	29
2016096	Fort George Wright Drive, Government Way to River	31
2017081	Freya Street, Garland Ave to Francis Ave	33
N/A	Garland Pathway (Cook to Market)	133
2019067	Geiger Road from Medical Lake Interchange to Grove Road Interchange	35
N/A	General Engineering - Street	37
2010056	Hamilton Street Corridor Enhancement Project	135
2018085	Hatch Rd Bridge Deck Replacement	7
2018092	Havana Street – Sprague to Broadway	39
2017170	Holland Avenue - Normandy St to Colton St	41
2017082	Howard St, Sprague Ave to Riverside Ave	43
2017083	Main Ave, Monroe St to Browne St	45
2018088	Mallon Avenue – Monroe to Howard	47
2016094	Maple St, Riverside St to Pacific St	49
2019107	Maple-Wellelsey Intersection	51

N/A	Meadow Lane Rd. / 195 J-Turns	137
2014059	Millwood Trail, from SCC to Felts Field	107
N/A	Minor Construction Assistance	53
2016093	Napa St, Sprague Ave to 2nd Ave	55
N/A	Nevada / Lincoln Intersection/Signal Improvements	137
2018094	North Gorge Trail STUDY - Post Bridge to Suspension Bridge	109
2019179	North River Dr. Sidewalk - East of Washington St.	111
2020067	NSC - 2nd & 3rd Fiber Reroute	57
2020059	NSC - Ermina & Greene Signal Changes	59
2020065	NSC - Ralph St. Improvements	61
2019108	NSC - Wellesley Avenue Phase 2, Haven to Market	63
N/A	Parking Environment Improvement Program	113
2017105	Post St Bridge Replacement	9
2018098	Post Street and Summit Ave Connections to Post Street Bridge	65
2014151	Ray-Thor 17th Ave to Hartson Ave	67
2016120	Riverside Ave, Monroe St to Division St	69
2017087	Riverside Ave, Monroe St to Wall St.	71
N/A	School Safety Program	123
N/A	Sherman / 5th Ave. Traffic Signal	73
2018097	South Gorge Trail Connection - Main Ave to CSO 26	115
N/A	South University Gateway Bicycle E-W Linkage	117
2018086	Spokane Falls Blvd – Post to Division	75
2017148	Spokane Pavement Preservation - North	77
2014155	Sprague Ave Investment Phase II - Browne to Scott	79
2016087	Sunset Highway Bike Path - Royal to Deer Heights Rd.	119
2018084	Thor and Freya St, Hartson to Sprague Ave, Et. Al.	81
2014153	TJ Meenach Dr, TJ Meenach Bridge to Northwest Blvd	83
N/A	Traffic Calming Program	125
2019173	Unpaved Roadway Paving Program	127
2017089	Wall St, 1st Ave to Main Ave	85
2018076	Wellesley Ave, Freya St to Havana St	87
2018091	Wellesley Avenue – Division to Nevada	89

# Project Index Numeric

Project Number	Project Name				
2010048	Fish lake Trail Phase 3b	•			
2010056	Hamilton Street Corridor Enhancement Project				
2014059	Millwood Trail, from SCC to Felts Field				
2014151	Ray-Thor 17th Ave to Hartson Ave				
2014153	TJ Meenach Dr, TJ Meenach Bridge to Northwest Blvd				
2014155	Sprague Ave Investment Phase II - Browne to Scott				
2016081	Cincinnati Greenway, Spokane Falls Blvd to Euclid Ave				
2016087	Sunset Highway Bike Path - Royal to Deer Heights Rd.				
2016089	Fish Lake Trail to Centennial Trail Connection				
2016091	1st Ave, Maple St to Monroe St.				
2016093	Napa St, Sprague Ave to 2nd Ave				
2016094	Maple St, Riverside St to Pacific St				
2016095	4th Ave, Sunset Hwy. to Maple St.				
016096	Fort George Wright Drive, Government Way to River				
016120	Riverside Ave, Monroe St to Division St				
016141	Centennial Trail, Mission Ave Gap Phase 2				
017078	1st Ave, Monroe St to Wall St.				
017079	1st Ave, Wall St. to Bernard St.				
017080	Centennial Trail, Summit Blvd Gap, Boone to Pettet				
017081	Freya Street, Garland Ave to Francis Ave				
2017082	Howard St, Sprague Ave to Riverside Ave				
2017083	Main Ave, Monroe St to Browne St				
2017087	Riverside Ave, Monroe St to Wall St.				
2017089	Wall St, 1st Ave to Main Ave				
2017105	Post St Bridge Replacement				
017148	Spokane Pavement Preservation - North				
017170	Holland Avenue - Normandy St to Colton St				
018076	Wellesley Ave, Freya St to Havana St				
018084	Thor and Freya St, Hartson to Sprague Ave, Et. Al.				
2018085	Hatch Rd Bridge Deck Replacement				
2018086	Spokane Falls Blvd – Post to Division				

2018087	27 <sup>th</sup> Avenue – SE Blvd to Ray	
2018088	Mallon Avenue – Monroe to Howard	
2018090	Broadway Avenue – Cedar to Post	
2018091	Wellesley Avenue – Division to Nevada	
2018092	Havana Street – Sprague to Broadway	
2018094	North Gorge Trail STUDY - Post Bridge to Suspension Bridge	
2018096	Aubrey L White Parkway, Downriver to Treatment Plant	
2018097	South Gorge Trail Connection - Main Ave to CSO 26	
2018098	Post Street and Summit Ave Connections to Post Street Bridge Geiger Road from Medical Lake Interchange to Grove Road	
2019067	Interchange	
2019106	Ben Burr Crossings of 2nd and 3rd Avenues	
2019107	Maple-Wellelsey Intersection	
2019108	NSC - Wellesley Avenue Phase 2, Haven to Market	
2019173	Unpaved Roadway Paving Program	
2019179	North River Dr. Sidewalk - East of Washington St.	
2020059	NSC - Ermina & Greene Signal Changes	
020065	NSC - Ralph St. Improvements	
020067	NSC - 2nd & 3rd Fiber Reroute	
020076	12th Ave Deer Heights to Flint Rd.	
N/A	Bike Route Signing & Striping	
N/A	Freya / Palouse Hwy Roundabout	
N/A	Flexible Arterial Maintenance Program	
N/A	Garland Pathway (Cook to Market)	
N/A	General Engineering - Street	
N/A	Meadow Lane Rd. / 195 J-Turns	
N/A	Minor Construction Assistance	
N/A	Nevada / Lincoln Intersection/Signal Improvements	
N/A	Parking Environment Improvement Program	
N/A	School Safety Program	
N/A	Sherman / 5th Ave. Traffic Signal	
N/A	South University Gateway Bicycle E-W Linkage	
N/A	Traffic Calming Program	