

Spokane Park Board

3:30 p.m. Thursday, April 11, 2024 In-person in Council Chambers, City Hall, and WebEx virtual meeting

Park Board Members

- X Bob Anderson President
- X Gerry Sperling Vice President
- X Garrett Jones Secretary
- X Nick Sumner
- X Greta Gilman
- X Sally Lodato
- X Jennifer Ogden
- X Barb Richey
- X Hannah Kitz
- X Kevin Brownlee
 - Doug Kelley (absent/excused)
- X Jonathan Bingle City Council liaison

Parks Staff

Guests

Jason Conley Jennifer Papich Fianna Dickson

Rich Lentz

Nick Hamad

Ryan Griffith Jonathan Moog

Berry Ellison

Al Vorderbrueggen

Sarah Deatrich

MINUTES

(Click **HERE** to view a video recording of the meeting.)

1. **Roll Call**: Bob Anderson

The meeting was called to order at 3:33 p.m. See above for attendance.

- 2. Additions or deletions to the agenda:
 - A. None
- 3. Public comments:
 - A. None
- 4. Consent agenda:
 - A. Administrative and committee-level items
 - 1) March 14, 2024, regular Park Board meeting minutes
 - 2) March 29, 2024, special Park Board meeting minutes
 - 3) Claims March 2024
 - Approval of the Green Area Maintenance Pilot Project Agreement with City of Spokane Public Works Al Vorderbrueggen/Carl Strong (Moved to regular Land Committee action items for additional discussion/clarification)
 - 4) Corbin Park Sport Court Renovation/Ditches Unlimited Change Order 1 (\$22.004.38 plus tax) Berry Ellison
 - 5) Washington State Grant Application/several projects (no cost) Nick Hamad
 - 6) Lilac Festival Brewfest venue rental and AXS ticket payment contract Jonathan Moog

Motion No. 1: Bob Anderson moved to approve consent agenda items #1 - #6, as presented. Jennifer Ogden seconded.

Motion passed with unanimous consent (10-0)

5. Special guests

A. None

- 6. Financial report and budget update Rich Lentz presented the March financial report and budget update.
 - A. Park Fund: The March year-to-date operating expenditures for the Park Fund are approximately \$85,000 less than the two-year budget average. Year-to-date revenues are about \$102,000 below the two-year budget average. Year-to-date revenues are exceeding expenditures nearly \$1.67 million.
 - B. Golf Fund: The March year-to-date operating expenditures for the Golf Fund are about \$257,000 less than the two-year budget average. Year-to-date revenues are above the two-year budget average approximately \$80,000. Year-to-date revenues are exceeding expenditures about \$254,000.

7. Special discussion/action items:

A. A resolution requesting City Council retain the citywide park improvement and safety levy on the August 2024 ballot – Bob Anderson

Bob read the resolution aloud and each board member provided input. All members support the resolution. Gerry Sperling believes the Parks Department and the Board have shown their commitment to keeping up Spokane parks and believes we need to move forward. Nick Sumner believes we need to invest in neighborhood parks. He feels the levy will be the best way to address budget shortfalls though he is concerned about how the economy will affect the support of the voters. Greta Gilman feels that every season we are delayed is that much time without enhanced security, and open and renovated restrooms and playgrounds. Sally Lodato is sensitive to the competing priorities that face the community, but she is concerned about the decline of neighborhood parks and feels that the sooner we can begin work on them, the sooner we can see the benefits of that work. She views parks as a happy place and believes they contribute to mental and physical well-being and socialization. Sally stated, "We cannot afford to lose momentum." Jennifer Ogden gave the example of Dutch Jake Park and the direct correlation between park renovations and public safety. She feels that fixing playground equipment and restrooms brings people back to the parks which then drives negative activity away. Barb Richey wishes to call positive attention to retaining the citywide park improvement and safety levy. She recognizes the work that has been done by the Board and Park staff and wishes to move forward to City Council. Kevin Brownlee stated that park properties and facilities are essential public infrastructure that are on par with streets, schools, and libraries. He feels it's time to acknowledge the importance of parks to community wellbeing and should be funded as such. Hannah Kitz agrees with all that has been contributed by the others. She added that there was a discussion at a recent Land Committee meeting about the unprecedented amount of vandalism and number of unhoused people in the parks and she feels people should have the opportunity to vote and have a voice in what they spend their resources on. She also feels that Expo+50 may motivate people to continue to invest in the parks. Council member Jonathan Bingle thanked everyone for their thoughts and stated City Council will be making its decision by May 3rd. He is supportive of moving forward and feels that this levy proposal is the most well thought out plan he's seen, and shows the community, in detail, what they will get should they approve the measure. He feels that parks contribute to the mental and physical health of the community and getting back outside and into nature will have a significant impact. Jonathan also stated that parks have seen a lot of disinvestments in recent years, and he feels the majority of City Council is as well. Doug Kelley is absent but expressed his support to Bob via email. Bob Anderson agrees with what has been said and

feels the levy should remain on the August ballot and the voters should be allowed to vote.

Motion No. 2: Bob Anderson moved to approve the resolution requesting City Council retain the citywide park improvement and safety levy, as read, on the August 2024 ballot. Gerry Sperling seconded.

Motion passed with unanimous consent (11-0)

8. **Committee reports**:

Urban Forestry Tree Committee: April 2, 2024 – Kevin Brownlee

A. Action items: None

The committee discussed the updated design and planting details, which are very detailed specifications on tree location and planting requirements withing Urban Forestry's domain. Engineering services will review and approve the updates, and then it will be brought to the Park Board for approval.

B. The next scheduled meeting is 4:15 p.m. April 30, 2024, in the Shadle Park Library events room, and virtually via WebEx.

Land Committee: April 3, 2024 – Greta Gilman

- A. Action items: Two of three action items were presented on the consent agenda.
 - 1) Approval of the Green Area Maintenance Pilot Project Agreement with City of Spokane Public Works Al Vorderbrueggen (Pulled from consent agenda for additional discussion/clarification)

Greta pointed out that the language in paragraph 4.1 did not reflect how Land Committee wanted it to read. Garrett read aloud the revised language agreed upon by the committee. Parks will be invoicing Public Works for work done; however, once those dollars are diminished, Parks and Public Works will work together to review whether to reallocate, reprioritize, etc.

Motion No. 3: Greta Gilman moved to approve the Green Area Maintenance Pilot Project Agreement with City of Spokane Public Works subject to the addition of revised language read aloud by Garrett Jones for the record.

Kevin Brownlee seconded.

Motion passed with unanimous consent (10-0)

Land Committee discussed the DNR Thorpe Road property in the Latah Valley which will be transferred to Parks if legislature approves. Several emails in support of the transfer were received.

The committee also had an extensive discussion about a memory garden in Manito Park. This was the second time a group has come to the committee to present their ideas and there were many members of the public in attendance in favor of the memory garden. The last time the group presented to the committee, the committee asked that they research a location within the park and answer questions about parking and access. The group is making progress, but the item is still not ready to approve. The group is working hard, and Greta expects to hear more from them. Greta also asked that the group also coordinate with Friends of Manito.

B. The next scheduled meeting is 3:30 p.m. May 1, 2024, in the Shadle Park Library events room, and virtually via WebEx.

Recreation Committee: April 3, 2024 – Sally Lodato

A. Action items: None

Prior to COVID, Recreation Committee was meeting at the various community centers with a goal of learning the unique differences of each. Jennifer Papich recently reached out to the centers to invite them to committee meetings. Sheila Geraghty from Northeast Youth Center attended the April 3rd meeting and presented and update and background on the center. The Northeast Youth Center was created in 1971 and undergone a long history of changes. They now have over 200 children, aged three to twelve, from six area schools, and will soon have 60 ECEAP students. Sally encouraged the Board to read the Recreation Committee minutes for details. On April 27th, the center will be holding a fundraising auction; details are online.

Dave Willman shared a presentation with the committee, on the history of disc golf. Disc golf goes back 100 years and is one of the fastest growing sports in the world. Downriver disc golf course, one of Spokane's four courses, has been undergoing renovations and is close to opening. Both the disc golf community and Parks staff have requested the name be changed for a number of reasons, including the confusion with Downriver Golf Course and a fresh name for the fresh renovation. A survey went sent out with possible name choices including Ponderosa Pines, Whitewater, Soaring Eagle, Hawks Ridge, and Ponds. Of the 728 respondents, Whitewater Disc Golf Course was the clear favorite. The neighborhood council has approved the name change. The name "Downriver Park corridor" will not change. Sally gave kudos to Ryan Griffith for his long hours of hard work with Dave Willman on this. This will be coming in front of the Park Board, likely in May.

B. April recreation update – Jennifer Papich

March had 231 sessions/programs, 171 athletic teams and 3,618 participants signed up. Volleyball continues to be a favorite with 11 more teams this year over last. Adult flag football decreased slightly. Outdoor recreation also decreased slightly, largely due to the lack of snow, whereas Corbin Arts Center saw an increase of 122 participants and \$10,000 more in revenue than Q1 2023. The wellness programs appear to have less participation; however, some numbers were not in. When these numbers are incorporated, the participation is higher than last year. TRS exploded over the winter with 258 more participants over 2023, and field allocations are down from 2023, which is most likely due to the timing.

Spring/Summer highlights include an increase of 16 volleyball teams; the outdoor program has rejuvenated their activity guide descriptions to be more attractive; 100 people have already accepted summer job offers through aquatics; most of the new ArtSci Summer Camp at Finch Arboretum are already full.

C. The next scheduled meeting is 5:15 p.m. May 1, 2024, in the Shadle Park Library events room, and virtually via WebEx.

Riverfront Park Committee: April 8, 2024 – Gerry Sperling A. Action items: The action item was presented on the consent agenda.

The committee discussed the background for setting up licensing for use of Riverfront Park.

Post Street improvements will be ready in time for Expo.

The group discussed the Stepwell and the intent of Riverfront Park which is to display art

pieces so that they are pleasant to observe. Jon Moog has been working with his team and the Stepwell will represent us well for the upcoming Expo+50 celebration.

Jon gave the March operations report.

B. The next scheduled meeting is 4:00 p.m. May 6, 2024, Pavilion conference room, Riverfront Park, and virtually via WebEx.

Golf Committee: The April 9, 2024, meeting was canceled. – Nick Sumner

A. Action items: None

B. The next scheduled meeting is 8:00 a.m. May 7, 2024, in the Shadle Park Library events room, and virtually via WebEx.

Finance Committee: April 9, 2024 – Bob Anderson

A. Action items: None

Rich Lentz presented a five-year Parks and Recreation financial forecast which displayed the continuing trend of expenditures exceeding revenues. The forecast reveals a \$4 million deficit in 2028 if the revenue-to-expense trajectory continues downward. Garrett has suggested that the Board discuss priorities, whether at Finance Committee or a special committee, and determine where cuts should be made if needed.

Rich also presented the March financials. Bob stated that the monthly financials often don't depict an accurate picture for the year, giving the example of operating transfers from the general fund, which are given in 12 equal increments, vs. temp seasonal salaries which increase later in the summer as activities increase. Golf, however, had an excellent March with \$300,000 increase in revenue compared to last year, and capital expenses down almost \$250,000.

B. The next scheduled meeting is 3:00 p.m. May 7, 2024, in the Sister City conference room, first floor, City Hall, and virtually via WebEx.

Development & Volunteer Committee: March 20, 2024 – Jennifer Ogden A. Action items: None

Jennifer thanked Bob for chairing the March 20 meeting in her absence.

There was a discussion about insurance requirements and options for the Friends groups when hosting events at parks. There are ongoing discussions with Neighborhood Services on this topic.

The group also discussed safety in parks, and there was a suggestion about possibly working with C.O.P.S. and Paws on Patrol for additional security. There is hope for funding for additional park rangers.

Two members termed out, one of which has indicated desire to remain on the CAC, and the other to be contacted.

Friends of Coeur d'Alene Park have found a way to complete the electrical work at the gazebo. They are looking forward to their summer concert series which starts in June, and also looking forward to the farmers' market this summer.

Music Under the Oak is happening at Hays Park this year.

District 1 is considering combining all their parks into one Friends group since there are few neighborhood parks in the district.

Spokane Disc Golf has an MOU with Spokane Parks for their junior disc courses. They are looking at having junior disc golf camps and hosting PDGA sanctioned events, one of which will be at Downriver and two will be at High Bridge. More of these activities and dates can be found at www.spokanedgc.com. The club is also looking at having disc golf clinics at Expo.

Fianna shared an Expo+50 update. Find information about the event at www.expo50spokane.com.

B. The next scheduled Development & Volunteer Committee meeting is 4:15 p.m. April 17, 2024, in the Sister City conference room, first floor, City Hall, and virtually via WebEx.

9. Reports

A. President: Bob Anderson

Bob thanked all who participated in and contributed to the March 29 Park Board retreat. Board members provided thoughtful and honest contributions during the first hour, which provided structural and communications goals for the Board. Park staff provided informational presentations. City Attorney, Mike Piccolo, provided an overview of the City of Spokane Charter and the Spokane Municipal Code in relation to Parks and the Park Board. Matt Santangelo, Kelly Brown, and Jon Moog provided an update of Expo+50 events which will take place from May 4 to July 7. Fianna distributed a sign-up sheet for Board members interested in participating in Levy informational outreach.

B. Liaisons

- 1) Conservation Futures Nick Sumner No update
- 2) Parks Foundation Barb Richey No update
- 3) City Council Jonathan Bingle No update

City Council held a budget meeting to discuss the future of the City and the public safety levy. Council still has roughly \$6 million in ARPA funds. Jonathan has spoken with Park staff to relay that there may be funds available to Parks, should we need it to finish up projects. Bob asked if the funding could be used to acquire land. Both Jonathan and Garrett believe that is possible. Money would need to be contracted by the end of this year and spent by 2026.

C. Director (Interim): Jason Conley

During Spring Break week, Parks and Rec did its annual partnership with the Juvenile Probation cohort which provides an employment and education cohort experience to juvenile probationers throughout the week. Seven students participated this year.

Park is busy preparing for Spring and Summer by upgrading security systems and performing minor pool repair. Urban Forestry has been very busy planting.

Arbor Day celebration is April 27 at Finch Arboretum.

An open house regarding the High Bridge dog park will be held tonight at 6:15 in the Central Library Events Room A. A separate meeting to discuss the South Hill dog park will be held on April 25.

Spokane Public School District has asked Spokane Parks to be the featured premier webinar topic for the month of April because of our water conservation efforts at golf courses. Board member Nick Sumner was one of the featured speakers, along with staff members Nick Hamad, Mark Poirier, and Ben Nelson. Jason gave a shout out to Channel 5's Tim Ott and Jeff Bollinger for their work.

We are still hiring seasonal temporary workers for the summer season. Applicants must be 16 years of age or older to apply. Find out more at www.spokaneparks.org/jobs.

10. Executive session

A. None

11. Correspondence:

- A. Letters/email: Several emails in support of the transfer of DNR property on Thorpe Rd. to Spokane Parks Dept. (attached)
- B. Informational items: Quarterly marketing report attached
- 12. **Adjournment**: The meeting was adjourned at 4:43 p.m.

13. **Meeting dates**

A. Committee meetings:

Urban Forestry Tree Committee: 4:15 p.m. April 30, 2024, at the Shadle Park Library events room, and virtually via WebEx.

Land Committee: 3:30 p.m. May 1, 2024, at the Shadle Park Library events room, and virtually via WebEx.

Recreation Committee: 5:15 p.m. May 1, 2024, at the Shadle Park Library events room, and virtually via WebEx.

Riverfront Park Committee: 4:00 p.m. May 6, 2024, Pavilion conference room, Riverfront Park, and virtually via WebEx

Golf Committee: 8:00 a.m. May 7, 2024, at the Shadle Park Library events room, and virtually via WebEx.

Finance Committee: 3:00 p.m. May 7, 2024, in the Sister City conference room, first floor, City Hall, and virtually via WebEx.

Development & Volunteer Committee: 4:15 p.m. April 17, 2024, in the Sister City conference room, first floor, City Hall, and virtually via WebEx.

- C. Park Board: 3:30 p.m. May 9, 2024, Council Chambers, lower-level City Hall, and virtually via WebEx.
- C. Park Board Study Session: No session scheduled at this time.

Garrett Jo	nes
------------	-----

Minutes approved by:

Garrett Jones, Park Board Secretary

CITY OF SPOKANE PARK AND RECREATION DIVISION MARCH 2024 EXPENDITURE CLAIMS FOR PARK BOARD APPROVAL - APRIL 11, 2023

PARKS & RECREATION:

SALARIES & WAGES	\$ 917,850.61
MAINTENANCE & OPERATIONS	\$ 570,537.87
CAPITAL OUTLAY	
DEBT SERVICE PAYMENTS	\$ -
PARK CUMULATIVE RESERVE FUND	\$ 42,347.46
RFP BOND 2015 IMPROVEMENTS:	
CAPITAL OUTLAY	\$ 32,084.02
GOLF:	
SALARIES & WAGES	\$ 125,486.42
MAINTENANCE & OPERATIONS	\$ 253,042.96
CAPITAL OUTLAY	
DEBT SERVICE PAYMENTS	\$ -
TOTAL EXPENDITURES:	\$ 1,941,349.34

Spokane Park Board Briefing Paper



1						
Committee	Land	•	Comm	ittee meeting d	late: April 3, 2	024
Requester	Berry Ellison			Phone num	ber : 509-385-	4051
Type of agenda item	Consent	Discussion		Information	n	Action
Type of contract/agreement	New O Rei	newal/ext. Ol	_ease	• Amendment/	change order	Other
City Clerks file (OPR or policy #)	OPR 2023-087					
Master Plan Goal, Objective, Strategy	Goal K, Obj. 1		Mast	er Plan Priority	Tier: First	
(Click HERE for link to the adopted plan)			(pg. 17	71-175)		
Item title: (Use exact language noted on the agenda)	Corbin Park Sp (plus applicable		ation v	vith Ditches Unlim	nited, Inc for \$2	22,004.38
Begin/end dates	Begins: 04/11/2	2024	Ends:	07/31/2024	0	6/01/2525
Background/history: Corbin Sport Court Renovation was halted in late October 2023 due to weather conditions. The remaining work will start in April and continue through June in time for public use by the Independence Day holiday. Some poor existing conditions on site were found to require additional excavation and re-engineering of post footings and reinforced concrete flatwork. Park Staff was successful in negotiating a revised scope of work at the lowest possible price and within the 10% contingency alloted to the project. Park Staff believe the proposed improvement modifications are necessary and will result in value added to the project. Motion wording:						
Move to approve Change Order One for \$22,004.38 (plus applicable taxes) from F	Park Capital Fund	ds.	uon wi	ur Ditches Oriminit	ed in the amot	
Approvals/signatures outside Parks: If so, who/what department, agency or compared to the second se	Yes	○ No s Unlimited In	<u></u>			
Name: Arvistis McKinnie		rv@ditchesing		F	Phone: 509-666	3-1650
Distribution:	2111011 0001 000					3-1000
Parks – Accounting		nnamad office@d		canecity.org		
Parks – Sarah Deatrich		_		anecity.org		
Requester: Berry Ellison		, ,	•	, 0		
Grant Management Department/Name:						
Fiscal impact: Expenditure Amount: \$22,004.38 (plus applicable tax)	Revenue	Budget code: 1950-54920-9	4000-5	56301-48091		
Vendor:		☐ W-9 (f	orms (f	contractors/consu	/consultants/ve	



CITY OF SPOKANE PARKS AND RECREATION

CONTRACT AMENDMENT/EXTENSION

Title: CORBIN PARK SPORT COURT RENOVATION

This Contract Amendment / Extension is made and entered into by and between the **CITY OF SPOKANE PARKS AND RECREATION** as ("City"), a Washington municipal corporation, and **DITCHES UNLIMINTED, INC.,** whose address is 18089 South Watson Road, Coeur d'Alene, Idaho 83814, as ("Contractor"), individually hereafter referenced as a "Party", and together as the "Parties".

WHEREAS, the parties entered into an agreement wherein the Contractor agreed to provide all work, labor, materials, tools, construction equipment, transportation, supplies, supervision, organization and other items of work and costs necessary for the proper execution and completion of the work described in the specifications entitled **CORBIN PARK SPORT COURT RENOVATION**; and

WHEREAS, additional work is needed, thus, and the Contract needs to be formally Amended by this written document; and

WHEREAS, additional time is required and, thus, the Contract time for performance needs to be formally extended by this written document.

NOW, THEREFORE, in consideration of these terms, the parties mutually agree as follows:

1. CONTRACT DOCUMENTS.

The Contract, dated September 7, 2023, any previous amendments, addendums and / or extensions / renewals thereto, are incorporated by reference into this document as though written in full and shall remain in full force and effect except as provided herein.

2. CONTRACT TERM.

This Contract Amendment / Extension shall become effective April 11, 2024, and shall run through July 31, 2024.

3. ADDITIONAL WORK.

The Scope of Work in the original Contract is expanded to include the following additional Work:

Change Order No. 1
Item #1 Modifications to the South Curb and Footings

Item #2 Additional Site Protection

4. COMPENSATION.

24-056

The City shall pay an additional amount not to exceed **TWENTY-TWO THOUSAND FOUR AND 38/100 DOLLARS (\$22,004.38) plus tax**, in accordance with Change Order 1, for everything furnished and done under this Contract Amendment / Extension. This is the maximum amount to be paid under this Amendment / Extension, and shall not be exceeded without the prior written authorization of the City, memorialized with the same formality as the original Contract and this document.

IN WITNESS WHEREOF, in consideration of the terms, conditions and covenants contained, or attached and incorporated and made a part, the parties have executed this Contract Amendment / Extension by having legally-binding representatives affix their signatures below.

DITCHES UNLIMINTED, INC.	CITY OF SPOKANE PARKS AND RECREATION DEPARTMENT
By	By Signature Date
Signature Date	Signature Date
Type or Print Name	Type or Print Name
Title	Title
Attest:	Approved as to form:
City Clerk	Assistant City Attorney
Attachments that are part of this Agreeme Change Order No. 1 and Construction Ch Attachment A – Debarment Certification	

ATTACHMENT A

CERTIFICATION REGARDING DEBARMENT, SUSPENSION, INELIGIBILITY AND VOLUNTARY EXCLUSION

- 1. The undersigned (i.e., signatory for the Subrecipient / Contractor / Consultant) certifies, to the best of its knowledge and belief, that it and its principals:
 - a. Are not presently debarred, suspended, proposed for debarment, declared ineligible, or voluntarily excluded from covered transactions by any federal department or agency;
 - b. Have not within a three-year period preceding this contract been convicted or had a civil judgment rendered against them for commission of fraud or a criminal offense in connection with obtaining, attempting to obtain, or performing a public (federal, state, or local) transaction or contract under a public transaction; violation of federal or state antitrust statutes or commission of embezzlement, theft, forgery, bribery, falsification or destruction of records, making false statements, tax evasion, receiving stolen property, making false claims, or obstruction of justice;
 - c. Are not presently indicted or otherwise criminally or civilly charged by a government entity (federal, state, or local) with commission of any of the offenses enumerated in paragraph (1)(b) of this certification; and,
 - d. Have not within a three-year period preceding this contract had one or more public transactions (federal, state, or local) terminated for cause or default.
- The undersigned agrees by signing this contract that it shall not knowingly enter into any lower tier covered transaction
 with a person who is debarred, suspended, declared ineligible, or voluntarily excluded from participation in this covered
 transaction.
- 3. The undersigned further agrees by signing this contract that it will include the following clause, without modification, in all lower tier covered transactions and in all solicitations for lower tier covered transactions:

Certification Regarding Debarment, Suspension, Ineligibility and Voluntary Exclusion – Lower Tier Covered Transactions

- 1. The lower tier contractor certified, by signing this contract that neither it nor its principals is presently debarred, suspended, proposed for debarment, declared ineligible, or voluntarily excluded from participation in this transaction by any federal department or agency.
- 2. Where the lower tier contractor is unable to certify to any of the statements in this contract, such contractor shall attach an explanation to this contract.
- 4. I understand that a false statement of this certification may be grounds for termination of the contract.

Name of Subrecipient / Contractor / Consultant (Type or Print)	Program Title (Type or Print)
Name of Certifying Official (Type or Print)	Signature
Title of Certifying Official (Type or Print)	Date (Type or Print)

CITY OF SPOKANE PARKS AND RECREATION DEPARTMENT CHANGE ORDER NO. 1

NAME OF CONTRACTOR: Ditches Unlimited, Inc.

PROJECT TITLE: Corbin Park Sport Court Renovation

CITY CLERK CONTRACT NUMBER: 2023-0875

DESCRIPTION OF CHANGE:

Item 1: CCD 001 South Curb and Footing Modifications

AMOUNT:

\$14,504.38

Item 2: PCO 003 Additional Site Protection \$7,500.00 Item 3: No-Cost Contract Time Extension to July 31, 2024 w/ Substantial 0.00

Completion Date of 06/28/2024

TOTAL AMOUNT: \$22,004.38

CONTRACT SUM (EXCLUDE SALES TAX)	
ORIGINAL CONTRACT SUM (INCLUDE ALTERNATES)	\$ 236,500.00
NET AMOUNT OF PREVIOUS CHANGE ORDERS	\$ 0.00
CURRENT CONTRACT AMOUNT	\$ 236,500.00
CURRENT CHANGE ORDER (EXCLUDES SALES TAX)	\$ 22,004.38
REVISED CONTRACT SUM	\$ 254,504.38


CONTRACT COMPLETION DATE	
ORIGINAL CONTRACT COMPLETION DATE	05/31/2024
CURRENT COMPLETION DATE	05/31/2024
REVISED COMPLETION DATE	07/31/2024
Contractor's Acceptance:	Date: Date:
Attest:	City Clerk
Approved as to form:	Assistant City Attorney

Item 1: CCD 001 South Curb and Footing Modifications



Construction Change Directive

Project Name:	Corbin Park Spo Renovation	orts Court	CCD No:	1	
			Date:	_10	/16/2023
Owner:	City of Spokane Recreation	Parks &			
Contractor:	Ditches Unlimit	ed, Inc	Architect/En	g: SP	VV Landscape Architects
MMEDIATELY change(s) describe	as a Constructioned below:	Change Direc	tive (CCD), and the	e Contrac	ument become effective tor shall proceed with the
<u> </u>	change mow curb	dimensions to l	be 6"thk x 12"wide to earth to 95% in 8"	<u>on turf si</u>	-
Justification:	Added mow curb curbs.	thickness for lo	ong-term durability	and cons	istency with adjacent
	•	-	h Not to Exceed pr l equipment at a mir	_	follows: (Contractor shall fa weekly basis).
	Fime is proposed t (a decrease of	*	anged). The propose	ed adjustr	ment, if any, is (an increase
			y of this authorizat e Order once the co		ot already submitted. This ized and accepted.
Recommended:	(A/E)	Authorized: ((Owner)	Accept	ted: (Contractor)
By: Berry El 10/16/23	lison, WA PLA	By: <u>Berry</u> Date: <u>10/16/</u>	Ellison, CM 23	_ By: _ Date:	Arvistis McKinnie 10/16/23



Change Order

Date	Change Order #
3/26/2024	001

Name / Address

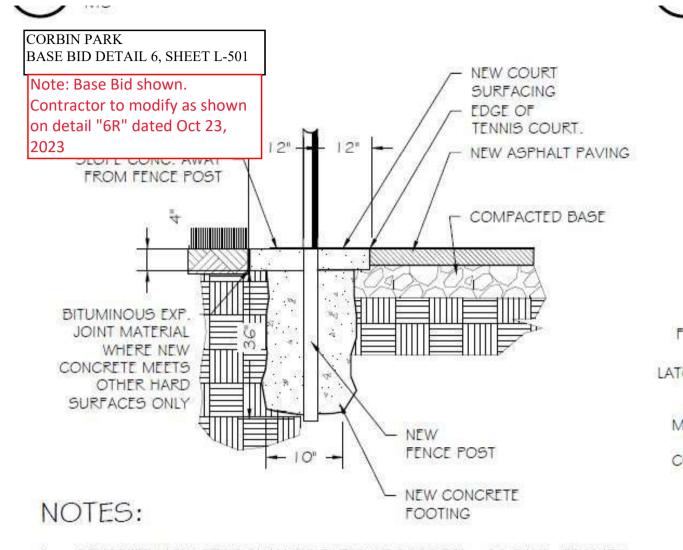
City of Spokane Parks and Rec Nick Hamad 808 Spokane Falls Blvd 5th Floor Spokane WA 99201

P.O. No.

Corbin Sport Court

			Coroni Sport Court
Description	Qty	Cost	Total
South curb and Footing modifications including rebar in mow strip	1	6,240.88	6,240.88
It is not recommended to complete this structure without the use of rebar.			
Excavation and Backfill Direct costs			\$8,263.50
		Total	\$14,504.38

Customer Signature			
--------------------	--	--	--



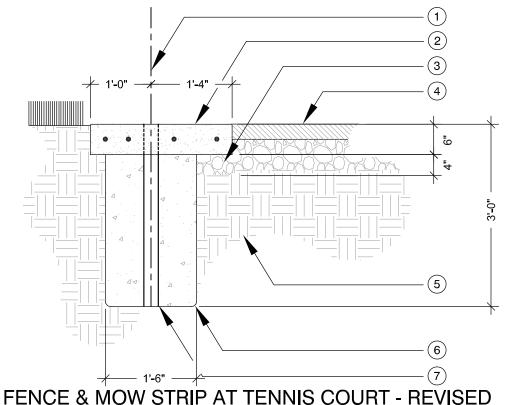
- I. CONCRETE MOW STRIP SHALL BE RATED AT 3000 PSI @28 DAYS, PROVIDE BROOM FINISH W/ 2" ROUND TOOLED EDGE ON ALL EXPOSED SURFACES.
- COORDINATE INSTALLATION OF FENCE W/ MOW STRIP.
- INSTALL CONTRACTION JOINT TOOLING TO MATCH EXISTING ADJACENT HARD SURFACING TOOLING. PROVIDE EXPANSION JOINTS BETWEEN NEW CONCRETE AND EXISTING CONCRETE. JOINTS TO BE LOCATED ON EITHER SIDE OF FENCE POST AND CENTERED ON POST.

FENCE & MOW STRIP AT TENNIS COURT

Detail 6R: Revised Fence & Mow

Strip at Tennis Court

Oct 23, 2023



- (1) FENCE POST CENTERLINE
- (2) CIP CONCRETE SLAB W/ #4 DEFORMED BAR CONTINUOUS WITH 6" MIN SPLICES. 3000 PSI (MIN), 6 SACK, COMMERCIAL CONCRETE WITH MEDIUM BROOM FINISH.
- (3) CRUSHED BASE. 3/4" MINUS STONE COMPACTED TO 95% REL. DENSITY.
- ADJACENT ASPHALT PER PLAN
- NATIVE EARTH
- (6) CIP CONCRETE FOOTING. 3000 PSI (MIN), 6 SACK, COMMERCIAL CONCRETE
- (7) GALV STEEL POST (PER PLAN) OR GALV STEEL SLEEVE, SIZE TO ACCOMMODATE NEW POSTS.

NTS

DETAIL-FILE

CORBIN PARK SPORTS COURT RENOVATION MODIFIED FENCE POST FOOTING & MOWCURB AT SOUTH EDGE OF COURT

CITY OF SPOKANE PARKS & RECREATION BERRY ELLISON, CM OCT 23, 2023

Page 1 **CORBIN BILLING** 23-1108 12/11/2023 9:16

Direct Cost Report

\$7,185.65 Direct costs

\$1,077.85 Overhead and Profit (15%) Sub-Unit Perm Constr Equip

\$8,263.50 Total (plus WSST tax) nit Cost Labor Materi Matl/Ex Ment Contrac Total

BID ITEM =170

Description = FORCE ACCOUNT 1: EXCAVATE SOUTH F Unit = LF Takeoff Quan: 100.000 Engr Quan: 100.000

052-12	Haul/Dispose Waste Soil So	<mark>olo</mark>	Quan: 60.00 B	C Hrs/	Shft: 8	8.00	WC	CNONE
HSOLO	Hauling Crew - 1 Solo	9.00 CH	Prod:	9.000	ОСН	Lab Pcs:	1.00	**Unreviewed Eqp Pcs: 1.00
2E4001	Dump Fees (Waste-C	72.00 CY	10.000	>. 000.	720	200 1 00.	1.00	720
8TKST12	Truck-Solo 12 CY bar 1.00	9.00 HR	60.000				540	540
D	Truck Driver - Genera 1.00	9.00 MH	68.000	821				821
\$2,081.16	0.1500 MH/BCY	9.00 MH	[10.2]	821	720		540	2,081
6.6667	Units/Hr 53.3333 Un/Shift	6.6667 Unit/M]	13.69	12.00		9.00	34.69
206-20	BLD Footing Backfill Mini	Exc	Quan: 100.00 Bo	C Hrs/S	Shft: 8	8.00	wc	CNONE
200 20	bed rooming backing with	- Lake	Qualit 100000 D	- 1115//	JIII.		***	**Unreviewed
<u>EX04</u>	Mini Excavator with Labore	r 8.00 CH	Prod:	8.000	0 CH	Lab Pcs:	2.00	Eqp Pcs: 1.75
8E04	Excavator-4 Ton class 1.00	8.00 HR	26.000				208	208
8VPU34	Truck - 3/4 ton (W/To 0.75	6.00 HR	12.000				72	72
L	Laborer - General 1.00	8.00 MH	37.000	437				437
OG	Operator - General 1.00	8.00 MH	74.000	787				787
\$1,503.83	0.1600 MH/BCY	16.00 MH	[8.88]	1,224			280	1,504
12.5000	TT '/ /TT 100 0000 TT /C1 'C	C		1 2 2 4			2 00	1 5 0 4
12.5000	Units/Hr 100.0000 Un/Shift	6.2500 Unit/M		12.24			2.80	15.04
							2.80	15.04
====> <mark>It</mark>	em Totals: 170 - FOR	CE ACCOUNT 1	: EXCAVATE SO	OUTH F		DATI		
	em Totals: 170 - FOR		: EXCAVATE SO [15] 2		720 7.20	DATI	820	3,585 35.85

BID ITEM = 180

L

Laborer - General

1.00

8.00 MH

Description = FORCE ACCOUNT 2: FILL SOUTH FOUND Unit = LF Takeoff Quan: 100.000 Engr Quan: 100.000

053-16	Buy/Haul <mark>Gravel Base</mark>		Quan: 56.20 T	O Hr	s/Shft:	8.00	WC	CNONE
HSOLO	Hauling Cray 1 Sala	8.00 CH	Duode		00 CII	Lab Pcs:	1.00	**Unreviewed Eqp Pcs: 1.00
	Hauling Crew - 1 Solo		Prod:	0.00		Lab FCS.	1.00	
2B2001	CSBC	56.20 TON	14.500		815			815
8TKST12	Truck-Solo 12 CY bar 1.00	8.00 HR	60.000				480	480
D	Truck Driver - Genera 1.00	8.00 MH	68.000	730				730
\$2,024.82	0.1423 MH/TON	8.00 MH	[9.68]	730	815		480	2,025
7.0250 U	Jnits/Hr 56.2000 Un/Shift	7.0250 Unit/M		12.99	14.50		8.54	36.03
206-20	BLD Footing Backfill Mini	Exc	Quan: 100.00 B	C Hr	s/Shft:	8.00	WC	CNONE
								**Unreviewed
EX04	Mini Excavator with Laborer	8.00 CH	Prod:	8.00	00 CH	Lab Pcs:	2.00	Eqp Pcs: 2.75
8E04	Excavator-4 Ton class 1.00	8.00 HR	23.000				184	184
8MJJ	Misc-Jumping Jack 1.00	8.00 HR	12.000				96	96
8VPU34	Truck - 3/4 ton (W/To 0.75	6.00 HR	12.000				72	72

37.000

437

437

Direct Cost Report

Activity Resource	Desc	Quantity Pcs Ui	Ur nit Co		Perm Constr Materi Matl/Ex	Equip Sub- Ment Contrac	Total
BID ITEM = Description = FO	180 ORCE ACCOUNT 2:	FILL SOUTH FO	OUND Unit = I	F Takeoff	Quan: 100.000	Engr Quan:	100.000
OG C	Operator - General	1.00 8.00 M	H 74.00	0 787			787
\$1,575.84	0.1600 MH/E	BCY 16.00 M	H [8.88]] 1,224		352	1,576
12.5000 Units	/Hr 100.0000 Un/Sh	hift 6.2500 U	nit/M	12.24		3.52	15.76
====> <mark>Item T</mark>		FORCE ACCOU	INT 2: <mark>FILL SOU</mark>	TH FOUND	DATION W		
\$3,600.66	0.2400 MH/LF	24.00 M	H [14.32] 1,954	815	832	3,601
36.007	100 LF	•	-	19.54	8.15	8.32	36.01
\$7,185.65	*** Report Totals	*** 49.00 M	Н	3,999	1,535	1,652	7,186

>>> indicates Non Additive Activity

-----Report Notes:-----

The estimate was prepared with TAKEOFF Quantities.

This report shows TAKEOFF Quantities with the resources.

"Unreviewed" Activities are marked.

Bid Date: Owner: Engineering Firm:

Estimator-In-Charge:

JOB NOTES

Estimate created on: 07/27/2023 by User#: 0 - Source estimate used: C:\HEAVYBID\EST\ESTMAST

[] in the Unit Cost Column = Labor Unit Cost Without Labor Burdens

In equipment resources, rent % and EOE % not = 100% are represented as XXX%YYY where XXX=Rent% and YYY=EOE%

-----Calendar Codes-----

40	40 Hour Week (5-8 Hr Days)
410	40 Hour Week (4 10 Hr Days)
42	40 Hour Week (Dbl Shift)
43	40 Hour Week (Triple Shift)
45	45 Hour Week (5/9's)
46	45 Hour Week (Work 9/Pd 10)
50	50 Hour Week (5/10 Hr Days)
52	50 Hour Week (Dble 10's)
55	55 Hour Week (5/10's & 5)
60	60 Hour Week (5/12's)

^{*} on units of MH indicate average labor unit cost was used rather than base rate.

Ditches Unlimited, Inc.

Page 3
23-1108 CORBIN BILLING

12/11/2023 9:16

Direct Cost Report

Activity Desc Quantity Unit Perm Constr Equip Sub-Resource Pcs Unit Cost Labor Materi Matl/Ex Ment Contrac Total

BID ITEM = 180

Description = FORCE ACCOUNT 2: FILL SOUTH FOUND Unit = LF Takeoff Quan: 100.000 Engr Quan: 100.000

61 60 Hour Week (6/10's) 70 Asphalt Plant Calendar 72 72 Hour Week (6/12s)



BRANCH B53 2617 N DARTMOUTH LN SPOKANE VALLEY WA 99206-4277 509-534-7294



RENTAL QUOTE

Item 2: PCO 003 Additional Site Protection

231930708

DITCHES UNLIMITED INC 18089 S WATSON RD

COEUR D ALENE ID 83814-8699

Office: 208-666-1650 **Job:** 208-666-1650

DITCHES UNLIMITED INC 18089 S WATSON RD

COEUR D ALENE ID 83814-8699

Customer # : 3391078

Quote Date : 03/27/24 : 04/01/24 Estimated Out 08:00 AM Estimated In : 04/29/24 08:00 AM UR Job Loc : WILL CALL

UR Job # Customer Job ID: P.O. #

Ordered By : LAURA WARD : MARK CHRISTMAN Written By Salesperson : JOSHUA SMITH

This is not an invoice Please do not pay from this document

RENTAL Qty	ITEMS: _Equipment	Description	Minimum	Day	Week	4 Week	Estimated Amt.
50	920/5415	MAT POLYETHYLENE 4' X 8' GROUND COVER		20.00	43.00	75.00	3,750.00
					Agreement	Subtotal: Subtotal: Tax: ted Total:	3,750.00 3,750.00 225.00 3,975.00

COMMENTS/NOTES:

CONTACT: LAURA WARD CELL#: 208-666-1650

> 50 Site Protection Mats for 3mo duration \$11,250.00 (3 X \$3,750.00 per month) Per Email dated 03/27/24, Ditches Unlimited will pay for 1 of 3 months: \$7,500 paid by City of Spokane \$3,750 paid by Ditches Unlimited, Inc.

Note: add 9% WA Sales Tax to \$7,500 Encumbrance

Item 2: PCO 003 Additional Site Protection **End of Backup Documents**

This proposal may be withdrawn if not accepted within 30 days. The above referenced Rental Protection Plan, environmental, and tax charges are estimates and are subject to change.

Item 3: No Cost Contract Time Extension with Substantial Completion at 06/28/2024

CITY OF SPOKANE CORBIN PARK Mar 26, 202						ar 26, 2024						
	APRIL 8	APRIL 15	APRIL 22	APRIL 29	MAY 6	MAY 13	MAY 20	MAY 27	JUNE 3	TUNE 10	JUNE 17	JUNE 24
MOBILIZATION, GROUND PROTECTION												
ROUGH GRADE ALL AREAS												
AUGER AND SET FENCE POSTS												
GRADING FOR SOUTH MOW STRIP												
FORM, POUR, STRIP MOW STRIP												
SCHEDULE												
PAVE												
SPECIFIED CURE PERIOD												
PLEXI PAVE												
SPECIFIED CURE PERIOD												
STRIPES												
NETS												
FENCE FABRIC												
CLEANUP & DEMOBE												

?

< Business Lookup

License Information:

New search Back to results

Entity name: DITCHES UNLIMITED, INCORPORATED

Business name: DITCHES UNLIMITED

Entity type: Profit Corporation

UBI #: 602-860-344

Business ID: 001

Location ID: 0002

Location: Active

Location address: 18089 S WATSON RD

COEUR D ALENE ID 83814-8699

Mailing address: 18089 S WATSON RD

COEUR D ALENE ID 83814-8699

Excise tax and reseller permit status: Click here

Secretary of State status: Click here

Endorsements

Endorsements held at this location License # Count Details	Status	Expiration date First issuance date
Deer Park General Business - Non- Resident	Active	Mar-31-2025 May-11-2021
Spokane General Business - Non- Resident	Active	Mar-31-2025 Sep-10-2019
Spokane Valley General Business - Non-Resident	Active	Mar-31 - 2025 Jul-17-2019

Governing People May include governing people not registered with Secretary of State

Governing people Title

MCKINNIE, ARVISTIS

The Business Lookup information is updated nightly. Search date and time: 3/29/2024 1:59:21 PM

Take our survey!

Don't see what you expected?

Check if your browser is supported





CERTIFICATE OF LIABILITY INSURANCE

CLONGINOTTI

DATE (MM/DD/YYYY) 4/6/2024

DITCUNL-01

THIS CERTIFICATE IS ISSUED AS A MATTER OF INFORMATION ONLY AND CONFERS NO RIGHTS UPON THE CERTIFICATE HOLDER. THIS CERTIFICATE DOES NOT AFFIRMATIVELY OR NEGATIVELY AMEND, EXTEND OR ALTER THE COVERAGE AFFORDED BY THE POLICIES BELOW. THIS CERTIFICATE OF INSURANCE DOES NOT CONSTITUTE A CONTRACT BETWEEN THE ISSUING INSURER(S), AUTHORIZED REPRESENTATIVE OR PRODUCER. AND THE CERTIFICATE HOLDER.

IMPORTANT: If the certificate holder is an ADDITIONAL INSURED, the policy(ies) must have ADDITIONAL INSURED provisions or be endorsed. If SUBROGATION IS WAIVED, subject to the terms and conditions of the policy, certain policies may require an endorsement. A statement on this certificate does not confer rights to the certificate holder in lieu of such endorsement(s).

PRO	DUCER				CONTAC NAME:	т						
Spokane Office						PHONE (A/C, No, Ext): (509) 838-3501 FAX (A/C, No): (866) 226-3738						
Marsh McLennan Agency LLC 501 N. Riverpoint Blvd., Ste 403					E-MAIL ADDRESS:							
Spo	kane, WA 99202						SURER(S) AFFO	RDING COVERAGE		NAIC #		
					INSUREI	R A : Westerr	National M	lutual Insurance Comp	any	15377		
INSL	JRED				INSUREI	RB:		·				
	Ditches Unlimited, Inc.				INSUREI	R C :						
	18089 S. Watson Rd				INSUREI	RD:						
	Coeur d'Alene, ID 83814				INSUREI	RE:						
					INSURE	RF:						
СО	VERAGES CER	TIFIC	CATE	E NUMBER:				REVISION NUMBER:				
IN C E	HIS IS TO CERTIFY THAT THE POLICIE IDICATED. NOTWITHSTANDING ANY R ERTIFICATE MAY BE ISSUED OR MAY XCLUSIONS AND CONDITIONS OF SUCH	EQUI PER	REMI TAIN,	ENT, TERM OR CONDITIO , THE INSURANCE AFFOR	N OF A DED BY	NY CONTRAC	CT OR OTHER IES DESCRIE	R DOCUMENT WITH RESPE BED HEREIN IS SUBJECT T	ECT TC	WHICH THIS		
NSR LTR	TYPE OF INSURANCE	ADDL	SUBR WVD	POLICY NUMBER		POLICY EFF (MM/DD/YYYY)	POLICY EXP (MM/DD/YYYY)	LIMIT	гs			
Α	X COMMERCIAL GENERAL LIABILITY					·····	<u>, , , , , , , , , , , , , , , , , , , </u>	EACH OCCURRENCE	\$	1,000,000		
	CLAIMS-MADE X OCCUR	Х		CPP 1179955 06		3/1/2024	3/1/2025	DAMAGE TO RENTED PREMISES (Ea occurrence)	\$	100,000		
								MED EXP (Any one person)	\$	5,000		
								PERSONAL & ADV INJURY	\$	1,000,000		
	GEN'L AGGREGATE LIMIT APPLIES PER:							GENERAL AGGREGATE	\$	2,000,000		
	POLICY X PRO-							PRODUCTS - COMP/OP AGG	\$	2,000,000		
	OTHER:							WA STOP GAP	\$	1,000,000		
Α	AUTOMOBILE LIABILITY							COMBINED SINGLE LIMIT (Ea accident)	\$	1,000,000		
	X ANY AUTO	Х		CPP 1179377 06		3/1/2024	3/1/2025	BODILY INJURY (Per person)	\$			
	OWNED SCHEDULED AUTOS ONLY						BODILY INJURY (Per accident)	\$				
	HIRED AUTOS ONLY NON-OWNED AUTOS ONLY							PROPERTY DAMAGE (Per accident)	\$			
									\$			
Α	X UMBRELLA LIAB X OCCUR							EACH OCCURRENCE	\$	1,000,000		
	EXCESS LIAB CLAIMS-MADE			UMB 1030246 06		3/1/2024	3/1/2025	AGGREGATE	\$	1,000,000		
	DED X RETENTION \$ 10,000								\$			
Α	WORKERS COMPENSATION AND EMPLOYERS' LIABILITY							X PER OTH-				
	ANY PROPRIETOR/PARTNER/EXECUTIVE	N/A		WCV 1037068 02		3/1/2024	3/1/2025	E.L. EACH ACCIDENT	\$	1,000,000		
	OFFICER/MEMBER EXCLUDED? (Mandatory in NH)	N/A						E.L. DISEASE - EA EMPLOYEE	\$	1,000,000		
	If yes, describe under DESCRIPTION OF OPERATIONS below							E.L. DISEASE - POLICY LIMIT	\$	1,000,000		
Α	Motor Truck Cargo			CPP 1179960 06		3/1/2024	3/1/2025	Any One Vehicle		250,000		
DES	CRIPTION OF OPERATIONS / LOCATIONS / VEHIC	LES (ACORI	0 101, Additional Remarks Schedu	ule, may be	e attached if mor	e space is requi	red)				
ıty	of Spokane is additional insured as per	tne	attac	nea torms.								
CE	RTIFICATE HOLDER				CANCELLATION							
								DESCRIBED POLICIES BE C HEREOF, NOTICE WILL				
	City of Spokane				ACC	ORDANCE WI	TH THE POLIC	CY PROVISIONS.	טב טנ	-LIVENED IIV		

ACORD 25 (2016/03)

808 W Spokane Falls Blvd Spokane, WA 99201

© 1988-2015 ACORD CORPORATION. All rights reserved.

AUTHORIZED REPRESENTATIVE

Spokane Park Board Briefing Paper



Committee	Land Committee	e (Comn	nittee meeting date: A	pril 3, 2	023
Requester	Nick Hamad			Phone number: 5	09.363.	5452
Type of agenda item	Consent	Discussion		○ Information		Action
Type of contract/agreement	New Rei	newal/ext. OL	ease	OAmendment/chang	e order	Other
City Clerks file (OPR or policy #)						
Master Plan Goal, Objective, Strategy	Goal A, Obj. 1,	Goal L, Obj. 1	Mast	ter Plan Priority Tier:	-irst	
(Click HERE for link to the adopted plan)			(pg. 1	71-175)		
Item title: (Use exact language noted on the agenda)	Washington Sta		ıg App	olications/project grant-au	uthorizin	g
	Todolullone (me					
Begin/end dates	Begins:		Ends:		√ 0	6/01/2525
Background/history:						
Requesting grant authorizing reso	` '	_	t app	lications in 2024, inc	cluding	:
-Meadowglen Park construction						
-Coeur d'Alene Park playground-Thorpe Road (DNR) Property T			enov	auon.		
- morpe road (Britt) i roperty i	rust Land Trai	13101.				
Motion wording:						
Move to approve the Washington State for granting agencies (no cost).	unding application	ns grant-authori:	zing re	esolution with the Washir	ngton St	ate
	Over	○ Na				
Approvals/signatures outside Parks: If so, who/what department, agency or compared to the second se	O Yes	● No				
Name: N/A	Email address	5: N/A		Phone:		
Distribution:						
Parks – Accounting						
Parks – Sarah Deatrich						
Requester: Nick Hamad						
Grant Management Department/Name:						
Fiscal impact: Expenditure	Revenue					
Amount:		Budget code:				
N/A		N/A				
Vendor:	New vende	or				
Supporting documents:		□ o <i>'</i> '				
Quotes/solicitation (RFP, RFQ, RFB) Contractor is on the City's A&E Roster - C	ity of Spokane	—		contractors/consultants/v		ndors
Contractor is on the City's A&E Roster - City of Spokane UBI: n/a Business license expiration date: ACH Forms (for new contractors/consultants/vendors Insurance Certificate (min. \$1 million in General Liability)						

CITY OF SPOKANE PARK BOARD

RESOLUTION

A RESOLUTION supporting the Thorpe Road Property Application to the Washington State Trust Land Transfer Program

WHEREAS, under the City Charter, the Spokane Park Board has exclusive jurisdiction and control over city park land and facilities located within and outside the City of Spokane, and

WHEREAS, the Park Board is empowered by the City Charter to lay out, establish, purchase, procure, accept, and have the care, management control and improvement of, all parks and grounds used for park purposes, all boulevards, connecting parks and structures thereon, and all parkways; and

WHEREAS, there is an identified geographic 'gap' in park land and service within the Southwest portion of the City of Spokane, particularly within the Grandview/Thorpe neighborhood South of W. Thorpe Rd. and West of Highway 195; and

WHEREAS, substantial residential development is proposed within the Grandview/Thorpe neighborhood, and no mandatory impact fees or park land dedication is required for new residential developments, further necessitating the addition of public park lands within the area; and

WHEREAS, Parks is not sufficiently funded to be able to acquire and or develop new park lands in this area; and

WHEREAS, the Washington State Department of Natural Resources (DNR) owns approximately 192 acres of natural land (Thorpe Property) within the Grandview/Thorpe neighborhood which it intends to surplus; and

WHEREAS, the Thorpe Property is identified as 'potential open space' in the City of Spokane Land Use Plan; and

WHEREAS, DNR manages a special program, titled the Trust Land Transfer (TLT) program, intended to 'keep special places in public ownership' using funding appropriated by the Washington State Legislature, which may enable the DNR property to be maintained as public open space at no up-front cost to Parks; and

WHEREAS, Parks received support letters from several non-profit and neighborhood groups interested in Parks acquiring the Thorpe Property through the TLT program; and

WHEREAS, Parks submitted an initial letter of intent and application to the 2025-2027 TLT program for the Thorpe Property in September of 2023; and

WHEREAS, Parks desires submit a resolution to DNR further supporting the acquisition of the Thorpe Property via the TLT program; and

WHEREAS, Parks anticipates accepting the Thorpe Property if acquired through the TLT program, as acquiring additional park land in District 2 is identified as a third-tier priority goal in the adopted park and natural lands master plan; and

NOW, THEREFORE,

BE IT RESOLVED by the City of Spokane Park Board to support the 'Thorpe Road Property' application to the Washington State Department of Natural Resources Trust Land Transfer Program in the 2025-2027 biennium.

ADOPTED BY THE PARK BOARD O	N
	Park Board President
Attest:	Approved as to form:
	
City Clerk	Assistant City Attorney



Applicant Resolution/Authorization

Organization Name (sponsor) City of Spokane Parks and Recreation Division						
Resolution No. or Document NameN/A						
Project(s) Number(s), and Name(s) Meadowglen Park Neighborhood Park Construction						

This resolution/authorization authorizes the person(s) identified below (in Section 2) to act as the authorized representative/agent on behalf of our organization and to legally bind our organization with respect to the above Project(s) for which we seek grant funding assistance managed through the Recreation and Conservation Office (Office).

WHEREAS, grant assistance is requested by our organization to aid in financing the cost of the Project(s) referenced above;

NOW, THEREFORE, BE IT RESOLVED that:

- 1. Our organization has applied for or intends to apply for funding assistance managed by the Office for the above "Project(s)."
- Our organization authorizes the following persons or persons holding specified titles/positions (and subsequent holders of those titles/positions) to execute the following documents binding our organization on the above projects:

Grant Document	Name of Signatory or Title of Person Authorized to Sign
Grant application (submission thereof)	Jason Conley, Interim Director, Spokane Parks & Recreation
Project contact (day-to-day administering of the grant and communicating with the RCO)	Nicholas Hamad, Park planning and Development Manager Spokane Parks and Recreation
RCO Grant Agreement (Agreement)	Jason Conley, Interim Director, Spokane Parks and Recreation
Agreement amendments	Jason Conley, Interim Director, Spokane Parks and Recreation
Authorizing property and real estate documents (Notice of Grant, Deed of Right or Assignment of Rights if applicable). These are items that are typical recorded on the property with	Jason Conley, Interim Director, Spokane Parks and Recreation
the county.	

The above persons are considered an "authorized representative(s)/agent(s)" for purposes of the documents indicated. Our organization shall comply with a request from the RCO to provide documentation of persons who may be authorized to execute documents related to the grant.

- 3. Our organization has reviewed the sample RCO Grant Agreement on the Recreation and Conservation Office's WEB SITE at: https://rco.wa.gov/wp-content/uploads/2019/06/SampleProjAgreement.pdf. We understand and acknowledge that if offered an agreement to sign in the future, it will contain an indemnification and legal venue stipulation and other terms and conditions substantially in the form contained in the sample Agreement and that such terms and conditions of any signed Agreement shall be legally binding on the sponsor if our representative/agent enters into an Agreement on our behalf. The Office reserves the right to revise the Agreement prior to execution.
- 4. Our organization acknowledges and warrants, after conferring with its legal counsel, that its authorized representative(s)/agent(s) have full legal authority to act and sign on behalf of the organization for their assigned role/document.
- 5. Grant assistance is contingent on a signed Agreement. Entering into any Agreement with the Office is purely voluntary on our part.
- 6. Our organization understands that grant policies and requirements vary depending on the grant program applied to, the grant program and source of funding in the Agreement, the characteristics of the project, and the characteristics of our organization.
- 7. Our organization further understands that prior to our authorized representative(s)/agent(s) executing any of the documents listed above, the RCO may make revisions to its sample Agreement and that such revisions could include the indemnification and the legal venue stipulation. Our organization accepts the legal obligation that we shall, prior to execution of the Agreement(s), confer with our authorized representative(s)/agent(s) as to any revisions to the project Agreement from that of the sample Agreement. We also acknowledge and accept that if our authorized representative(s)/agent(s) executes the Agreement(s) with any such revisions, all terms and conditions of the executed Agreement shall be conclusively deemed to be executed with our authorization.
- 8. Any grant assistance received will be used for only direct eligible and allowable costs that are reasonable and necessary to implement the project(s) referenced above.
- 9. [for Recreation and Conservation Funding Board Grant Programs Only] If match is required for the grant, we understand our organization must certify the availability of match at least one month before funding approval. In addition, our organization understands it is responsible for supporting all non-cash matching share commitments to this project should they not materialize.
- 10. Our organization acknowledges that if it receives grant funds managed by the Office, the Office will pay us on only a reimbursement basis. We understand reimbursement basis means that we will only request payment from the Office after we incur grant eligible and allowable costs and pay them. The Office may also determine an amount of retainage and hold that amount until all project deliverables, grant reports, or other responsibilities are complete.
- 11. [for Acquisition Projects Only] Our organization acknowledges that any property acquired with grant assistance must be dedicated for the purposes of the grant in perpetuity unless otherwise agreed to in writing by our organization and the Office. We agree to dedicate the property in a signed "Deed of Right" for fee acquisitions, or an "Assignment of Rights" for other than fee acquisitions (which documents will be based upon the Office's standard versions of those documents), to be recorded on the title of the property with the county auditor. Our organization acknowledges that any property

- acquired in fee title must be immediately made available to the public unless otherwise provided for in policy, the Agreement, or authorized in writing by the Office Director.
- 12. [for Development, Renovation, Enhancement, and Restoration Projects Only—If our organization owns the project property] Our organization acknowledges that any property owned by our organization that is developed, renovated, enhanced, or restored with grant assistance must be dedicated for the purpose of the grant in perpetuity unless otherwise allowed by grant program policy, or Office in writing and per the Agreement or an amendment thereto.
- 13. [for Development, Renovation, Enhancement, and Restoration Projects Only–<u>If your organization DOES NOT own the property</u>] Our organization acknowledges that any property not owned by our organization that is developed, renovated, enhanced, or restored with grant assistance must be dedicated for the purpose of the grant as required by grant program policies unless otherwise provided for per the Agreement or an amendment thereto.
- 14. [Only for Projects located in Water Resources Inventory Areas 1-19 that are applying for funds from the Critical Habitat, Natural Areas, State Lands Restoration and Enhancement, Riparian Protection, or Urban Wildlife Habitat grant categories; Aquatic Lands Enhancement Account; or the Puget Sound Acquisition and Restoration program, or a Salmon Recovery Funding Board approved grant] Our organization certifies the following: the Project does not conflict with the Puget Sound Action Agenda developed by the Puget Sound Partnership under RCW 90.71.310.
- 15. This resolution/authorization is deemed to be part of the formal grant application to the Office.
- 16. Our organization warrants and certifies that this resolution/authorization was properly and lawfully adopted following the requirements of our organization and applicable laws and policies and that our organization has full legal authority to commit our organization to the warranties, certifications, promises and obligations set forth herein.

This resolution/authorization is signed and approved on behalf of the resolving body of our organization by the following authorized member(s):

Signed		
Title Interim Director, Spokane Pa	arks and Recreation	Date
On File at: City of Spokane Clerks	o Office	
This Applicant Resolution/Authoriza (Local Governments and Nonprofit	•	organization during the meeting held:
Location: City of Spokane Park Board Meeting		Date: <u>4/11/2024</u>
Washington State Attorney General	's Office	
Approved as to form <u>Buon</u> Assistant Atto	Jaller orney General	2/13/2020 Date

You may reproduce the above language in your own format; however, text may not change.



Applicant Resolution/Authorization

Organization Name (sponsor) City of Spokane Parks and Recreation Division	
Resolution No. or Document Name_ N/A	
Project(s) Number(s), and Name(s). Coeur d'Alene Park playground, restroom and access reno	

This resolution/authorization authorizes the person(s) identified below (in Section 2) to act as the authorized representative/agent on behalf of our organization and to legally bind our organization with respect to the above Project(s) for which we seek grant funding assistance managed through the Recreation and Conservation Office (Office).

WHEREAS, grant assistance is requested by our organization to aid in financing the cost of the Project(s) referenced above;

NOW, THEREFORE, BE IT RESOLVED that:

- 1. Our organization has applied for or intends to apply for funding assistance managed by the Office for the above "Project(s)."
- Our organization authorizes the following persons or persons holding specified titles/positions (and subsequent holders of those titles/positions) to execute the following documents binding our organization on the above projects:

Grant Document	Name of Signatory or Title of Person Authorized to Sign
Grant application (submission thereof)	Jason Conley, Interim Director, Spokane Parks & Recreation
Project contact (day-to-day administering of the grant and communicating with the RCO)	Nicholas Hamad, Park planning and Development Manager Spokane Parks and Recreation
RCO Grant Agreement (Agreement)	Jason Conley, Interim Director, Spokane Parks and Recreation
Agreement amendments	Jason Conley, Interim Director, Spokane Parks and Recreation
Authorizing property and real estate documents (Notice of Grant, Deed of Right or Assignment of Rights if applicable). These are items that are typical recorded on the property with	Jason Conley, Interim Director, Spokane Parks and Recreation
the county.	

The above persons are considered an "authorized representative(s)/agent(s)" for purposes of the documents indicated. Our organization shall comply with a request from the RCO to provide documentation of persons who may be authorized to execute documents related to the grant.

- 3. Our organization has reviewed the sample RCO Grant Agreement on the Recreation and Conservation Office's WEB SITE at: https://rco.wa.gov/wp-content/uploads/2019/06/SampleProjAgreement.pdf. We understand and acknowledge that if offered an agreement to sign in the future, it will contain an indemnification and legal venue stipulation and other terms and conditions substantially in the form contained in the sample Agreement and that such terms and conditions of any signed Agreement shall be legally binding on the sponsor if our representative/agent enters into an Agreement on our behalf. The Office reserves the right to revise the Agreement prior to execution.
- 4. Our organization acknowledges and warrants, after conferring with its legal counsel, that its authorized representative(s)/agent(s) have full legal authority to act and sign on behalf of the organization for their assigned role/document.
- 5. Grant assistance is contingent on a signed Agreement. Entering into any Agreement with the Office is purely voluntary on our part.
- 6. Our organization understands that grant policies and requirements vary depending on the grant program applied to, the grant program and source of funding in the Agreement, the characteristics of the project, and the characteristics of our organization.
- 7. Our organization further understands that prior to our authorized representative(s)/agent(s) executing any of the documents listed above, the RCO may make revisions to its sample Agreement and that such revisions could include the indemnification and the legal venue stipulation. Our organization accepts the legal obligation that we shall, prior to execution of the Agreement(s), confer with our authorized representative(s)/agent(s) as to any revisions to the project Agreement from that of the sample Agreement. We also acknowledge and accept that if our authorized representative(s)/agent(s) executes the Agreement(s) with any such revisions, all terms and conditions of the executed Agreement shall be conclusively deemed to be executed with our authorization.
- 8. Any grant assistance received will be used for only direct eligible and allowable costs that are reasonable and necessary to implement the project(s) referenced above.
- 9. [for Recreation and Conservation Funding Board Grant Programs Only] If match is required for the grant, we understand our organization must certify the availability of match at least one month before funding approval. In addition, our organization understands it is responsible for supporting all non-cash matching share commitments to this project should they not materialize.
- 10. Our organization acknowledges that if it receives grant funds managed by the Office, the Office will pay us on only a reimbursement basis. We understand reimbursement basis means that we will only request payment from the Office after we incur grant eligible and allowable costs and pay them. The Office may also determine an amount of retainage and hold that amount until all project deliverables, grant reports, or other responsibilities are complete.
- 11. [for Acquisition Projects Only] Our organization acknowledges that any property acquired with grant assistance must be dedicated for the purposes of the grant in perpetuity unless otherwise agreed to in writing by our organization and the Office. We agree to dedicate the property in a signed "Deed of Right" for fee acquisitions, or an "Assignment of Rights" for other than fee acquisitions (which documents will be based upon the Office's standard versions of those documents), to be recorded on the title of the property with the county auditor. Our organization acknowledges that any property

- acquired in fee title must be immediately made available to the public unless otherwise provided for in policy, the Agreement, or authorized in writing by the Office Director.
- 12. [for Development, Renovation, Enhancement, and Restoration Projects Only—If our organization owns the project property] Our organization acknowledges that any property owned by our organization that is developed, renovated, enhanced, or restored with grant assistance must be dedicated for the purpose of the grant in perpetuity unless otherwise allowed by grant program policy, or Office in writing and per the Agreement or an amendment thereto.
- 13. [for Development, Renovation, Enhancement, and Restoration Projects Only–<u>If your organization DOES NOT own the property</u>] Our organization acknowledges that any property not owned by our organization that is developed, renovated, enhanced, or restored with grant assistance must be dedicated for the purpose of the grant as required by grant program policies unless otherwise provided for per the Agreement or an amendment thereto.
- 14. [Only for Projects located in Water Resources Inventory Areas 1-19 that are applying for funds from the Critical Habitat, Natural Areas, State Lands Restoration and Enhancement, Riparian Protection, or Urban Wildlife Habitat grant categories; Aquatic Lands Enhancement Account; or the Puget Sound Acquisition and Restoration program, or a Salmon Recovery Funding Board approved grant] Our organization certifies the following: the Project does not conflict with the Puget Sound Action Agenda developed by the Puget Sound Partnership under RCW 90.71.310.
- 15. This resolution/authorization is deemed to be part of the formal grant application to the Office.
- 16. Our organization warrants and certifies that this resolution/authorization was properly and lawfully adopted following the requirements of our organization and applicable laws and policies and that our organization has full legal authority to commit our organization to the warranties, certifications, promises and obligations set forth herein.

This resolution/authorization is signed and approved on behalf of the resolving body of our organization by the following authorized member(s):

Signed		
Title Interim Director, Spokane Pa	arks and Recreation	Date
On File at: City of Spokane Clerks	o Office	
This Applicant Resolution/Authoriza (Local Governments and Nonprofit	•	organization during the meeting held:
Location: City of Spokane Park Board Meeting		Date: <u>4/11/2024</u>
Washington State Attorney General	's Office	
Approved as to form <u>Buon</u> Assistant Atto	Jaller orney General	2/13/2020 Date

You may reproduce the above language in your own format; however, text may not change.

Spokane Park Board Briefing Paper



Committee	Riverfront Park		Committee meeting date: April 8, 2024		024	
Requester	Jonathan Moog			Phone number: 509	9-625-6	6243
Type of agenda item	Consent	Discussion		○ Information	(Action
Type of contract/agreement	New Ren	newal/ext. OL	.ease	OAmendment/change of	order	Other
City Clerks file (OPR or policy #)						
Master Plan Goal, Objective, Strategy (Click HERE for link to the adopted plan)	Goal L, Objectiv	re 1		er Plan Priority Tier: Firs 71-175)	st Tier	
Item title: (Use exact language noted on the agenda)	Riverfront Park Rental Agreement with Spokane Lilac Festival Association (\$100,000) - Jonathan Moog					
Begin/end dates	Begins: 03/22/20	024	Ends:	05/19/2024	06	5/01/2525
Background/history: The Spokane Lilac Festival Association (Licensee) is hosting Lilac Brewfest, a ticketed craft beer tasting event, on May 18 at the US Pavilion. Licensee is required to utilize City's ticketing system (AXS) which will sell and collect all ticket revenue on behalf of the Licensee. Under this arrangement, the licensee is entitled to reimbursement of collected ticket revenue after deduction for fees and the venue rental cost. The maximum payout of \$100,000 is determined by venue capacity and ticket price. The actual payout will be less.						
Motion wording: Approve Riverfront Park Rental Agreement with the Spokane Lilac Festival Association						
Approvals/signatures outside Parks:	• Yes	○ No				
If so, who/what department, agency or co Name: Adriana Berndt		ne Lilac Festiv : ed@spokanel			09-535	5-4554
Distribution: Parks – Accounting Parks – Sarah Deatrich Requester: Jonathan Moog, Amy Lindsey Grant Management Department/Name:						
Fiscal impact: Expenditure	Revenue					
Amount: \$100,000		Budget code: 1400-54341-7	6901-3	34742		
Vendor:	New vendo	or				
Supporting documents: Quotes/solicitation (RFP, RFQ, RFB) Contractor is on the City's A&E Roster - C UBI: 601-164-924 Business license exp		ACH F	orms (f	contractors/consultants/ver or new contractors/consultar tificate (min. \$1 million in Ge	nts/ver	

City Clerk's No.	



CITY OF SPOKANE PARKS AND RECREATION

RIVERFRONT PARK EVENT AGREEMENT

This Agreement is made and entered into by and between the CITY OF SPOKANE PARKS AND RECREATION as ("City"), a Washington municipal corporation, and SPOKANE LILAC FESTIVAL ASSOCIATION a non-profit organization, whose address is 901 North Monroe Street, Suite 222A Spokane, Washington 99201, as ("Licensee"), individually hereafter referenced as a "party", and together as the "parties".

The parties agree as follows:

PERFORMANCE.

The City will provide use of the Riverfront Park Pavilion Amphitheater for Licensee's Spokane Lilac BrewFest May 18, 2024, in accordance with the Riverfront Reservation Contract attached as Exhibit B. Per the terms of Exhibit B, Licensee shall pay a total of \$5,025.00 for Pavilion, dumpster and fencing rental as more specifically itemized in Exhibit B. The Licensee will be using the grounds of the Pavilion to produce a ticketed craft beer tasting event that will feature breweries pouring samples of beer to attendees under a Washington State Special Occasion License. Event will also feature live music stage. Hours of the event will be Noon to 5pm. Load-in will begin at 10am. Load-out will conclude by 11pm.

- 2. <u>CONTRACT TERMS</u>. The Contract shall begin March 22, 2024, and run through May 19, 2024, unless amended by written agreement or terminated earlier under the provisions.
- 3. <u>COMPENSATION</u>. The City Shall pay Licensee a maximum amount not to exceed **ONE HUNDRED THOUSAND AND NO/100 DOLLARS (\$100,000.00)**, plus applicable tax, for everything furnished and done under this Contract. The Licensee shall pay all expenses and applicable tax prior to the City remitting proceeds from sale of tickets to Event. This is the maximum amount to be paid under this Contract for the work described in Section 1 above, and shall not be exceeded without the prior written authorization of the City in the form of an executed amendment to this Contract.
- 4. <u>PAYMENT</u>. The Licensee shall submit its applications for payment to City of Spokane Parks and Recreation Department, 808 West Spokane Falls Boulevard, 5th Floor, Spokane, Washington 99201. Payment will be made via direct deposit/ACH within forty-five (45) days after receipt of the Licensee's application except as provided by state law. If the City objects to all or any portion of the invoice, it shall notify the Licensee and pay that portion of the invoice not in dispute. In that event, the parties shall immediately make every effort to settle the disputed amount.

- 5. <u>TAXES</u>. The Licensee understands all paid admission events held at the Premises are subject to admission taxes per Spokane Municipal Code 08.03.020 unless evidence of 501(c)(3) tax-exempt status is furnished to the City thereby rendering the limited admission tax exemption set forth in SMC 08.03.020(5) applicable to this contract.
- 6. <u>COMPLIANCE WITH LAWS</u>. Each party shall comply with all applicable federal, state, and local laws and regulations.
- 7. <u>ASSIGNMENTS</u>. This Contract is binding on the parties and their heirs, successors, and assigns. Neither party may assign, transfer or subcontract its interest, in whole or in part, without the other party's prior written consent.
- 8. <u>AMENDMENTS</u>. This Contract may be amended at any time by mutual written agreement.
- 9. <u>ANTI-KICKBACK</u>. No officer or employee of the City of Spokane, having the power or duty to perform an official act or action related to this Contract shall have or acquire any interest in the Contract, or have solicited, accepted or granted a present or future gift, favor, service or other thing of value from or to any person involved in this Contract.
- 10. <u>TERMINATION</u>. Either party may terminate this Contract by thirty (30) days written notice to the other party. In the event of such termination, the City shall pay the Licensee for all work previously authorized and performed prior to the termination date.
- 11. <u>INSURANCE</u>. During the term of the Agreement, the Licensee shall maintain in force at its own expense, the following insurance coverages:
- A. Worker's Compensation Insurance in compliance with RCW 51.12.020, which requires subject employers to provide workers' compensation coverage for all their subject workers; and
- B. General Liability Insurance on an occurrence basis, with a combined single limit of not less than \$1,000,000 each occurrence for bodily injury and property damage. It shall include contractual liability coverage for the indemnity provided under this contract. It shall provide that the City, its officers and employees are additional insureds, but only with respect to the Contractor's services to be provided under this contract;
 - i. Acceptable supplementary Umbrella insurance coverage, combined with the Licensee's General Liability insurance policy must be a *minimum* of \$1,000,000, in order to meet the insurance coverages required under this Contract;
- C. Automobile Liability Insurance with a combined single limit, or the equivalent of not less than \$1,000,000 each accident for bodily injury and property damage, including coverage for owned, hired and non-owned vehicles.

There shall be no cancellation, material change, reduction of limits or intent not to renew the insurance coverage(s) without sixty (60) days written notice from the Licensee or its insurer(s) to the City. As evidence of the insurance coverage(s) required by this Agreement, the Licensee shall furnish acceptable Certificates of Insurance (COI) to the City at the time it returns this signed Agreement. The certificate shall specify the City of Spokane as "Additional Insured" specifically for Licensee's services under this Agreement, as well as all of the parties who are additional insureds, and include applicable policy endorsements, the sixty (60) day cancellation

clause, and the deduction or retention level. The Licensee shall be financially responsible for all pertinent deductibles, self-insured retentions, and/or self-insurance.

- 12. INDEMNIFICATION. The Licensee shall defend, indemnify, and hold the City and its officers and employees harmless from all claims, demands, or suits at law or equity asserted by third parties for bodily injury (including death) and/or property damage which arise from the Licensee's negligence or willful misconduct under this Agreement, including attorneys' fees and litigation costs; provided that nothing herein shall require a Licensee to indemnify the City against and hold harmless the City from claims, demands or suits based solely upon the negligence of the City, its agents, officers, and employees. If a claim or suit is caused by or results from the concurrent negligence of the Licensee's agents or employees and the City, its agents, officers and employees, this indemnity provision shall be valid and enforceable to the extent of the negligence of the Licensee, its agents or employees. The Licensee specifically assumes liability and agrees to defend, indemnify, and hold the City harmless for actions brought by the Licensee's own employees against the City and, solely for the purpose of this indemnification and defense, the Licensee specifically waives any immunity under the Washington State industrial insurance law, or Title 51 RCW. The Licensee recognizes that this waiver was specifically entered into pursuant to the provisions of RCW 4.24.115 and was the subject of mutual negotiation. The indemnity and agreement to defend and hold the City harmless provided for in this section shall survive any termination or expiration of this agreement.
- 13. <u>DEBARMENT AND SUSPENSION</u>. The Licensee has provided its certification that it is in compliance with and shall not contract with individuals or organizations which are debarred, suspended, or otherwise excluded from or ineligible from participation in Federal Assistance Programs under Executive Order 12549 and "Debarment and Suspension", codified at 29 CFR part 98.
- 14. <u>SEVERABILITY</u>. In the event any provision of this Contract should become invalid, the rest of the Contract shall remain in full force and effect.
- 15. <u>STANDARD OF PERFORMANCE</u>. The silence or omission in the Contract regarding any detail required for the proper performance of the work, means that the Licensee shall perform the best general practice.
- 16. <u>NONDISCRIMINATION</u>. No individual shall be excluded from participation in, denied the benefit of, subjected to discrimination under, or denied employment in the administration of or in connection with this Contract because of age, sex, race, color, religion, creed, marital status, familial status, sexual orientation including gender expression or gender identity, national origin, honorably discharged veteran or military status, the presence of any sensory, mental or physical disability, or use of a service animal by a person with disabilities. The Licensee agrees to comply with, and to require that all subcontractors comply with, Section 504 of the Rehabilitation Act of 1973 and the Americans with Disabilities Act, as applicable to the Licensee.
- 17. <u>BUSINESS REGISTRATION REQUIREMENT</u>. Section 8.01.070 of the Spokane Municipal Code states that no person may engage in business with the City without first having obtained a valid annual business registration. The Licensee shall be responsible for contacting the State of Washington Business License Services at www.dor.wa.gov or 360-705-6741 to obtain a business registration. If the Licensee does not believe it is required to obtain a business registration, it may contact the City's Taxes and Licenses Division at (509) 625-6070 to request an exemption status determination.

- 18. <u>AUDIT / RECORDS</u>. The Licensee and its subcontractors shall maintain for a minimum of three (3) years following final payment all records related to its performance of the Contract. The Licensee and its subcontractors shall provide access to authorized City representatives, at reasonable times and in a reasonable manner to inspect and copy any such record. In the event of conflict between this provision and related auditing provisions required under federal law applicable to the Contract, the federal law shall prevail.
- 19. <u>CONFIDENTIALITY/PUBLIC RECORDS</u>. Notwithstanding anything to the contrary, City will maintain the confidentiality of Licensee's materials and information only to the extent that is legally allowed in the State of Washington. City is bound by the State Public Records Act, RCW Ch. 42.56. That law presumptively makes all records in the possession of the City public records which are freely available upon request by anyone. In the event that City gets a valid public records request for Licensee's materials or information and the City determines there are exemptions only the Licensee can assert, City will endeavor to give Licensee notice. Licensee, at its own expense, will be required to go to Court to get an injunction preventing the requested records. In the event that Licensee does not get a timely injunction preventing the release of the records, the City will comply with the Public Records Act and release the records.
- 20 <u>DISPUTES</u>. This Contract shall be performed under the laws of the State of Washington. Any litigation to enforce this Contract or any of its provisions shall be brought in Spokane County, Washington.

SPOKANE LILAC FESTIVAL ASSOCIATION	CITY OF SPOKANE PARKS AND RECREATION				
By Signature Date	By				
J	J				
Type or Print Name	Type or Print Name				
Title	Title				
Attest:	Approved as to form:				
City Clerk	Assistant City Attorney				
Attachments that are part of this Agreement					

24-049

Exhibit A – Certification Regarding Debarment Exhibit B – Riverfront Reservation Contract

EXHIBIT A

CERTIFICATION REGARDING DEBARMENT, SUSPENSION, INELIGIBILITY AND VOLUNTARY EXCLUSION

- 1. The undersigned (i.e., signatory for the Subrecipient / Contractor / Consultant) certifies, to the best of its knowledge and belief, that it and its principals:
 - a. Are not presently debarred, suspended, proposed for debarment, declared ineligible, or voluntarily excluded from covered transactions by any federal department or agency;
 - b. Have not within a three-year period preceding this contract been convicted or had a civil judgment rendered against them for commission of fraud or a criminal offense in connection with obtaining, attempting to obtain, or performing a public (federal, state, or local) transaction or contract under a public transaction; violation of federal or state antitrust statutes or commission of embezzlement, theft, forgery, bribery, falsification or destruction of records, making false statements, tax evasion, receiving stolen property, making false claims, or obstruction of justice;
 - c. Are not presently indicted or otherwise criminally or civilly charged by a government entity (federal, state, or local) with commission of any of the offenses enumerated in paragraph (1)(b) of this certification; and,
 - d. Have not within a three-year period preceding this contract had one or more public transactions (federal, state, or local) terminated for cause or default.
- The undersigned agrees by signing this contract that it shall not knowingly enter into any lower tier covered transaction
 with a person who is debarred, suspended, declared ineligible, or voluntarily excluded from participation in this covered
 transaction.
- 3. The undersigned further agrees by signing this contract that it will include the following clause, without modification, in all lower tier covered transactions and in all solicitations for lower tier covered transactions:

Certification Regarding Debarment, Suspension, Ineligibility and Voluntary Exclusion – Lower Tier Covered Transactions

- 1. The lower tier contractor certified, by signing this contract that neither it nor its principals is presently debarred, suspended, proposed for debarment, declared ineligible, or voluntarily excluded from participation in this transaction by any federal department or agency.
- 2. Where the lower tier contractor is unable to certify to any of the statements in this contract, such contractor shall attach an explanation to this contract.
- 4. I understand that a false statement of this certification may be grounds for termination of the contract.

Name of Subrecipient / Contractor / Consultant (Type or Print)	Program Title (Type or Print)
Name of Certifying Official (Type or Print)	Signature
Title of Certifying Official (Type or Print)	Date (Type or Print)

EXHIBIT B



Riverfront Spokane City of Spokane 808 W Spokane Falls Blvd Spokane, WA 99201 509-625-6617

GROUP RESERVATION CONTRACT

Spokane Lilac BrewFest

2500

Event Date: Saturday, May 18, 2024 **Reservation Number:** 2831-65-65-8191

Event Costs Due: \$5,025.00

Estimated Attendance:

Spokane Lilac Festival Association 901 N Monroe St. Suite 222A Spokane WA, 99201 Attn: Adriana Berndt (509) 998-5540 ed@spokanelilacfestival.org

An on-site coordinator is provided to greet you upon arrival and help you with setup. No vehicles are allowed to enter the park unless arranged no less than 72 hours prior to arrival.

EVENT DESCRIPTION

The Licensee will be using the grounds of the Pavilion to produce a ticketed 30 craft beer tasting event that will feature breweries pouring samples of beer to attendees under a Washington State Special Occasion License. Event will also feature live music stage. Hours of the event will be Noon to 5pm. Load-in will begin at 10am. Load-out will conclude by 11pm.

CANCELLATION POLICY

A refund of venue rental fees shall be made only if written notice of cancellation is received by Riverfront Park at least sixty (60) days prior to the date of the event. Events booked within 60 days will not be eligible for refunds. For outdoor events, upon written request, Riverfront Park will allow cancellations and a full refund if the air quality index is in the Unhealthy – Hazardous (151 - 500) range.

INDEMIFICATION

Licensee shall defend, indemnify, and hold the City and its officers and employees harmless from all claims, demands, or suits at law or equity asserted by third parties for bodily injury (including death) and/or property damage which arise from Licensee's negligence or willful misconduct under this Agreement, including attorneys' fees and litigation costs; provided that nothing herein shall require Licensee to indemnify the City against and hold harmless the City from claims, demands or suits based solely upon the negligence of the City, its agents, officers, and employees. If a claim or suit is caused by or results from the concurrent negligence of Licensee's agents or employees and the City, its agents, officers and employees, this indemnity provision shall be valid and enforceable to the extent of the negligence of Licensee, its agents or employees. Licensee specifically assumes liability and agrees to defend, indemnity, and hold the City harmless for actions brought by Licensee's own employees against the City and, solely for the purpose of this indemnification and defense, Licensee specifically waives any immunity under the Washington State industrial insurance law, or Title 51 RCW. Licensee recognizes that this waiver was specifically entered into pursuant to the provisions of RCW 4.24.115 and was the subject of mutual negotiation. The indemnity and agreement to defend and hold the City harmless provided for in this section shall survive any termination or expiration of this agreement.

INSURANCE

Automobile Liability Insurance is required for events with vehicles entering the park with the following coverage limits: Automobile Liability Insurance with a combined single limit, or the equivalent of not less than \$500,000.00 each accident for Bodily Injury and Property Damage, including coverage for owned, hired or non-owned vehicles. There shall be no cancellation, material change, reduction of limits or intent not to renew the insurance coverage(s) without sixty (60) days written notice from the Licensee or its insurer(s) to the City. As evidence of the insurance coverage(s) required by this Agreement, the Licensee shall furnish acceptable Certificates of Insurance (COI) to the City at the time it returns this signed Agreement. The certificate shall specify the City of Spokane as "Additional Insured" as well as all of the parties who are additional insureds, and include applicable policy endorsements, the sixty (60) day cancellation clause, and the deduction or retention level. The Licensee shall be financially responsible for all pertinent deductibles, self-insured retentions, and/or self-insurance.

1/8

	UB
Initial:	

		EVENT SC	HEDULE			
Activity	Date/Time					
:						
_		SPACES RE	ESERVED			
Date	Time	Room		Usage		
5/18/2024	All Day	Pavilion Amphitheater				
		SPACE R	ENTAL			
Date	Time	Room	Usage	Price	Discount	Total
5/18/2024	All Day	Pavilion Amphitheater		\$5,700.00	\$1,425.00	\$4,275.00
			Subtotal			\$5,700.00
			Less Dis	scounts		\$1,425.00
			2023 Non-Pr	ofit: Public Fundraiser	\$1,425.00	
			Rental Total			\$4,275.00
		ITEM CH	ARGES			
Events						
<u>Time</u>	<u>ltem/Title</u>	Qty/Price		<u>Subtotal</u>		<u>Total</u>
	20yd Dumpster	1 Each @ \$45	50.00/Each	\$450.00		\$450.00
	8' Event Fence	25 Each @ \$1	I2.00/Each	\$300.00		\$300.00
			Subtotal			\$750.00
			Events Total:			\$750.00
			Item Charges	Total		\$750.00
		EVENT SU	IMMARY			
		<u> </u>	Event Charge	s		\$6,450.00
			Less Dis			\$1,425.00
			2023 Non-Pi	rofit: Public Fundraiser	\$1,425.00	
			Subtotal			\$5,025.00

EVENT TOTAL

ab

\$5,025.00

2/8

Riverfront Spokane:

By: note & Paul

Title: Event Manager

Date: 3/22/2024

Riverfront Spokane

808 W Spokane Falls Blvd.

Spokane, WA 99201

509-625-6617

RiverfrontSpokane.org

LICENSEE:

By: Adriana Berndt

Title: __Executive Director

Date: 3/22/2024

Vendor Name: Spokane Lilac Festival Association

Vendor Address:

901 N. Monroe St., Suite 222A

Vendor Phone: (509) 998-5540

developmentdirector@spokanelilacfest

Vendor E-Mail: ival.org

3/8 Initial: _____

EXHIBIT A TERMS AND CONDITIONS FOR RIVERFRONT PARK – PUBLIC AND PRIVATE EVENTS

This statement of Terms and Conditions relates to the non-exclusive revocable license to use specific area(s) and facilities ("Premises") of Riverfront Park located at 507 North Howard Street, Spokane, Washington 99201, for the subject event between the CITY OF SPOKANE PARKS AND RECREATION DEPARTMENT, as "The City," and the party identified on the associated Riverfront Park Use Agreement or Group Reservation Contract, hereinafter referred to as "Licensee." To the extent terms vary or are in conflict between this document and the Riverfront Park Use Agreement or contract, if applicable, the terms of the Riverfront Park Use Agreement or contract shall govern.

EVENTS IN RIVERFRONT PARK

These Terms and Conditions apply to all special uses which are staged within the boundaries of Riverfront Park, or have impact upon its property and/or facilities. It is the sole responsibility of Licensee to ensure participants have knowledge of and are in compliance with the following Terms and Conditions.

LAWS, RULES, & REGULATIONS

Licensee may use the Premises during such times and for the purposes set forth in the associated Use Agreement or Group Reservation Contract and at no other time and for no other purpose without the City's prior written consent. Licensee shall comply with all Laws applicable to Licensee, the Premises, this License Agreement and Licensee's activities and obligations hereunder, and shall have the sole responsibility for costs, fees, or expenses associated with such compliance. As used herein, the term "Laws" shall mean any and all statutes, laws, ordinances, codes, rules or regulations or any order, decision, injunction, judgment, award or decree of any public body or authority having jurisdiction over Licensee, the Premises, this Agreement, and/or Licensee's obligations under this License Agreement. If any governmental license or permit is required or

desirable for the proper and lawful conduct of Licensee's activities in or on the Premises, or if the failure to secure such a license or permit might in any way affect the City, then Licensee, at Licensee's sole cost and expense, shall procure and thereafter maintain such license or permit and submit the same to inspection by the City. Licensee, at Licensee's sole cost and expense, shall at all times comply with the requirements of each such license or permit.

CONDITION OF PREMISES

Licensee has inspected the Premises, accepts its condition and agrees that there are no repairs, changes, or modifications to be made to the Premises by the City to accommodate Licensee's intended use of the Premises. Licensee accepts the Premises "as is," subject to all existing liens, encumbrances and other matters of record and all zoning and building regulations which affect the Premises. Licensee acknowledges that the City, its agents, officers or employees have not made any representations or warranty with respect to the Premises or the suitability for Licensee's intended use and that no representations or warranty have been made as to the state of construction or repair of the Premises.

SITE PLAN

Depending on the nature of the event, a site plan may be required. If an activity interferes with normal park operations or requires special arrangements, including, but not limited to additional power, potable water, fencing, vendor information booths, tents, canopies, stages, air inflated balloon or characters, first-aid stations, lost & found areas, portable restrooms, vehicles on site, temporary concession booths, beverage gardens and/or temporary reduction of irrigation park grounds, or additional on-site signs or banners, a site plan will be required. All canopies, tents, inflatables and other similar structures MUST be secured by weights. NO STAKES ALLOWED. A site plan must show the

Updated March 2023

 $d\mathcal{B}$

Initial:

4/8

locations of all elements of the activity. This plan may need the approval of other city and county departments and/or agencies. The City always retains the right to alter site plans if, in the opinion of park management, certain grounds/facility conditions cannot support the special use as planned or if the set up interferes with normal park operations.

RUNS, WALK, & RACES

The City reserves the right to change the routes of runs/walks/races if, at the discretion of the City, the route interferes with normal park operations, raises public safety concerns or the turf conditions cannot support the event. Participants must stay on pathways in the park. The City encourages the use of cones, free standing signage, and volunteers to make sure participants stay on course. Signs are not allowed to be nailed, stapled, or bungee corded to trees, buildings, light poles, or road signs, and/or stakes driven into the ground, and/or the marking of any pavement or hard surface. Any marking used to designate the route must be removed at the conclusion of the event.

VEHICLES IN THE PARK

Private vehicles are not allowed in Riverfront Park without a valid vehicle permit. Vehicle permits may be obtained by contacting your event manager. All vehicles related to an event must have a vehicle permit displayed in the front window when on park property. Proof of insurance may be requested before vehicle permits are issued. Vehicles may not remain on Riverfront Park grounds during an event unless stated on an approved facility use agreement and vehicle permit. To remain on site a vehicle must: 1) have a vehicle permit in front window; 2) be shown on the site plan; and 3) must not interfere with normal park operations. A \$25.00 fee will be issued to vehicles found on park grounds without proper vehicle permits or if the vehicle is located in an unauthorized location. Vehicles may also be impounded at the owner's expense. All damages to park grounds or facilities that have been caused by vehicles will be billed directly to Licensee.

INSURANCE REQUIREMENTS

For public and private events with over 200 attendees, a Certificate of Insurance (COI) will be required before a final permit is approved. The Licensee is required to provide a COI which shows \$1 million in worker's compensation, general liability insurance, and automobile insurance and a policy endorsement which names the City of Spokane (808 W. Spokane Falls Blvd., Spokane, WA 99201) as additional insured. A. Worker's Compensation Insurance in compliance with RCW 51.12.020, which requires subject employers to provide workers' compensation coverage for all their subject workers;

B. General Liability Insurance on an occurrence basis with a combined single limit of not less than \$1,000,000 each occurrence for Bodily Injury and Property Damage. It shall provide that the City, its agents, officers and employees are Additional Insureds but only with respect to the Consultant's services to be provided under this Agreement; and C. Automobile Liability Insurance with a combined single limit, or the equivalent of not less than \$1,000,000 each accident for Bodily Injury and Property Damage, including coverage for owned, hired or nonowned vehicles.

There shall be no cancellation, material change, reduction of limits or intent not to renew the insurance coverage(s) without thirty (30) days written notice from the Consultant or its insurer(s) to the City. As evidence of the insurance coverages required by this Agreement, the Consultant shall furnish an acceptable Certificate of Insurance (COI) to the City at the time the Consultant returns the signed Agreement.

FOOD & BEVERAGE EXCLUSIVITY

Riverfront Park has an exclusive service provider for select concession food and beverage operations, alcohol sales and service and catering at the U.S. Pavilion, Looff Carrousel and Numerica Skate Ribbon and SkyRide.

Updated March 2023

BEVERAGE SALES

Riverfront Spokane is the exclusive provider of all non-alcoholic beverages in Riverfront Park. Non-alcoholic beverage sales and/or sampling may not occur without written approval by Park management.

ALCOHOL POLICY

The procurement and distribution of alcoholic beverages within Riverfront Spokane outdoor venues is subject to review and approval of Riverfront management and the Washington State Liquor and Cannabis Board (WSLCB). Licensees must be granted a permit through the WSLCB that must be displayed on premise throughout the duration of the special event. Additionally, licensee must obtain a special event permit thought the Spokane Fire Department and work collaboratively with park management and rangers on security plans to ensure proper public safety protocols are implemented.

TOBACCO-FREE PARK ZONES POLICY

In September 2009, the Spokane Parks and Recreation Board established a Tobacco-Free Zones policy for Spokane Parks and Recreation Areas and Facilities. This policy requires that tobacco-free zones be established at large public events conducted in Parks and Recreation areas and/or facilities. Rules of procedure include, but are not limited to the following: 1) tobacco-free zones areas are established where children recreate such as playgrounds, swimming pools, splash pads, picnic shelters, park restrooms, skate parks, formal gardens, etc.; 2) a current list of community events where tobacco use will be restricted is available through the Riverfront Park Special Events coordinator (other events may be added as appropriate); 3) the Spokane Parks and Recreation Department will provide and install standardized tobacco-free one signs when required; 4) temporary event signage will be the responsibility of the event licensee; 5) the promotion of tobacco based products is prohibited at all park properties and events conducted on park property; 6) each and every request for an event permit will require a review of the Tobacco policy with the user group; and 7) enforcement of this policy will be self-directed and by peer pressure influence. Voluntary compliance will be encouraged through signage, educational material and public information releases. The entire Tobacco-Free Zone Policy is available through the Riverfront Park events office.

GARBAGE, WASTE WATER, & GARABGE DISPOSAL

Site plans must include plans for the disposal of excess garbage or other waste directly related to the event. Storm drains, man holes, restrooms, grass/shrubbery or the river are not to be used for this disposal. Proper disposal methods will be strictly enforced. Licensee will be charged for disposal of waste or any damage which occurs as a result of improper disposal.

PERSONNEL & EQUIPMENT

Depending on the nature of the event, extra services, including security personnel or additional equipment may be required. The cost will be paid by the licensee. All extra services must be requested no later than 21 working days prior to the event. If available, extra services/equipment requested less than 10 days prior to the event will be charged at twice the regular rate.

RESTROOMS

While many areas of Riverfront Park are equipped with restroom facilities, these may not be adequate for large events. The County Health Department advises to have one (1) portable restroom for every 250 people. The number and location of portable restrooms will be determined by the Park's Event Manager. Five percent (5%) of all portable rest rooms must be ADA approved. Licensee is solely responsible for the expense of portable restroom(s).

MUSIC/PUBLIC ADDRESS SYSTEMS/NOISE ORDINANCE

P.A. systems cannot be used after 10:00 p.m. unless a variance has been granted by the City of Spokane Code Enforcement office and Riverfront

Updated March 2023

aB

Initial:

6/8

Park management. The City retains the right to control the P.A. volume. When music or a public address system is necessary for a special use activity, manager approval is necessary and the licensee is responsible to: 1) get proper approval from the Park and City of Spokane Code Enforcement office; 2) use professional audio I stage technicians; 3) adhere to "start/end" times; 4) ensure the use of approved staging; 5) provide all extra services and equipment as necessary; and 6) inappropriate language or actions may result in the privilege being revoked.

PUBLIC ACCESS/GREEN SPACE

It is the desire of the City to maintain free public access to Riverfront Park facilities and grounds. However, under certain circumstances, restricting public access to park facilities and areas may be allowed. It is the licensee's responsibility to provide appropriate signs directing the public to alternate pathways away from any limited access areas. Spokane Parks and Recreation Department desires to maintain all city parks as open green spaces. To accomplish this, Riverfront Park may have limited scheduling to allow time for re-seeding, watering and growing time. Scheduling shall reflect a policy to minimize impact and maximize renovation and growing time.

NONDISCRIMINATION

No individual shall be excluded participation in, denied the benefit of, subjected to discrimination under, or denied employment in the administration of or in connection with this Agreement because of age, sex, race, color, religion, creed, marital status, familial status, sexual orientation including gender expression or gender identity, national origin, honorably discharged veteran or military status, the presence of any sensory, mental or physical disability, or use of a service animal by a person with disabilities. The Licensee agrees to comply with, and to require that all subcontractors comply with, Section 504 of the Rehabilitation Act of 1973 and the Americans with Disabilities Act, as applicable to the Licensee.

DAMAGES

Licensee shall not cause or permit anything to be done to injure, mark, or in any manner deface the Premises or any equipment located on the Premises. Licensee shall keep the Premises and facilities clean and safe from damage. In the event of damage to the Premises or equipment, the Licensee shall pay to the City, on demand, the sums needed to fully restore the Premises or equipment, or repair the damage. The damage shall include crowd damage as a result of failure to maintain order, and / or failure to have a sufficient security force in place necessary to maintain order.

AGREEMENT SUSPENDED

In the event of impossibility or impracticality of the event/activity because the Premises or any part is destroyed or damaged or rendered unfit for occupancy or in case of emergency or strike, this Agreement shall at the option of the City be suspended and the City shall return to the Licensee any advance payment without further liability or obligation. The Licensee waives all rights of actions against the City for loss of use of the Premises, including consequential losses, due to fire or other hazards, however caused.

APPEALS

All restrictions, conditions and fees, or the denial of a permit may be appealed to the Riverfront Park Director or designee. Appeals must be at least thirty (30) days in advance of the activity and must be in writing. The name, address and phone number of the applicant; name of the activity, a description of the proposed activity, date of the requested usage and the nature of the appeal must all be on the appeal request. Your park representative will make every attempt to be in contact with you within 10 working days with the results of the appeals process.

INDEMNIFICATION

7/8

Licensee shall defend, indemnify, and hold the City and its officers and employees harmless from all claims, demands, or suits at law or equity asserted by third parties for bodily injury

Updated March 2023

 $d\mathcal{B}$

Initial:

(including death) and/or property damage which arise from Licensee's negligence or willful misconduct under this Agreement, including attorneys' fees and litigation costs; provided that nothing herein shall require Licensee to indemnify the City against and hold harmless the City from claims, demands or suits based solely upon the negligence of the City, its agents, officers, and employees. If a claim or suit is caused by or results from the concurrent negligence of Licensee's agents or employees and the City, its agents, officers and employees, this indemnity provision shall be valid and enforceable to the extent of the negligence of Licensee, its agents or employees. Licensee specifically assumes liability and agrees to defend, indemnity, and hold the City harmless for actions brought by Licensee's own employees against the City and, solely for the purpose of this indemnification and defense, Licensee specifically waives any immunity under the Washington State industrial insurance law, or Title 51 RCW. Licensee recognizes that this waiver was specifically entered into pursuant to the provisions of RCW 4.24.115 and was the subject of mutual negotiation. The indemnity and agreement to defend and hold the City harmless provided for in this section shall survive any termination or expiration of this agreement.

CONTRACT DOCUMENTS

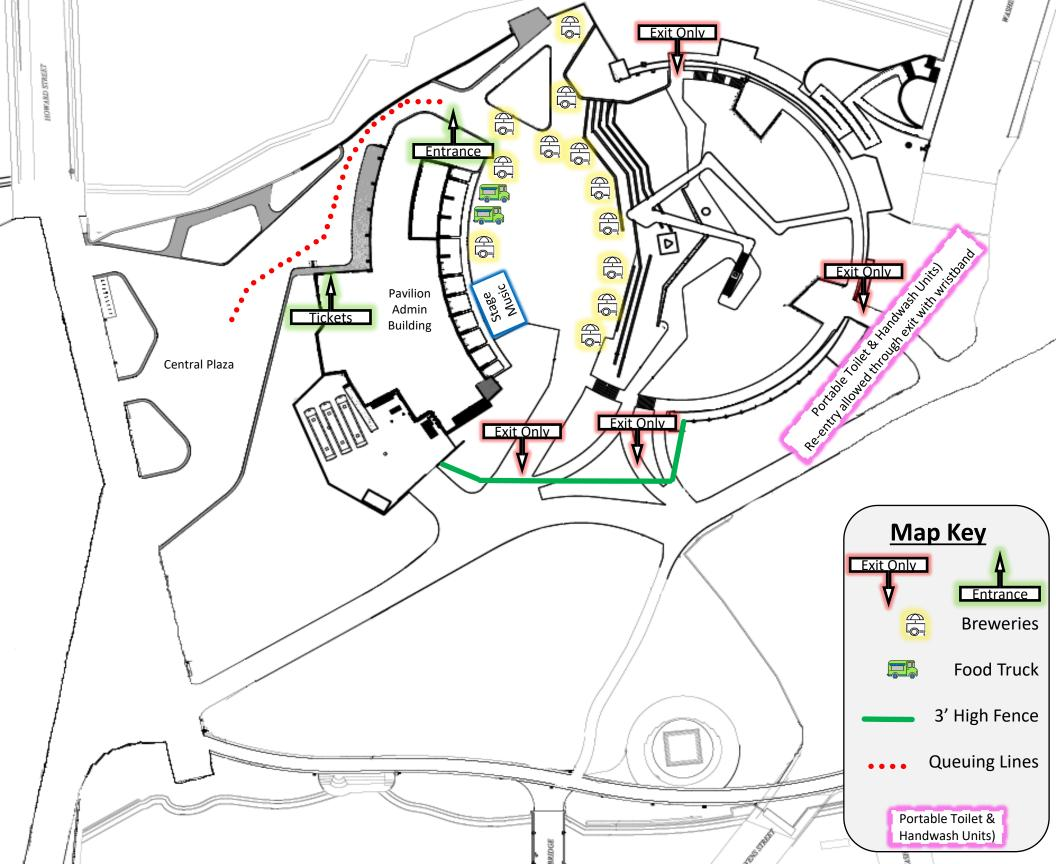
This statement of Terms and Conditions and the Licensee's associated Use Agreement or Group Reservation Contract comprise the complete understanding between the parties.

Updated March 2023

Initial:

lB

8/8



License Information: New search Back to results Entity name: SPOKANE LILAC FESTIVAL ASSOCIATION **Business name:** SPOKANE LILAC FESTIVAL ASSOCIATION Entity type: Nonprofit Corporation UBI#: 601-164-924 Business ID: 001 Location ID: 0001 Location: Active Location address: 901 N MONROE ST STE 222A SPOKANE WA 99201-2158 Mailing address: 901 N MONROE ST STE 222A SPOKANE WA 99201-2158 Excise tax and reseller permit status: Click here Secretary of State status: Click here **Endorsements** Endorsements held at this location Details First issuance date License # Count Status Expiration date Spokane Nonprofit Business T12027240BUS Active Dec-31-2024 Oct-15-2012 Governing People May include governing people not registered with Secretary of State Governing people Title EXECUTIVE DIRECTOR BERNDT, ADRIANA

Office Manager

KOTTWITZ, STACEY



CERTIFICATE OF LIABILITY INSURANCE

CVANZANTEN

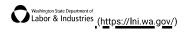
DATE (MM/DD/YYYY)
2/27/2024

SPOKLIL-01

THIS CERTIFICATE IS ISSUED AS A MATTER OF INFORMATION ONLY AND CONFERS NO RIGHTS UPON THE CERTIFICATE HOLDER. THIS CERTIFICATE DOES NOT AFFIRMATIVELY OR NEGATIVELY AMEND, EXTEND OR ALTER THE COVERAGE AFFORDED BY THE POLICIES BELOW. THIS CERTIFICATE OF INSURANCE DOES NOT CONSTITUTE A CONTRACT BETWEEN THE ISSUING INSURER(S), AUTHORIZED REPRESENTATIVE OR PRODUCER, AND THE CERTIFICATE HOLDER.

IMPORTANT: If the certificate holder is an ADDITIONAL INSURED, the policy(ies) must have ADDITIONAL INSURED provisions or be endorsed. If SUBROGATION IS WAIVED, subject to the terms and conditions of the policy, certain policies may require an endorsement. A statement on this certificate does not confer rights to the certificate holder in lieu of such endorsement(s).

tł	is certificate does not confer rights to	the	cert	ificate holder in lieu of su).			
PRO	DUCER				CONTAC NAME:	CT				
	International Northwest LLC Box 3144					o, Ext): (509) 7	747-3121	FAX (A/C, No)	(509)	623-1073
	kane, WA 99220				E-MAIL ADDRES	ss: nowspki	info@hubin	ternational.com		
Ō								RDING COVERAGE		NAIC #
					INSURF			nnity Insurance Com	pany	18058
INSL	IRED				INSURE				,	
	Spokane Lilac Festival Asso	oioti	on		INSURE					
	901 N Monroe St, Suite 222A		OII		INSURE					
	Spokane, WA 99201				INSURE					
					INSURE					
	VERAGES CER	TIF1/	~ A T	NUMBER:	INSURE	KF:		DEVICION NUMBER.		
	HIS IS TO CERTIFY THAT THE POLICIE				LIAVE D	EEN ICCUED		REVISION NUMBER:	THE DO	LICY DEDIOD
١N	IDICATED. NOTWITHSTANDING ANY R	EQUI	REMI	ENT, TERM OR CONDITION	N OF A	NY CONTRA	CT OR OTHER	R DOCUMENT WITH RESP	ECT TO	WHICH THIS
С	ERTIFICATE MAY BE ISSUED OR MAY	PER	TAIN,	THE INSURANCE AFFORI	DED BY	THE POLIC	IES DESCRIB	SED HEREIN IS SUBJECT	TO ALL	THE TERMS,
INSR	XCLUSIONS AND CONDITIONS OF SUCH		SUBR		BEEN F	POLICY EFF	PAID CLAIMS.			
LTR	TYPE OF INSURANCE	INSD	WVD	POLICY NUMBER		(MM/DD/YYYY)	(MM/DD/YYYY)	LIM	TS	1,000,000
Α	X COMMERCIAL GENERAL LIABILITY							EACH OCCURRENCE DAMAGE TO RENTED	\$	<u> </u>
	CLAIMS-MADE X OCCUR	X	X	PHPK2579282		9/1/2023	9/1/2024	PREMISES (Ea occurrence)	\$	100,000
								MED EXP (Any one person)	\$	5,000
								PERSONAL & ADV INJURY	\$	1,000,000
	GEN'L AGGREGATE LIMIT APPLIES PER:							GENERAL AGGREGATE	\$	2,000,000
	X POLICY PRO- JECT LOC							PRODUCTS - COMP/OP AGG	\$	2,000,000
	OTHER:							WA STOP GAP	\$	1,000,000
Α	AUTOMOBILE LIABILITY							COMBINED SINGLE LIMIT (Ea accident)	\$	1,000,000
	X ANY AUTO			PHPK2579282		9/1/2023	9/1/2024	BODILY INJURY (Per person)	\$	
	OWNED SCHEDULED AUTOS						BODILY INJURY (Per accident) \$		
	HIRED AUTOS ONLY NON-OWNED AUTOS ONLY							PROPERTY DAMAGE (Per accident)	\$	
	NOTES SINE!								\$	
Α	X UMBRELLA LIAB X OCCUR							EACH OCCURRENCE	\$	1,000,000
	EXCESS LIAB CLAIMS-MADE			PHUB873646	9/1/2023	9/1/2024	AGGREGATE	\$	1,000,000	
	DED X RETENTION\$ 10,000							NOCKEONIE	\$	
	WORKERS COMPENSATION AND EMPLOYERS' LIABILITY							PER OTH- STATUTE ER	Ψ	
	AND EMPLOYERS' LIABILITY ANY PROPRIETOR/PARTNER/EXECUTIVE							E.L. EACH ACCIDENT	\$	
	OFFICER/MEMBER EXCLUDED? (Mandatory in NH)	N/A						E.L. DISEASE - EA EMPLOYE		
	If yes, describe under DESCRIPTION OF OPERATIONS below							E.L. DISEASE - POLICY LIMIT		
	DESCRIPTION OF OPERATIONS DEIOW							E.L. DISEASE - POLICY LIMIT	\$	
City	CRIPTION OF OPERATIONS / LOCATIONS / VEHIC of Spokane is listed as an Additional In	Sure	ACORE d for) 101, Additional Remarks Schedu the Spokane Lilac Festival	ile, may b I Torch	e attached if moi light Parade	re space is requir in May 18th, 2	red) 2024		
	•			·						
CE	RTIFICATE HOLDER				CANC	ELLATION				
						ESCRIBED POLICIES BE				
	City of Spokane							IEREOF, NOTICE WILL CY PROVISIONS.	RF DE	LIVERED IN
808 Spokane Falls Blvd										
	Spokane, WA 99201				AUTHO	RIZED REPRESE	NTATIVE			
			AUTHORIZED REPRESENTATIVE							



Contractors

SPOKANE LILAC FESTIVAL ASSOCIA

Owner or tradesperson EARL EDWARDS

Doing business as

SPOKANE LILAC FESTIVAL ASSOCIA

901 N MONROE ST STE 222 SPOKANE, WA 99201-2158

WA UBI No.

601 164 924

Governing persons

EARL D
EDWARDS
CHRISTINE LEVA;
JAMES H PATTON;
JOAN PETOW;
CECELIA STEPHENS;
MARILYN THORDARSON;
JAMES E TINDLE;
ARNE WEINMAN;

Account is current.

Certifications & Endorsements

OMWBE Certifications

No active certifications exist for this business.

Apprentice Training Agent

No active Washington registered apprentices exist for this business. Washington allows the use of apprentices registered with Oregon or Montana. Contact the Oregon Bureau of Labor & Industries or Montana Department of Labor & Industry to verify if this business has apprentices.

Workers' Comp

Do you know if the business has employees? If so, verify the business is up-to-date on workers' comp premiums.

L&I Account ID

588.676-01

Doing business as

SPOKANE LILAC FESTIVAL ASSOCIA

Estimated workers reported

Quarter 4 of Year 2023 "1 to 3 Workers"

L&I account contact

T2 / LIUBOU GARCIA (360) 902-4652 - Email: GAIL235@Ini.wa.gov

Public Works Requirements

Verify the contractor is eligible to perform work on public works projects.

Required Training- Effective July 1, 2019

Needs to complete training.

Contractor Strikes

No strikes have been issued against this contractor.

Contractors not allowed to bid

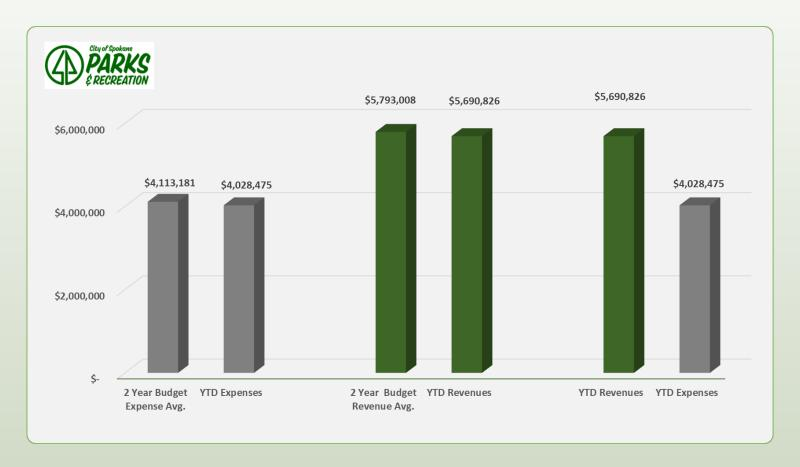
No debarments have been issued against this contractor.

Workplace Safety & Health

Check for any past safety and health violations found on jobsites this business was responsible for.

No inspections during the previous 6 year period.

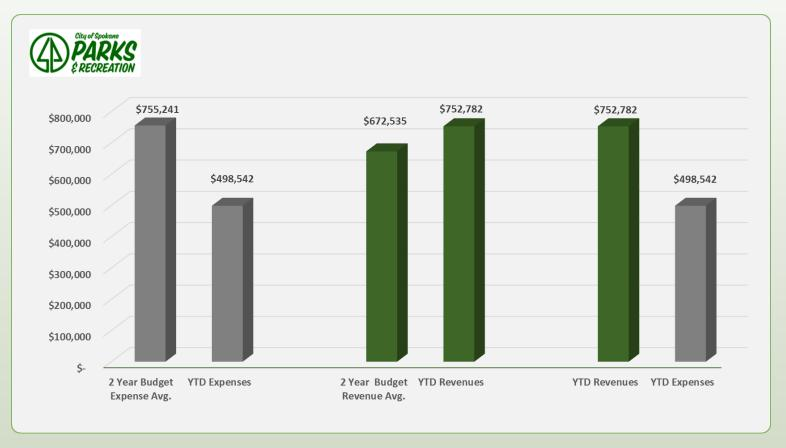
Parks Financials



Key Concepts:

- As a % of budget, both revenues and expenses are trending right in line with 2023.
- YTD net operating income is \$387,679 ahead of 2023, but approximately \$355,000 in interfund charges that should have been charged in March will be charged in April.
- YTD revenues currently exceed YTD expenses by \$1.66 million.

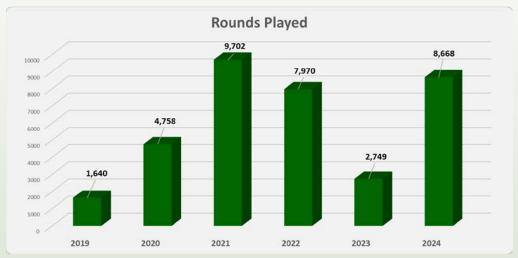
Golf Financials

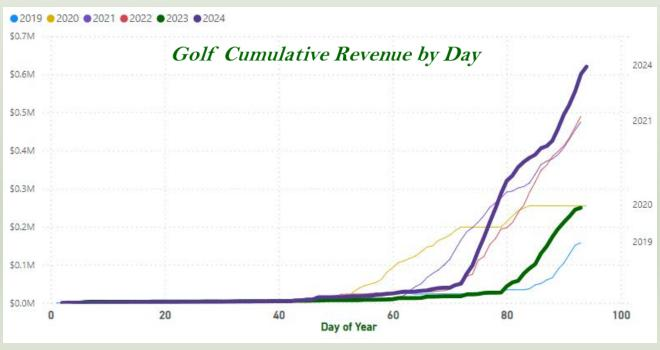


Key Concepts:

- Three of the four courses opened mid-March with Indian Canyon opening the last weekend of March.
- With courses opening earlier than 2023, revenues are ahead of 2023 revenues by \$330,219.
- YTD, golf revenues are exceeding expenses by \$182,697 (excluding FIF).

Golf Scorecard







Spokane Park Board Briefing Paper



Committee	N/A		Comm	ittee meeting date:	N/A	
Requester	Bob Anderson			Phone number:		
Type of agenda item	Consent	Discussion		Information		Action
Type of contract/agreement	●New ○Re	newal/ext. Ol	_ease	OAmendment/chang	ge order	Other
City Clerks file (OPR or policy #)						
Master Plan Goal, Objective, Strategy (Click HERE for link to the adopted plan)	8 Goals / 13 Ob	ojectives		er Plan Priority Tier: 71-175)	First & S	econd
Item title: (Use exact language noted on the agenda)		questing City Co he August 2024		etain the citywide park i	mproven	nent and
Begin/end dates	Begins: 04/11/2	2024	Ends:		√ 0	6/01/2525
Background/history: This resolution requests City Council retain the 'citywide park improvement and safety levy' on the August 2024 ballot as approved by council in December of 2023. The resolution also expresses Park Board support for future investment in public safety and views investment in both neighborhood parks and increased public safety as collaborative investment into the Spokane community.						
Motion wording: Motion to approve a resolution requesting August 2024 ballot.	Motion to approve a resolution requesting City Council retain the 'citywide park improvement and safety levy' on the					the
Approvals/signatures outside Parks:	O Yes	No				
If so, who/what department, agency or co	• •					
Name:	Email address	5:		Phone	:	
Distribution:		Bob And	lerson .	/ Gerry Sperling		
Parks – Accounting		Betsy W		n		
Parks – Sarah Deatrich		Garrett J				
Requester: Bob Anderson Grant Management Department/Name:		Jason C Nick Har	-			
Fiscal impact: Expenditure Amount:	Revenue	Budget code:	nau			
Vendor:		W-9 (f ACH F	orms (f	contractors/consultants/	ultants/ve	

Resolution #

<u>CITY OF SPOKANE</u> PARK BOARD RESOLUTION

A RESOLUTION requesting City Council retain the Citywide Park Improvement and Safety Levy on the August 2024 ballot.

WHEREAS, the City of Spokane owns and operates 3,900+ acres of parks & natural lands within and outside of the City of Spokane; and

WHEREAS, the Park Board is empowered by the City Charter with exclusive jurisdiction and control to lay out, establish, procure, purchase, accept, and have the care, management control and improvement of, all parks and grounds used for park purposes, all boulevards and parkways, and connecting parks and structures thereon located both within and outside of the City of Spokane; and

WHEREAS, City spending on parks has significantly decreased as a portion of the City's budget since a City Charter change and removal of an automatic fixed levy of property tax for park purposes in 1983 (RES 83-72); and

WHEREAS, there has been no substantial citywide investment in the City's neighborhood parks since 1999 and neighborhood park conditions have slowly deteriorated as a result; and

WHEREAS, for example, 2/3 of all park playgrounds, 1/2 of all park restrooms, and 1/4 of all park sport courts citywide require complete replacement to restore and continue service; and

WHEREAS, without additional funding dedicated to the renovation, replacement, enhancement, and addition of neighborhood parks citywide, the level of park service within the community will be significantly reduced; and

WHEREAS, the Park Board will be required to remove deteriorating playgrounds, restrooms, sport courts, and park grounds from service without additional funding dedicated to the ongoing renovation, replacement, enhancement of these facilities, amongst others; and

WHEREAS, the five-year financial forecast for Parks and Recreation anticipates annual expense growth exceeding annual revenue growth, which would require a reduction in core services in order to achieve a balanced budget, which is a requirement of the Park Board Financial Management policy (Admin 1400-14-14); and

WHEREAS, commencing in February of 2021 and culminating in the "Healthy Parks, Healthy Neighborhoods" park investment program, the Park Board and its agents dedicated over 2.5 years of staff time and financial resources to completing park system assessments, conducting substantial award-winning public outreach regarding the city park system, and convening an ad-hoc executive committee of city leaders to develop a thoughtful and affordable method for improving the City's neighborhood parks to better meet citizen expectations; and

WHEREAS, on October 12th, 2023 the Park Board adopted the "Healthy Parks, Healthy Neighborhoods" park investment program and recommended City Council place a single year levy lid lift measure of approximately \$0.29/\$1,000 of assessed valuation on the February 13, 2024 ballot to fund the adopted citywide park capital and operational improvements (OPR 2023-1088); and

WHEREAS, the "Healthy Parks, Healthy Neighborhoods" park investment program is an affordable investment in the health, safety, and welfare of the Citizens of Spokane, and is therefore a key component with the City's commitment to improving community public safety.

WHEREAS, recent previous investments within Spokane's neighborhood parks in Liberty Park and Dutch Jake's Park have empirically shown physical investment in the renovation, replacement, and improved maintenance of public park spaces reduces criminal calls for service and improves perceived safety within and adjacent to those investments; and

WHEREAS, after over 3 years of thoughtful analysis, public engagement, and committee evaluation, it is the opinion of the Park Board the citizens of Spokane be given an opportunity to vote on a neighborhood park improvement measure promptly after the city engaged the public to determine community priorities and desires for improvements to city park service; and

WHEREAS, the proposed park levy has already been deferred from February 2024 to August 2024 previously; and

WHEREAS, on December 4^{th} , 2023 City Council adopted a ballot resolution placing the citywide neighborhood park improvement levy on the August 06, 2024 election (RES 2023-0095); and

NOW, THEREFORE,

BE IT RESOLVED by the Park Board to strongly recommend City Council retain the Citywide Park Improvement and Safety Levy on the August 06, 2024 ballot as approved by City Council in December of 2023 to respect the thoughtful work completed and allow for citizen choice in their local government; and

BE IT FURTHER RESOLVED the Park Board supports a thoughtful and methodical future investment in public safety and views both neighborhood park investment and increased public safety a collaborative investment into the Spokane community.

ADOPTED BY THE PARK BOARD ON	
	Park Board President
Attest:	Approved as to form:
City Clark	Assistant City Attornov
City Clerk	Assistant City Attorney

Spokane Park Board Briefing Paper



Committee	Land Committe	e	Comm	nittee meeting date: A	pril 3, 2	024
Requester	Al Vorderbrueg	gen		Phone number: X	5464	
Type of agenda item	Consent	Discussion		Information		Action
Type of contract/agreement	New ORe	newal/ext. 🔘 l	_ease	OAmendment/change	order	Other
City Clerks file (OPR or policy #)						
Master Plan Goal, Objective, Strategy (Click HERE for link to the adopted plan)	Ch 3: Land; Ch	6: Legacy		er Plan Priority Tier: F	irst Tie	r
Item title: (Use exact language noted on the agenda)		Green Area Ma blic Works (no c		nce Pilot Project Agreem	ient witl	h the City
Begin/end dates	Begins: 03/14/2	2024	Ends:	03/13/2027	□ 0	6/01/2525
Background/history: Since 2022, Parks and Recreation terms for an agreement for Parks to certain Right of Way properties locution operations and capital projects for certain equipment, vehicles and structure continuation of the program will be	to perform a F cated through these areas o aff for the pro	Pilot Project the out the city. F during the pilo gram. The pi	rough Public ot prog	n 2025 to take over n Works will provide a gram. Public Works	naintei III fund will pro	nance of ling of ovide
Motion wording: Approve the Green Area Maintenance Pilot Project Agreement with the City of Spokane Public Works (no cost)						
Approvals/signatures outside Parks: If so, who/what department, agency or compared to the second s	Yes	○ No Works				
Name: Marlene Feist	• •	s: mfeist@spoka	anecity	.org Phone:	625-65 ⁶	05
Distribution: Parks – Accounting Parks – Sarah Deatrich Requester: Al Vorderbrueggen Grant Management Department/Name:		mioiot@sport	uncony	.org	920 00	
Fiscal impact: Expenditure	Revenue					
Amount: no cost		Budget code: n/a				
Vendor: Existing vendor	New vend	or				
Supporting documents: Quotes/solicitation (RFP, RFQ, RFB) Contractor is on the City's A&E Roster - C UBI: n/a Business license exp	City of Spokane	W-9 (f □ ACH F	orms (f	contractors/consultants/v or new contractors/consultificate (min. \$1 million in	tants/ve	

INTERDEPARTMENTAL AGREEMENT BETWEEN PUBLIC WORKS AND PARKS & RECREATION DEPARTMENT REGARDING GREEN AREA MAINTENANCE PILOT PROGRAM

THIS AGREEMENT is between the City of Spokane, Public Works Division, on behalf of the Water, Wastewater Management and Streets departments, located at Second Floor City Hall, 808 W. Spokane Falls Blvd, Spokane, Washington 99201, hereafter referred to as "Public Works" and the City of Spokane, Parks and Recreation Department, whose address is Fifth Floor City Hall, 808 W. Spokane Falls Boulevard, Spokane, Washington 99201, herein after referred to as "Parks".

WHEREAS, the City of Spokane ("City") owns and operates a Water-Wastewater Utility pursuant to chapter 35.67 RCW and other applicable laws. Public Works operates the Water-Wastewater Utility as a separate system and enterprise; and

WHEREAS, Public Works also manages the Street Department, which generally is responsible for managing the City's street system, which encompasses much of the public right of way; and

WHEREAS, Public Works has traditionally maintained open, non-developed, green areas located within the public right of way, including traffic medians, stormwater management facilities, and related facilities ("Green Areas"); and

WHEREAS, the City, through its Park Board, operates a Park and Recreation Department ("Parks") pursuant to the Spokane City Charter and manages thousands of acres of open/green space; and

WHEREAS, the Parks Department has expertise in managing and maintaining Green Areas and is well-suited to take on responsibilities for maintenance of Green Areas located within the right of way, gaining efficiencies of scale by consolidating this work with its regular park operations and maintenance activities; and

WHEREAS, currently there are hundreds of locations city wide that are designated Green Areas and are being maintained by various Public Works departments; and

WHEREAS, the City is committed to maintaining these spaces for the benefit of the citizens in the most cost-effective and efficient manner possible; and

WHEREAS, Public Works spends an inordinate amount of time to manage and maintain these Green Areas and its resources are better spent elsewhere; and

WHEREAS, coordination and consolidation of the individual Green Areas provides for efficiencies of scale and greatly benefits all Public Works Departments, to include Water, Wastewater, Streets and Parks Departments, along with the citizens of the City of Spokane; and

WHEREAS, the Parties have negotiated terms and conditions to transfer the responsibility for caring for these facilities to Parks, outlined herein:

NOW THEREFORE, the Parties mutually agree as follows:

- 1. <u>PARTIES</u>: The Parties understand they are all part of the same municipal corporation, and, though they operate as independent departments and divisions of the City and are subject to separate budgetary and legal requirements and procedures, they desire to reflect their relationship most efficiently through this Interdepartmental Agreement. The Public Works on behalf of Water, Wastewater and Streets is represented by the Director of Public Works. Parks is represented by the Park Board acting through the Parks Director.
- 2. <u>PURPOSE</u>: The purpose of this MOU is to establish the terms and conditions for:
 - 2.1 Establishing a maintenance program to maintain the Green Areas which are generally located within the public right of way to include without limitation program plan development, project management, mowing, clean up, weed control, tree care, edging maintenance, irrigation, etc.
 - 2.2 Green Areas are defined to include without limitation those areas which are generally open, non-developed, and green areas located within the public right of way, or contemporaneous to public right of way, including traffic medians, stormwater management facilities, and other such related facilities.
- <u>DURATION</u>: This Interdepartmental Agreement shall be effective upon final signature and shall remain in effect through December 31, 2025. This period is considered a pilot period. Within six (6) months prior to expiration of the pilot period, the Parties agree to review the effectiveness of this Agreement and determine if a permanent agreement should be developed.
- 4. TERMS:

- 4.1 Parks will be responsible for maintenance of Green Areas pursuant to Attachment "A", to the extent the payment and resources provided by Public Works allows for the duration of this Agreement. In the event there are insufficient resources to cover the maintenance of the items in Attachment "A", the Parties will mutually agree in writing to the maintenance prioritization of the identified spaces.
- 4.2 Maintenance of Green Areas pursuant to Attachment "A" shall include without limitation the following: program plan development; project management, mowing, clean up, weed control, tree care, edging maintenance, fertilizing, landscaping, irrigation system maintenance, etc.
- 4.3 Public Works also agrees to pay for water used at Green Areas pursuant to Attachment "A".
- 4.4 New Green Areas which are constructed and intended to be maintained pursuant to this Agreement will be agreed to by both Parties, at which time, the Parties will determine whether there are any additional costs for maintenance. The list of locations contained in Attachment "A" shall be updated on at least an annual basis. Public Works will identify those locations at the project conception and upon completion provide Parks with written information.
- 4.5 Parks with the park planning department, will establish uniform standards for landscape commensurate with the area's intended use. Parks will work with Public Works to ensure that ongoing maintenance and operations are considered prior to project start of any new Green Areas that are intended to be added to Parks responsibility under this Agreement.
- 5. <u>PAYMENT</u>: As consideration for the terms outlined herein, the Parties agree that Public Works shall fund annually the sum not to exceed ONE MILLION ONE HUNDRED THOUSAND Dollars (\$1,100,000) for Parks to maintain the Geen Areas listed in Exhibit "A". Any modification of this amount shall be in writing, signed by both Parties.

Parks will provide invoices to Public Works on a monthly basis to support this payment. On an annual basis, the Parties shall review, evaluate and adjust as necessary.

6. <u>INDEMNIFICATION</u>:

6.1 Public Works shall indemnify and hold harmless Parks, its employees and agents for any loss, claim or action to which they may be put by reason of this Agreement, except to the extent Parks, its employees and agents are determined to have acted negligently.

- 6.2 Parks shall indemnify and hold harmless Public Works, its employees and agents for any loss, claim or action to which they may be put by reason of this Agreement except to the extent Public Works, its employees and agents are determined to have acted negligently.
- 7. <u>ENTIRE MOU</u>: This MOU contains the entire understanding of the Parties, and there are no other promises or conditions in any other Agreement whether oral or written concerning the subject matter of this MOU. This MOU supersedes any prior written or oral MOU or arrangement between the Parties.
- 8. <u>AMENDMENT</u>: This MOU may only be modified or amended in writing, if the writing is signed by all Parties.
- 9. <u>SEVERABILITY</u>: If any portions of this MOU will be held to be invalid or unenforceable for any reason, the remaining provisions will continue to be valid and enforceable. If a court finds that any provision of this MOU is invalid or unenforceable but that by limiting such provision it would become valid and enforceable, then such provision will be deemed to be written, construed, and enforced as so limited.

DATED	
	CITY OF SPOKANE PUBLIC WORKS DIVISION
	Director
	CITY OF SPOKANE PARKS & RECREATION DEPARTMENT
	 Director
	PARK BOARD APPROVED:
	Date
Attest: City Clerk	
Approved as to form:	

DATED.

Assistant City Attorney

SqFt	ROW MOW	Quadrant	Maintained by:	Location	MAINTENANCE	OwnedBy	Bill To	Comments
1965	Route NorthEast	NorthEast Quadrant	PARKS	Nevada - S/O Chucky Cheese (West)	FREQUENCY	Sewer	4310	
661	NorthEast	NorthEast Quadrant	PARKS	Nevada - S/O Hawthorne N/O Golds Gym (West)		Sewer	4310	
965	NorthEast	NorthEast Quadrant	PARKS	Nevada - N/O Prime Source Credit Union (West)		Sewer	4310	
3989	NorthEast	NorthEast Quadrant	PARKS	Market & Joesph Island	Weekly	City	4310	irrigation,mow,weed control,clean-up as necessary
30871 32499	NorthEast	NorthEast Quadrant	PARKS	Indiana -Ruby to Dakota S Side	Weekly	City	4310 4310	irrigation,mow,weed control,clean-up as necessary
48174	NorthEast NorthEast	NorthEast Quadrant NorthEast Quadrant	PARKS PARKS	Indiana- Ruby to Dakota N Side Magnesium Rd: N & S swales w of Nevada to Dakota	Weekly Weekly	City City	4310	irrigation,mow,weed control,clean-up as necessary irrigation,mow,weed control,clean-up as necessary
62179	NorthEast	NorthEast Quadrant	PARKS	Nevada St: West side from Holland to Lyons	Weekly	City	4310	irrigation,mow,weed control,clean-up as necessary
258	NorthEast	NorthEast Quadrant	PARKS	Indiana & Dakota SE corner	Weekly	City	4310	irrigation,mow,weed control,clean-up as necessary
524	NorthEast	NorthEast Quadrant	PARKS	Indiana & Dakota NW corner	Weekly	City	4310	irrigation,mow,weed control,clean-up as necessary
1453 1661	NorthEast NorthEast	NorthEast Quadrant	PARKS PARKS	Indiana-Division to Ruby S Side	Weekly	City	4310 4310	irrigation,mow,weed control,clean-up as necessary irrigation,mow,weed control,clean-up as necessary
31169	NorthEast	NorthEast Quadrant NorthEast Quadrant	PARKS	Indiana-Division to Ruby N Side MLK area	Weekly Weekly	City City	4310	irrigation,mow,weed control,clean-up as necessary
31169	NorthEast	NorthEast Quadrant	PARKS	MLK area	Weekly	City	4310	irrigation,mow,weed control,clean-up as necessary
6295	NorthEast	NorthEast Quadrant	PARKS	Riverside-Perry to Magnolia N Side	Weekly	Sewer	4310	irrigation,mow,weed control,clean-up as necessary
6562	NorthEast	NorthEast Quadrant	PARKS	Riverside-Perry to Magnolia S Side	Weekly	Sewer	4310	irrigation,mow,weed control,clean-up as necessary
13409 17801	NorthEast NorthWest	NorthEast Quadrant NorthEast Quadrant	PARKS PARKS	Alki Nside Sycamore Eside Broadway S side Jay Ave: Both sides from Colton to Dakota	Monthly	City City	4310 4310	irrigation work only
8526	NorthWest	NorthEast Quadrant	PARKS	Dakota St: West side between Jay & Holland	Weekly Weekly	City	4310	irrigation,mow,weed control,clean-up as necessary irrigation,weed control,clean-up as necessary
5850	NorthWest	NorthEast Quadrant	PARKS	Colton St: Both sides from Holland to Hoerner	Weekly	City	4310	irrigation,mow,weed control,clean-up as necessary
4206	NorthWest	NorthEast Quadrant	PARKS	Holland Ave: Both sides from Newport Hy to Nevada	Weekly	City	4310	irrigation,mow,weed control,clean-up as necessary
10192	NorthWest	NorthEast Quadrant	PARKS	Hoerner Ave: Colton to Holland E. Side	Weekly	City	4310	irrigation,mow,weed control,clean-up as necessary
605 17401	Planters Planters	NorthEast Quadrant NorthEast Quadrant	PARKS PARKS	Indiana & Perry planter NW Indiana-Dakota to Perry N Side	2 Weeks Monthly	City City	4310 4310	irrigation, weed control, clean-up as necessary irrigation, weed control, clean-up as necessary
18673	Planters	NorthEast Quadrant	PARKS	Indiana-Dakota to Perry S Side	Monthly	City	4310	irrigation,weed control,clean-up as necessary
75095	Planters	NorthEast Quadrant	PARKS	Sewer Vac Truck Wash 2401 E Ferry	As Needed	Sewer	4310	irrigation only
15562	Planters	NorthEast Quadrant	PARKS	Trent "A" Swales 598 N Perry	Monthly	Sewer	4310	irrigation, weed control, clean-up as necessary
32283	Riding Mow	NorthEast Quadrant	PARKS	Alki Pond	Weekly	Sewer	4310	irrigation,mow,weed control,clean-up as necessary
10010 11320	Riding Mow Riding Mow	NorthEast Quadrant NorthEast Quadrant	PARKS PARKS	Alki @ Broadway NE corner Sycamore Wside Broadway/Alki Springfield swales	Weekly Weekly	Sewer Sewer	4310 4310	irrigation,mow,weed control,clean-up as necessary irrigation,mow,weed control,clean-up as necessary
10208	Riding Mow	NorthEast Quadrant	PARKS	Francis & Market	As Needed	Sewer	4310	irrigation,weed control,clean-up as necessary
41666	South	NorthEast Quadrant	PARKS	Crestline & Riverside	Weekly	Sewer	4310	Irrigation,mow,weed control,clean-up as necessary
9251	Weed Eat	NorthEast Quadrant	PARKS	Nevada-Calkins to Lincoln (E side)	As Needed	Sewer	4310	weed control, clean-up as necessary
13723	Weed Eat	NorthEast Quadrant	PARKS	Nevada- Lincoln to St.Thomas Moore (E side)	As Needed	Sewer	4310	weed control, clean-up as necessary
21863 3422	Weed Eat Weed Eat	NorthEast Quadrant NorthEast Quadrant	PARKS PARKS	Nevada-Magnesium to Holland (E side) Nevada-N/O Westview Ct (East)	As Needed As Needed	Sewer Sewer	4310 4310	weed control, clean-up as necessary weed control, clean-up as necessary
16275	Weed Eat	NorthEast Quadrant	PARKS	Standard & St. Thomas Moore (SWC)	As Needed	Sewer	4310	weed control, clean-up as necessary
16433	Weed Eat	NorthEast Quadrant	PARKS	Crestline & Weile NW corner pond	As Needed	Sewer	4310	weed control, clean-up as necessary
19906	Weed Eat	NorthEast Quadrant	PARKS	Crestline & Weile NW corner lot to West	As Needed	Sewer	4310	weed control, clean-up as necessary
12393	Weed Eat	NorthEast Quadrant	PARKS	Freya & Desmet (South East)	As Needed	Sewer	4310	weed control, clean-up as necessary
5873 1765	Weed Eat Weed Eat	NorthEast Quadrant NorthEast Quadrant	PARKS PARKS	Freya & Desmet (North East) Freya & Desmet (North West)	As Needed As Needed	Sewer Sewer	4310 4310	weed control, clean-up as necessary weed control, clean-up as necessary
84239	Weed Eat	NorthEast Quadrant	PARKS	S Riverton & Cook	As Needed	Sewer	4310	irrigation,weed control,clean-up as necessary
49927	Weed Eat	NorthEast Quadrant	PARKS	S Riverton & Magnolia	As Needed	Sewer	4310	irrigation,weed control,clean-up as necessary
719	Weed Eat	NorthEast Quadrant	PARKS	Springfield & Magnolia	Monthly	Sewer	4310	irrigation,weed control,clean-up as necessary
11451	Weed Eat	NorthEast Quadrant	PARKS	Francis/Florida to Sycamore S side	As Needed	Sewer	4310	weed control, clean-up as necessary
1851 2305	Weed Eat Weed Eat	NorthEast Quadrant NorthEast Quadrant	PARKS PARKS	Francis & Freya NWC Freya & Trent NW of Int Stormwater swale	Monthly As Needed	Sewer Sewer	4310 4310	weed control, clean-up as necessary weed control, clean-up as necessary
2105	NorthWest	NorthEast Quadrant	PARKS	Colton St & Holland Ave	Weekly	Sewer	4320	irrigation,mow,weed control,clean-up as necessary
3884	Planters	NorthEast Quadrant	PARKS	Springfield SS Lift Station Springfield/Columbus NEC	Monthly	Sewer	4320	irrigation,weed control,clean-up as necessary
3136	Weed Eat	NorthEast Quadrant	PARKS	Nevada/St Thomas More SS Lift Station SW Corner	As Needed	Sewer	4320	weed control, clean-up as necessary
6397	Weed Eat	NorthEast Quadrant	PARKS	Lincoln Rd SS Lift Station 1717 E Lincoln	As Needed	Sewer	4320	weed control,clean-up as necessary
9469 4429	Weed Eat Weed Eat	NorthEast Quadrant NorthEast Quadrant	PARKS PARKS	Upriver SS Lift Station 2212 N Havanna Springfield SS Lift Station Springfield/Superior NWC	Monthly As Needed	Sewer Sewer	4320 4320	irrigation, weed control, clean-up as necessary weed control, clean-up as necessary
1881	Weed Eat	NorthEast Quadrant	PARKS	N Cresent SS Lift Station 2121 N Crestline	As Needed	Sewer	4320	weed control, clean-up as necessary
2970	Weed Eat	NorthEast Quadrant	PARKS	NE SS Lift Station 4330 E Dalke	As Needed	Sewer	4320	weed control, clean-up as necessary
4620	NorthEast	NorthEast Quadrant	PARKS	Euclid Ave S side , Freya to Ferall	Weekly	City	ROW	irrigation,mow,weed control,clean-up as necessary
5481 2091	NorthEast NorthEast	NorthEast Quadrant NorthEast Quadrant	PARKS PARKS	Euclid Ave N side, Ralph to Thor N Hill Tank Driveway 4701 E Valley Springs Rd	Weekly Monthly	City <null></null>	ROW ROW	irrigation,mow,weed control,clean-up as necessary weed control, clean-up as necessary
3614	NorthEast	NorthEast Quadrant	PARKS	E Valley Springs Rd/Wellesley E side gravel driveway	Monthly	<null></null>	ROW	weed control, clean-up as necessary
634	NorthEast	NorthEast Quadrant	PARKS	Trent-W/O Waterworks to West	Weekly	Street	ROW	irrigation, weed control,clean-up as necessary
4157	Planters	NorthEast Quadrant	PARKS	Lincoln Rd: Traffic circle at Crestline & Lincoln	As Needed	City	ROW	weed control, clean-up as necessary
9062	Planters	NorthEast Quadrant	PARKS	Haven & Rockwell island	Monthly	Street	ROW	irrigation, weed control, clean-up as necessary
29664 22623	Planters Planters	NorthEast Quadrant NorthEast Quadrant	PARKS PARKS	Market-Wellesley to Joesph E Side Market-Wellesley to Joesph W side	Monthly Monthly	City City	ROW ROW	irrigation, weed control as necessary irrigation, weed control as necessary
3339	Planters	NorthEast Quadrant	PARKS	Island Indiana-Ruby to Lidgerwood	Monthly	Street	ROW	irrigation, weed control as necessary
10492	Planters	NorthEast Quadrant	PARKS	Division-3rd to Main planters E side	2 Weeks	City	ROW	irrigation, weed control, clean-up as necessary
1100	Planters	NorthEast Quadrant	PARKS	Spokane Falls & Division planter NEC	2 Weeks	City	ROW	irrigation, weed control, clean-up as necessary
12932	Planters	NorthEast Quadrant	PARKS	Sprague Ave Rebuild Helena to Stone planters N side	Monthly	City	ROW	irrigation
13586 1813	Planters Planters	NorthEast Quadrant NorthEast Quadrant	PARKS PARKS	Sprague Ave Rebuild Helena to Stone planters S side Main & Division NE Corner	Monthly Monthly	City Street	ROW ROW	irrigation irrigation only
29865	Planters	NorthEast Quadrant	PARKS	Trent Round-a-bout plantings	Monthly	Street	ROW	irrigation,weed control, clean-up as necessary
17858	Riding Mow	NorthEast Quadrant	PARKS	Division St: Island at the "Y" along Newport Hy	Weekly	Street	ROW	irrigation,mow,weed control,clean-up as necessary
9785	Riding Mow	NorthEast Quadrant	PARKS	Cozza Dr: Islands between Division & Colton	Weekly	Street	ROW	irrigation, mow, weed control, clean-up as necessary
1486	Weed Eat	NorthEast Quadrant	PARKS	Nevada - Lyons to Sitka (East) 10' from curb	Monthly	Sewer	ROW	
1657 8766	Weed Eat Weed Eat	NorthEast Quadrant NorthEast Quadrant	PARKS PARKS	Nevada-Beacon to Sitka (E side of street South) Nevada - Lyons to Sitka (East) 10' from curb	Monthly Monthly	Sewer Sewer	ROW ROW	weed control, clean-up as necessary
7749	Weed Eat	NorthEast Quadrant	PARKS	Freya Way: Tree area at Greene & Freya	As Needed	City	ROW	weed control, clean-up
8070	Weed Eat	NorthEast Quadrant	PARKS	Market & Illinois S side	As Needed	Street	ROW	weed control, clean-up as necessary
25580	Weed Eat	NorthEast Quadrant	PARKS	Carlise & Greene SWC	As Needed	Street	ROW	weed control, clean-up as necessary
51992	Weed Eat	NorthEast Quadrant	PARKS	Springfield/Cataldo Alley/Superior to Columbus	As Needed	Street	ROW	weed control, clean-up as necessary
25719 1440	Weed Eat Weed Eat	NorthEast Quadrant NorthEast Quadrant	PARKS PARKS	Crestline & Devoe Pond to E Wellesley & Freya Island	As Needed As Needed	Street Street	ROW ROW	weed control, clean-up as necessary weed control, clean-up as necessary
72840	Weed Eat	NorthEast Quadrant	PARKS	Nevada & Sitka field E	Monthly	<null></null>	ROW	weed control, clean-up as necessary weed control, clean-up as necessary
53836	Weed Eat	NorthEast Quadrant	PARKS	S Riverton-Napa to Altamont N side	As Needed	City	ROW	weed control, clean-up as necessary
2091	Weed Eat	NorthEast Quadrant	PARKS	N Hill Tank Driveway 4701 E Valley Springs Rd	Monthly	<null></null>	ROW	weed control, clean-up as necessary
5253	Weed Eat	NorthEast Quadrant	PARKS	E Valley Springs Rd/Wallesley E side	As Needed	City	ROW	weed control, clean-up as necessary
35141 43616	Weed Eat Weed Eat	NorthEast Quadrant NorthEast Quadrant	PARKS PARKS	E Valley Springs Rd/Wellesley E side E Valley Springs Rd/Custer E of int S side	As Needed As Needed	City City	ROW ROW	weed control, clean-up as necessary weed control, clean-up as necessary
87946	Weed Eat	NorthEast Quadrant	PARKS	E Valley Springs Rd/Carnahan VAC	As Needed	City	ROW	weed control, clean-up as necessary
140044	Weed Eat	NorthEast Quadrant	PARKS	Buckeye & Upriver	As Needed	Water	ROW	weed control, clean-up as necessary
37223	Snow	NorthEast Quadrant	WATER	Greene: both sides Market to Illinois	As Needed	Street	sno	sno removal and weed control as necessary
11104	Snow	NorthEast Quadrant	WATER	Mission Ave Bridge: both sides	As Needed	Street	sno	sno removal and weed control as necessary
30334 152399	Snow Snow	NorthEast Quadrant NorthEast Quadrant	WATER WATER	East Trent Bridge: both sides Francis: Freya to Market, both sides	As Needed As Needed	Street Street	sno sno	sno removal and weed control as necessary sno removal and weed control as necessary
28963	Snow	NorthEast Quadrant	WATER	Greene St Bridge: Carlisle to Marshall, both sides	As Needed	Street	sno	sno removal and weed control as necessary
28823	Snow	NorthEast Quadrant	WATER	West Trent Bridge: both sides	As Needed	Street	sno	sno removal and weed control as necessary
20023	3.10 W		en	rest trent bridge, butil sides	AS NECUCU	Succi	3110	Sho removal and weed control as lieuessary

71767	Snow	NorthEast Quadrant	WATER	Freya: Desmet to Springfield, both sides	As Needed	Street	sno	sno removal and weed control as necessary
159857	Snow	NorthEast Quadrant	WATER	Freya, Mission: both sides on Freya	As Needed	Street	sno	sno removal and weed control as necessary
477	Snow	NorthEast Quadrant	WATER	North Center - BNRR to Illinois Ave - 15 steps	As Needed	Street	sno	sno removal and weed control as necessary
1200	Snow	NorthEast Quadrant	WATER	Crestline/Weile - NW Corner	As Needed	Street	sno	sno removal and weed control as necessary
2697	Snow	NorthEast Quadrant	WATER	Lincoln, Crestline: sw corner	As Needed	Street	sno	sno removal and weed control as necessary
416	Snow	NorthEast Quadrant	WATER	Divsion - E side of bridge to Centennial Trail - 25 steps	As Needed	Street	sno	sno removal and weed control as necessary
40244	Snow	NorthEast Quadrant	WATER	Havana Bridge Broadway to Boone Both Sides	As Needed	Street	sno	sno removal and weed control as necessary
105274	North	NorthEast Quadrant	WATER	Water Dept: North parking lot and yard		Water	water	irrigation, weed eat, mow, clean-up as necessary
5962	Planters	NorthEast Quadrant	WATER	Grace: 1024 E North Foothills	Monthly	Water	water	irrigation, weed control, clean-up as necessary
23965	Planters	NorthEast Quadrant	WATER	Nevada Pump Station 2728 N Nevada	Monthly	Water	water	weed control, clean-up as necessary
31063	Riding Mow	NorthEast Quadrant	WATER	Hoffman: 2109 E Hoffman	Weekly	Water	water	irrigation,mow,weed control,clean-up as necessary
7283	Riding Mow	NorthEast Quadrant	WATER	Upriver Dr Island @ Fredrick	Weekly	Water	water	irrigation,mow,weed control,clean-up as necessary
263045	Riding Mow	NorthEast Quadrant	WATER	Upriver Dam: 2701 Waterworks	Weekly	Water	water	irrigation,mow,weed control,clean-up as necessary
111129	Riding Mow	NorthEast Quadrant	WATER	Well Electric: 2701 N Waterworks around bldg	Weekly	Water	water	irrigation,mow,weed control,clean-up as necessary
112217	Weed Eat	NorthEast Quadrant	WATER	Havana & Queen vacant lot	As Needed	Water	water	weed control, clean-up as necessary
509462	Weed Eat	NorthEast Quadrant	WATER	Upriver Dam Island	As Needed	Water	Water	weed control, clean-up as necessary
604785	Weed Eat	NorthEast Quadrant	WATER	Water Dept area S between fence/Muffler shop	As Needed	Water	Water	weed control, clean-up as necessary
14991	Weed Eat	NorthEast Quadrant	WATER	Marietta-Perry to Columbus park strips	As Needed	Water	Water	weed control, clean-up as necessary
370859	Weed Eat	NorthEast Quadrant	WATER	North Hill Res: 4701 E Valley Spring Rd	As Needed	Water	water	weed control, clean-up as necessary
29500	Weed Eat	NorthEast Quadrant	WATER	Parkwater Well Station: 5317 E Rutter Ave	As Needed	Water	water	weed control, clean-up as necessary
56116		NorthEast Quadrant	WATER	Upriver Dam island trail		Water	Water	weed control, clean-up as necessary
12203	NorthWest	NorthWest Quadrant	PARKS	Indian Trail E side, N of Lowell	Weekly	City	4310	irrigation,mow,weed control,clean-up as necessary
1708	NorthWest	NorthWest Quadrant	PARKS	Pond @ NW Blvd & Knox	Weekly	City	4310	irrigation,mow,weed control,clean-up as necessary
55828	NorthWest	NorthWest Quadrant	PARKS	Five Mile: Alberta to Strong both sides	Weekly	City	4310	irrigation,mow,weed control,clean-up as necessary
	Planters	NorthWest Quadrant	PARKS	1204 N Sherwood CSO 14/15	Monthly	Sewer	4310	irrigation(Trees)
	Planters	NorthWest Quadrant	PARKS	1303 N Lindeke CSO 14/15	Monthly	Sewer	4310	irrigation(Trees)
	Planters	NorthWest Quadrant	PARKS	2420 W Dean CSO 14/15	Monthly	Sewer	4310	irrigation(Trees)
	Planters	NorthWest Quadrant	PARKS	2426 W Boone CSO 14/15	Monthly	Sewer	4310	irrigation(Trees)
	Planters	NorthWest Quadrant	PARKS	2502 W Gardner CSO 14/15	Monthly	Sewer	4310	irrigation(Trees)
	Planters	NorthWest Quadrant	PARKS	2504 W Broadway CSO 14/15	Monthly	Sewer	4310	irrigation(Trees)
	Planters	NorthWest Quadrant	PARKS	2516 W Mallon CSO 14/15	Monthly	Sewer	4310	irrigation(Trees)
	Planters	NorthWest Quadrant	PARKS	2520 W College CSO 14/15	Monthly	Sewer	4310	irrigation(Trees)
	Planters	NorthWest Quadrant	PARKS	2612 W Mallon CSO 14/15	Monthly	Sewer	4310	irrigation(Trees)
	Planters	NorthWest Quadrant	PARKS	2618 W Broadway CSO 14/15	Monthly	Sewer	4310	irrigation(Trees)
	Planters	NorthWest Quadrant	PARKS	2618 W Dean CSO 14/15	Monthly	Sewer	4310	irrigation(Trees)
	Planters	NorthWest Quadrant	PARKS	2620 W Gardner CSO 14/15	Monthly	Sewer	4310	irrigation(Trees)
	Planters	NorthWest Quadrant	PARKS	2704 W Boone CSO 14/15	Monthly	Sewer	4310	irrigation(Trees)
	Planters	NorthWest Quadrant	PARKS	2730 W Sinto CSO 14/15	Monthly	Sewer	4310	irrigation(Trees)
	Planters	NorthWest Quadrant	PARKS	2820 W Sharp CSO 14/15	Monthly	Sewer	4310	irrigation(Trees)
	Planters	NorthWest Quadrant	PARKS	2828 W Boone CSO 14/15	Monthly	Sewer	4310	irrigation(Trees)
	Planters	NorthWest Quadrant	PARKS	2828 W Gardner CSO 14/15	Monthly	Sewer	4310	irrigation(Trees)
	Planters	NorthWest Quadrant	PARKS	2932 W Boone CSO 14/15	Monthly	Sewer	4310	irrigation(Trees)
	Planters	NorthWest Quadrant	PARKS	2980 W Sharp CSO 14/15	Monthly	Sewer	4310	irrigation(Trees)
2651	Planters	NorthWest Quadrant	PARKS	Cedar & Maxwell	Monthly	Street	4310	irrigation, weed control, clean-up as necessary
2753	Planters	NorthWest Quadrant	PARKS	Cedar & Mission	Monthly	Street	4310	irrigation,weed control,clean-up as necessary
19993	Planters	NorthWest Quadrant	PARKS	Broadway - Elm to Ash	Monthly	Sewer	4310	irrigation work only
18208	Riding Mow	NorthWest Quadrant	PARKS	Northwest Blvd Providence -H st West side CSO	Weekly	Sewer	4310	irrigation,mow,weed control,clean-up as necessary
126859	Riding Mow	NorthWest Quadrant	PARKS	Driscoll Ponds : Rowan to Crown	Weekly	Sewer	4310	irrigation,mow,weed control,clean-up as necessary
19477	Riding Mow	NorthWest Quadrant	PARKS	Monroe- Cora to Glass W side	Weekly	Sewer	4310	irrigation,mow,weed control,clean-up as necessary
8002	Riding Mow	NorthWest Quadrant	PARKS	Northwest Blvd: Island at Providence & Northwest	Weekly	Sewer	4310	irrigation,mow,weed control,clean-up as necessary
33404	Riding Mow	NorthWest Quadrant	PARKS	Alberta & Grace	Weekly	Sewer	4310	irrigation,mow,weed control,clean-up as necessary
33792	Riding Mow	NorthWest Quadrant	PARKS	IO3 TJ Meenach CSO	Weekly	Sewer	4310	irrigation,mow,weed control, clean-up as necessary
1958	Weed Eat	NorthWest Quadrant	PARKS	Indian Trail S/O Navaho	As Needed	Sewer	4310	weed control, clean-up as necessary
607	Weed Eat	NorthWest Quadrant	PARKS	Indian Trail 1st N/O Navaho	As Needed	Sewer	4310	weed control, clean-up as necessary
2288	Weed Eat	NorthWest Quadrant	PARKS	Indian Trail 2nd N/O Navaho	As Needed	Sewer	4310	weed control, clean-up as necessary
1396	Weed Eat	NorthWest Quadrant	PARKS	Indian Trail S/O Camanche	As Needed	Sewer	4310	weed control, clean-up as necessary
803	Weed Eat	NorthWest Quadrant	PARKS	Indian Trail N/O Camanche	As Needed	Sewer	4310	weed control, clean-up as necessary
1242	Weed Eat	NorthWest Quadrant	PARKS	Indian Trail 1st S/O Ridgecrest	As Needed	Sewer	4310	weed control, clean-up as necessary
1295	Weed Eat	NorthWest Quadrant	PARKS	Indian Trail 2nd S/O Ridgecrest	As Needed	Sewer	4310	weed control, clean-up as necessary
3861	Weed Eat	NorthWest Quadrant	PARKS	Easement N/O 6204 N Alberta	As Needed	Sewer	4310	weed control, clean-up as necessary
6288	Weed Eat	NorthWest Quadrant	PARKS	Tiffany W/O Skyline (Pond)	As Needed	Sewer	4310	weed control, clean-up as necessary
4744	Weed Eat	NorthWest Quadrant	PARKS	Hemlock-Stonewall (North)	As Needed	Sewer	4310	weed control, clean-up as necessary
5680	Weed Eat	NorthWest Quadrant	PARKS	Hemlock-Stonewall (South)	As Needed	Sewer	4310	weed control, clean-up as necessary
9899	Weed Eat	NorthWest Quadrant	PARKS	Quamish DrCascade to St.Thomas Moore Way	As Needed	Sewer	4310	weed control, clean-up as necessary
11510	Weed Eat	NorthWest Quadrant	PARKS	Sylvia Pond (9634 N. Sylvia)	As Needed	Sewer	4310	weed control, clean-up as necessary
15455	Weed Eat	NorthWest Quadrant	PARKS	Elderberry Pond (9801 N. Seminole)	As Needed	Sewer	4310	weed control, clean-up as necessary
33224	Weed Eat	NorthWest Quadrant	PARKS	Maple & Ash Pond	As Needed	Sewer	4310	weed control, clean-up as necessary
8735	Weed Eat	NorthWest Quadrant	PARKS	5 Mile Retention Pond (Maple & Francis N.E. Corner)	As Needed	Sewer	4310	weed control, clean-up as necessary
758	Weed Eat	NorthWest Quadrant	PARKS	Quamish & Stratton	As Needed	Sewer	4310	weed control, clean-up as necessary
10727	Weed Eat	NorthWest Quadrant	PARKS	Dell Dr & Lindeke	Monthly	Sewer	4310	irrigation, Clean-up as necessary
34542	Weed Eat	NorthWest Quadrant	PARKS	CSO 12 Pettit Dr CSO	As Needed	Sewer	4310	irrigation, weed control, clean-up as necessary
4043	Weed Eat	NorthWest Quadrant	PARKS	5Mile Rd/Cochran to Stratton W side	As Needed	Sewer	4310	weed control, clean-up as necessary
56475	Weed Eat	NorthWest Quadrant	PARKS	5Mile Rd/Cochran to Stratton W side	As Needed	Sewer	4310	weed control, clean-up as necessary
84464	Weed Eat	NorthWest Quadrant	PARKS	Pettet Dr/TJ Meenach access ramps	As Needed	Sewer	4310	weed control, clean-up as necessary
22629	Weed Eat	NorthWest Quadrant	PARKS	Pettet Dr/TJ Meenach access ramps S side	As Needed	Sewer	4310	weed control, clean-up as necessary
110495	Weed Eat	NorthWest Quadrant	PARKS	Nettleton-Buckeye to York	As Needed	Sewer	4310	irrigation,weed control,clean-up as necessary
41692	Weed Eat	NorthWest Quadrant	PARKS	5 Mile Rd 200's of Stratton to Alberta ponds on Rt	As Needed	Sewer	4310	irrigation, weed control, clean-up as necessary
49148	Planters	NorthWest Quadrant	PARKS	Francis & Assembly SS Lift Station 6209 N Assembly	As Needed	Sewer	4320	weed control, clean-up as necessary
10365	Riding Mow	NorthWest Quadrant	PARKS	Francis & Cannon: 2008 W Francis	Weekly	Sewer	4320	irrigation,mow,weed control,clean-up as necessary
6282	Riding Mow	NorthWest Quadrant	PARKS	Northwest Blvd: 4327 W Northwest Blvd.	Weekly	Sewer	4320	irrigation,mow,weed control,clean-up as necessary
35930	Weed Eat	NorthWest Quadrant	PARKS	Sundance Hills SS Lift Station 9901 N Comanche Dr	As Needed	Sewer	4320	weed control, clean-up as necessary
1120	Weed Eat	NorthWest Quadrant	PARKS	River Run PUD SS Lift Station N River Vista N end	As Needed	Sewer	4320	weed control, clean-up as necessary
3614	Weed Eat	NorthWest Quadrant	PARKS	WindRiverLiftStation(OutsideFence)Tucannon/Desc	As Needed	Sewer	4320	weed control, clean-up as necessary
	Weed Eat	NorthWest Quadrant	PARKS	WindRiverLiftStation(InsideFence)7515NTucannon	As Needed	Sewer	4320	weed control, clean-up as necessary
984		NorthWest Quadrant	PARKS	Clarke Ave SS Lift Station 2414 W Clarke	As Needed	Sewer	4320	weed control, clean-up as necessary
984 14036	Weed Eat		PARKS	Evergreen SS Lift Station 1202 N Evergreen	As Needed	Sewer	4320	weed control, clean-up as necessary
	Weed Eat Weed Eat	NorthWest Quadrant		Fort Wright SS Lift Station 2903 W Fort Wright Dr	As Needed	Sewer	4320	weed control, clean-up as necessary
14036		NorthWest Quadrant NorthWest Quadrant	PARKS					
14036 609	Weed Eat		PARKS PARKS	MeadowGlenLiftStationArrowhead/BrookfieldWside	As Needed	Sewer	4320	weed control, clean-up as necessary
14036 609 727	Weed Eat Weed Eat	NorthWest Quadrant			As Needed As Needed	Sewer	4320 4320	weed control, clean-up as necessary weed control, clean-up as necessary
14036 609 727 977	Weed Eat Weed Eat Weed Eat	NorthWest Quadrant NorthWest Quadrant	PARKS	MeadowGlenLiftStationArrowhead/BrookfieldWside				
14036 609 727 977 1006	Weed Eat Weed Eat Weed Eat Weed Eat	NorthWest Quadrant NorthWest Quadrant NorthWest Quadrant	PARKS PARKS	MeadowGlenLiftStationArrowhead/BrookfieldWside MeadowGlenArrowhead/BrookfieldWsideplanters	As Needed	Sewer	4320	weed control, clean-up as necessary
14036 609 727 977 1006 20125	Weed Eat Weed Eat Weed Eat Weed Eat Weed Eat	NorthWest Quadrant NorthWest Quadrant NorthWest Quadrant NorthWest Quadrant	PARKS PARKS PARKS	MeadowGlenLiftStationArrowhead/BrookfieldWside MeadowGlenArrowhead/BrookfieldWsideplanters Aubrey L White SS Lift Station 6602 N Aubrey L White Rossmor Ridge SS Lift Station 8910 N Kensington Dr	As Needed As Needed As Needed	Sewer Sewer	4320 4320	weed control, clean-up as necessary weed control, clean-up as necessary weed control, clean-up as necessary
14036 609 727 977 1006 20125 3969	Weed Eat Weed Eat Weed Eat Weed Eat Weed Eat Weed Eat	NorthWest Quadrant NorthWest Quadrant NorthWest Quadrant NorthWest Quadrant NorthWest Quadrant	PARKS PARKS PARKS PARKS	MeadowGlenLiftStationArrowhead/BrookfieldWside MeadowGlenArrowhead/BrookfieldWsideplanters Aubrey L White SS Lift Station 6602 N Aubrey L White Rossmor Ridge SS Lift Station 8910 N Kensington Dr Downtown trees section 2 Wheatland Bank Tap	As Needed As Needed As Needed Monthly	Sewer Sewer Sewer	4320 4320 4320	weed control, clean-up as necessary weed control, clean-up as necessary weed control, clean-up as necessary irrigation work only
14036 609 727 977 1006 20125 3969 11848	Weed Eat Weed Eat Weed Eat Weed Eat Weed Eat Weed Eat Planters	NorthWest Quadrant NorthWest Quadrant NorthWest Quadrant NorthWest Quadrant NorthWest Quadrant NorthWest Quadrant	PARKS PARKS PARKS PARKS PARKS	MeadowGlenLiftStationArrowhead/BrookfieldWside MeadowGlenArrowhead/BrookfieldWsideplanters Aubrey L White SS Lift Station 6602 N Aubrey L White Rossmor Ridge SS Lift Station 8910 N Kensington Dr	As Needed As Needed As Needed	Sewer Sewer Sewer City	4320 4320 4320 DSP	weed control, clean-up as necessary weed control, clean-up as necessary weed control, clean-up as necessary
14036 609 727 977 1006 20125 3969 11848 248296	Weed Eat Weed Eat Weed Eat Weed Eat Weed Eat Weed Eat Planters Planters	NorthWest Quadrant NorthWest Quadrant NorthWest Quadrant NorthWest Quadrant NorthWest Quadrant NorthWest Quadrant NorthWest Quadrant	PARKS PARKS PARKS PARKS PARKS PARKS PARKS	MeadowGlenLiftStationArrowhead/BrookfieldWside MeadowGlenArrowhead/BrookfieldWsideplanters Aubrey L White SS Lift Station 6602 N Aubrey L White Rossmor Ridge SS Lift Station 8910 N Kensington Dr Downtown trees section 2 Wheatland Bank Tap Downtown trees section 1 Howard St Tap	As Needed As Needed As Needed Monthly Monthly	Sewer Sewer Sewer City City	4320 4320 4320 DSP DSP	weed control, clean-up as necessary weed control, clean-up as necessary weed control, clean-up as necessary irrigation work only irrigation work only irrigation work only
14036 609 727 977 1006 20125 3969 11848 248296 15898	Weed Eat Weed Eat Weed Eat Weed Eat Weed Eat Weed Eat Planters Planters Planters	NorthWest Quadrant NorthWest Quadrant NorthWest Quadrant NorthWest Quadrant NorthWest Quadrant NorthWest Quadrant NorthWest Quadrant NorthWest Quadrant	PARKS PARKS PARKS PARKS PARKS PARKS PARKS PARKS	MeadowGlenLiftStationArrowhead/BrookfieldWside MeadowGlenArrowhead/BrookfieldWsideplanters Aubrey L White SS Lift Station 660 Z N Aubrey L White Rossmor Ridge SS Lift Station 8910 N Kensington Dr Downtown trees section 2 Wheatland Bank Tap Downtown trees section 1 Howard St Tap Downtown Trees on Wall-Main to Spokane Falls	As Needed As Needed As Needed Monthly Monthly Monthly	Sewer Sewer Sewer City City	4320 4320 4320 DSP DSP DSP	weed control, clean-up as necessary weed control, clean-up as necessary weed control, clean-up as necessary irrigation work only irrigation work only
14036 609 727 977 1006 20125 3969 11848 248296 15898 2603	Weed Eat Weed Eat Weed Eat Weed Eat Weed Eat Weed Eat Planters Planters Planters NorthWest	NorthWest Quadrant NorthWest Quadrant NorthWest Quadrant NorthWest Quadrant NorthWest Quadrant NorthWest Quadrant NorthWest Quadrant NorthWest Quadrant	PARKS PARKS PARKS PARKS PARKS PARKS PARKS PARKS PARKS	MeadowGlenLiftStationArrowhead/BrookfieldWside MeadowGlenArrowhead/BrookfieldWsideplanters Aubrey L White SS Lift Station 6602 N Aubrey L White Rossmor Ridge SS Lift Station 8910 N Kensington Dr Downtown trees section 2 Wheatland Bank Tap Downtown trees section 1 Howard St Tap Downtown Trees on Wall-Main to Spokane Falls Northwest Blvd: Both sides at Knox	As Needed As Needed As Needed Monthly Monthly Monthly Weekly	Sewer Sewer Sewer City City City City	4320 4320 4320 DSP DSP DSP ROW	weed control, clean-up as necessary weed control, clean-up as necessary weed control, clean-up as necessary irrigation work only irrigation work only irrigation work only irrigation work only irrigation,mow,weed control,clean-up as necessary
14036 609 727 977 1006 20125 3969 11848 248296 15898 2603 4440	Weed Eat Weed Eat Weed Eat Weed Eat Weed Eat Weed Eat Planters Planters Planters NorthWest NorthWest	NorthWest Quadrant NorthWest Quadrant NorthWest Quadrant NorthWest Quadrant NorthWest Quadrant NorthWest Quadrant NorthWest Quadrant NorthWest Quadrant NorthWest Quadrant NorthWest Quadrant	PARKS	MeadowGlenLiftStationArrowhead/BrookfieldWside MeadowGlenArrowhead/BrookfieldWsideplanters Aubrey L White SS Lift Station 6602 N Aubrey L White Rossmor Ridge SS Lift Station 8910 N Kensington Dr Downtown trees section 2 Wheatland Bank Tap Downtown trees section 1 Howard St Tap Downtown Trees on Wall-Main to Spokane Falls Northwest Blvd: Both sides at Knox Northwest Blvd: N & S swales at Mansfield,Cedar	As Needed As Needed As Needed Monthly Monthly Worthly Weekly Weekly	Sewer Sewer City City City City City	4320 4320 4320 DSP DSP DSP ROW ROW	weed control, clean-up as necessary weed control, clean-up as necessary weed control, clean-up as necessary irrigation work only irrigation work only irrigation work only irrigation, work only irrigation, mow, weed control, clean-up as necessary irrigation, weed control, clean-up as necessary
14036 609 727 977 1006 20125 3969 11848 248296 15898 2603 4440 3363	Weed Eat Weed Eat Weed Eat Weed Eat Weed Eat Weed Eat Planters Planters Planters NorthWest NorthWest	NorthWest Quadrant NorthWest Quadrant NorthWest Quadrant NorthWest Quadrant NorthWest Quadrant NorthWest Quadrant NorthWest Quadrant NorthWest Quadrant NorthWest Quadrant NorthWest Quadrant	PARKS	MeadowGlenLiftStationArrowhead/BrookfieldWside MeadowGlenArrowhead/BrookfieldWsideplanters Aubrey L White SS Lift Station 660 2 N Aubrey L White SS Lift Station 660 2 N Aubrey L White Rossmor Ridge SS Lift Station 8910 N Kensington Dr Downtown trees section 2 Wheatland Bank Tap Downtown trees section 1 Howard St Tap Downtown Trees on Wall-Main to Spokane Falls Northwest Blvd: Both sides at Knox Northwest Blvd: No S swales at Mansfield, Cedar Northwest Blvd: Island at Cora & Northwest	As Needed As Needed As Needed Monthly Monthly Weekly Weekly Weekly	Sewer Sewer Sewer City City City City City Street	4320 4320 4320 DSP DSP DSP ROW ROW	weed control, clean-up as necessary weed control, clean-up as necessary weed control, clean-up as necessary irrigation work only irrigation work only irrigation work only irrigation, work only irrigation, weed control, clean-up as necessary irrigation, weed control, clean-up as necessary irrigation, mow, weed control, clean-up as necessary weed control, clean-up as necessary
14036 609 727 977 1006 20125 3969 11848 248296 15898 2603 4440 3363 4783.855	Weed Eat Weed Eat Weed Eat Weed Eat Weed Eat Weed Eat Planters Planters Planters NorthWest NorthWest NorthWest	NorthWest Quadrant NorthWest Quadrant	PARKS	MeadowGlenLiftStationArrowhead/BrookfieldWside MeadowGlenArrowhead/BrookfieldWsideplanters Aubrey L White SS Lift Station 6602 N Aubrey L White Rossmor Ridge SS Lift Station 8910 N Kensington Dr Downtown trees section 2 Wheatland Bank Tap Downtown trees section 1 Howard St Tap Downtown Trees on Wall-Main to Spokane Falls Northwest Blvd: Both sides at Knox Northwest Blvd: Na S swales at Mansfield,Cedar Northwest Blvd: Island at Cora & Northwest N Barnes Rd/Sundance to Pamela	As Needed As Needed As Needed Monthly Monthly Worthly Weekly Weekly Weekly Weekly	Sewer Sewer Sewer City City City City City Street <null></null>	4320 4320 4320 DSP DSP DSP ROW ROW ROW	weed control, clean-up as necessary weed control, clean-up as necessary weed control, clean-up as necessary irrigation work only irrigation work only irrigation,mow,weed control,clean-up as necessary irrigation,mow,weed control,clean-up as necessary irrigation,mow,weed control,clean-up as necessary

16701	NorthWest	NorthWest Quadrant	PARKS	Cora & Jefferson	Monthly	<null></null>	ROW	weed control, clean-up as necessary
7363	NorthWest	NorthWest Quadrant	PARKS	Euclid & Ash SEC	Monthly	<null></null>	ROW	weed control, clean-up as necessary
5360	NorthWest	NorthWest Quadrant	PARKS	Maxwell & Washington NWC	Monthly	<null></null>	ROW	weed control, clean-up as necessary
21666 5347	Northwest NorthWest	NorthWest Quadrant	PARKS PARKS	Driscoll/Garland to Walton W side	Monthly	<null></null>	ROW ROW	weed control, clean-up as necessary
738423	NorthWest	NorthWest Quadrant NorthWest Quadrant	PARKS	Fort George Wright & Centennial Trail Assembly-Lyons to Skyline W side	Monthly Monthly	<null></null>	ROW	weed control, clean-up as necessary weed control, clean-up as necessary
5179	NorthWest	NorthWest Quadrant	PARKS	Lincoln Monument & Island west of Monument	Weekly	Street	ROW	irrigation, mow, weed control, clean-up as necessary
1074	NorthWest	NorthWest Quadrant	PARKS	Northwest Blvd: N & S swales at Shannon	Weekly	City	ROW	irrigation, weed control, clean-up as necessary
1255	NorthWest	NorthWest Quadrant	PARKS	Jefferson St: E side between Shannon & Northwest	Weekly	Water	ROW	irrigation, mow, weed control, clean-up as necessary
18929	Planters	NorthWest Quadrant	PARKS	Spokane Falls: Island west of Division	Monthly	Street	ROW	weed control, clean-up as necessary
2185 5746	Planters	NorthWest Quadrant	PARKS PARKS	Nettleton Park- Belt & Maxwell	Monthly	Street	ROW ROW	irrigation, weed control, clean-up as necessary
8081	Planters Planters	NorthWest Quadrant NorthWest Quadrant	PARKS	Wellesley Ave: Traffic circle at A st. & Wellesley Rowan Ast - Drumheller N Side	Monthly Monthly	City City	ROW	irrigation, weed control, clean-up as necessary irrigation
6541	Planters	NorthWest Quadrant	PARKS	Rowan Audubon - Queen S Side	Monthly	City	ROW	irrigation
1712	Planters	NorthWest Quadrant	PARKS	Pacific Park Dr: Island west of Indian Trail Rd	Monthly	City	ROW	irrigation, weed control, clean-up as necessary
7803	Planters	NorthWest Quadrant	PARKS	Freya Trees	As Needed	City	ROW	weed control, clean-up
1745	Planters	NorthWest Quadrant	PARKS	Northwest Blvd: Island at Madison	Monthly	City	ROW	irrigation, weed control, clean-up as necessary
2146	Planters	NorthWest Quadrant	PARKS	Main @ Division SW corner serving pots NW corner	Monthly	City	ROW	irrigation,weed control,clean-up as necessary
8794 1271	Planters Planters	NorthWest Quadrant NorthWest Quadrant	PARKS PARKS	Maxwell & Belt NWC E & W Oval Islands Corbin Park	Monthly As Needed	Street <null></null>	ROW ROW	irrigation,mow,weed control,clean-up as necessary weed control, clean-up as necessary
12296	Planters	NorthWest Quadrant	PARKS	Division-3rd to Main planters W side	2 Weeks	City	ROW	irrigation, weed control, clean-up as necessary
471	Planters	NorthWest Quadrant	PARKS	Spokane Falls & Division planter SWC	2 Weeks	City	ROW	irrigation, weed control, clean-up as necessary
39321	Planters	NorthWest Quadrant	PARKS	Monroe-Indiana to Fredrick planters W side	Monthly	City	ROW	irrigation
31076	Planters	NorthWest Quadrant	PARKS	Monroe-Indiana to Fredrick planters E side	Monthly	City	ROW	irrigation
9708	Planters	NorthWest Quadrant	PARKS	Monroe-Fredrick to Cora planters W side	Monthly	City	ROW	irrigation
10533	Planters	NorthWest Quadrant	PARKS	Monroe-Fredrick to Cora planters E side	Monthly	City	ROW	irrigation
17011 3126	Planters Planters	NorthWest Quadrant NorthWest Quadrant	PARKS PARKS	Main St Trees Monroe to Cedar	Monthly	Street City	ROW ROW	irrigation only
7459	Riding Mow	NorthWest Quadrant	PARKS	Indiana Ave: Island between Madison & Monroe Northwest Blvd: Island at Walton	Monthly Weekly	Street	ROW	irrigation, weed control, clean-up as necessary irrigation,mow,weed control,clean-up as necessary
30869	Riding Mow	NorthWest Quadrant	PARKS	Maple Bridge North	Weekly	Street	ROW	irrigation, mow, weed control, clean-up as necessary
120178	Weed Eat	NorthWest Quadrant	PARKS	Driscoll Islands: Wellesley to Olympic	As Needed	Street	ROW	weed control, clean-up as necessary
38792	Weed Eat	NorthWest Quadrant	PARKS	N Belmont Dr/Phoebe to E North side	As Needed	City	ROW	weed control, clean-up as necessary
4451	Weed Eat	NorthWest Quadrant	PARKS	N Wieber Dr-South end	As Needed	City	ROW	weed control, clean-up as necessary
6766	Weed Eat	NorthWest Quadrant	PARKS	N Phoebe St/S of Belmont West side	As Needed	City	ROW	weed control, clean-up as necessary
67316 47620	Weed Eat Weed Eat	NorthWest Quadrant NorthWest Quadrant	PARKS PARKS	N Phoebe St/N of Barnes Rd W Barnes Rd/Phoebe to James	As Needed As Needed	City City	ROW ROW	weed control, clean-up as necessary weed control, clean-up as necessary
131043	Weed Eat	NorthWest Quadrant	PARKS	W Holyoke Av/W Houston Av	As Needed	City	ROW	weed control, clean-up as necessary
5225	Weed Eat	NorthWest Quadrant	PARKS	N Conestoga St/Holyoke to Lyons	As Needed	City	ROW	weed control, clean-up as necessary
4671	Weed Eat	NorthWest Quadrant	PARKS	N Driscoll Blvd/Princeton Ave Island	As Needed	City	ROW	weed control, clean-up as necessary
716	Weed Eat	NorthWest Quadrant	PARKS	N Driscoll Blvd/Ast East side	As Needed	City	ROW	weed control, clean-up as necessary
89974	Weed Eat	NorthWest Quadrant	PARKS	N Aubrey L White/Glass to NW West side	As Needed	City	ROW	weed control, clean-up as necessary
138738 380755	Weed Eat Weed Eat	NorthWest Quadrant NorthWest Quadrant	PARKS PARKS	N Aubrey L White/Glass to NW East side W Cascade Way/N Meghan St South	As Needed As Needed	City City	ROW ROW	weed control, clean-up as necessary weed control, clean-up as necessary
16176	Weed Eat	NorthWest Quadrant	PARKS	N Quamish Dr/Cascade to ST Thomas More	As Needed	City	ROW	weed control, clean-up as necessary weed control, clean-up as necessary
14345	Weed Eat	NorthWest Quadrant	PARKS	N Quamish Dr/Cascade to ST Thomas More	As Needed	City	ROW	weed control, clean-up as necessary
14281	Weed Eat	NorthWest Quadrant	PARKS	N Quamish Dr/Cascade to ST Thomas More	As Needed	City	ROW	weed control, clean-up as necessary
15462	Weed Eat	NorthWest Quadrant	PARKS	N Quamish Dr/Cascade to ST Thomas More	As Needed	City	ROW	weed control, clean-up as necessary
12035	Weed Eat	NorthWest Quadrant	PARKS	N Quamish Dr/Cascade to ST Thomas More	As Needed	City	ROW	weed control, clean-up as necessary
11991	Weed Eat	NorthWest Quadrant	PARKS	N Quamish Dr/Cascade to ST Thomas More	As Needed	City	ROW	weed control, clean-up as necessary
11684 12054	Weed Eat Weed Eat	NorthWest Quadrant NorthWest Quadrant	PARKS PARKS	N Quamish Dr/Cascade to ST Thomas More N Quamish Dr/Cascade to ST Thomas More	As Needed As Needed	City City	ROW ROW	weed control, clean-up as necessary weed control, clean-up as necessary
11818	Weed Eat	NorthWest Quadrant	PARKS	N Quamish Dr/Cascade to ST Thomas More	As Needed	City	ROW	weed control, clean-up as necessary weed control, clean-up as necessary
39321	Weed Eat	NorthWest Quadrant	PARKS	N Cedar Rd/Walnut St (Five Mile)	As Needed	City	ROW	weed control, clean-up as necessary
48270	Weed Eat	NorthWest Quadrant	PARKS	N Austin Rd/Quamish to Shulthies	As Needed	City	ROW	weed control, clean-up as necessary
183689	Weed Eat	NorthWest Quadrant	PARKS	N Austin Rd/Quamish to Shulthies	As Needed	City	ROW	weed control, clean-up as necessary
542924	Weed Eat	NorthWest Quadrant	PARKS	N Austin Rd/Quamish to Shulthies	As Needed	City	ROW	weed control, clean-up as necessary
1057	Weed Eat	NorthWest Quadrant NorthWest Quadrant	PARKS	N Austin Rd/Quamish to Shulthies	As Needed	City	ROW	weed control, clean-up as necessary
1857 293646	Weed Eat Weed Eat	NorthWest Quadrant	PARKS PARKS	N Austin Rd/N Cedar Rd N Austin Rd/N Cedar Rd	As Needed As Needed	City City	ROW ROW	weed control, clean-up as necessary weed control, clean-up as necessary
13892	Weed Eat	NorthWest Quadrant	PARKS	N Country Homes/Maple-Ash Couplet Island	As Needed	City	ROW	weed control, clean-up as necessary
	Weed Eat	NorthWest Quadrant	PARKS	W Francis Ave/N Wall St to alley East S side	As Needed	City	ROW	weed control, clean-up as necessary
12483	Weed Eat	NorthWest Quadrant	PARKS	Easement E of N 5Mile Rd/Strong to Heath Ave	As Needed	City	ROW	weed control, clean-up as necessary
1165	Weed Eat	NorthWest Quadrant	PARKS	5Mile Rd/Heath Ave Easement btwn 2706 & 2702	As Needed	City	ROW	weed control, clean-up as necessary
9750	Weed Eat	NorthWest Quadrant		Euclid & Oak SEC	As Needed	City	ROW	weed control, clean-up as necessary
32445 5841	Weed Eat Weed Eat	NorthWest Quadrant NorthWest Quadrant	PARKS PARKS	Bennett & Spruce S side Riverside & North VAC	As Needed As Needed	City	ROW ROW	weed control, clean-up as necessary weed control, clean-up as necessary
6954	Weed Eat	NorthWest Quadrant	PARKS	Riverside & North VAC	As Needed	City City	ROW	weed control, clean-up as necessary weed control, clean-up as necessary
6532	Weed Eat	NorthWest Quadrant	PARKS	Riverside & North VAC	As Needed	City	ROW	weed control, clean-up as necessary
44368	Weed Eat	NorthWest Quadrant	PARKS	Clarke & Elm N side	As Needed	City	ROW	weed control, clean-up as necessary
10730	Weed Eat	NorthWest Quadrant	PARKS	Clarke & Elm N side	As Needed	City	ROW	weed control, clean-up as necessary
14580	Weed Eat	NorthWest Quadrant	PARKS	Clarke & Elm S side	As Needed	City	ROW	weed control, clean-up as necessary
1125 38521	Weed Eat Weed Eat	NorthWest Quadrant NorthWest Quadrant	PARKS PARKS	Clarke & Elm S side	As Needed As Needed	City	ROW ROW	weed control, clean-up as necessary weed control, clean-up as necessary
47717	Weed Eat	NorthWest Quadrant	PARKS	Aubrey L White/7Mile Rd SE of Int Maple/BroadwaytoSummitPkway E side	As Needed	City City	ROW	weed control, clean-up as necessary weed control, clean-up as necessary
7479	Weed Eat	NorthWest Quadrant	PARKS	Alberta & Driscoll S island	As Needed	City	ROW	weed control, clean-up as necessary
14578	Weed Eat	NorthWest Quadrant	PARKS	Maple & Euclid Island on E	As Needed	Street	ROW	weed control, clean-up as necessary
4273	Weed Eat	NorthWest Quadrant	PARKS	Maple & Alice Island on E	As Needed	Street	ROW	weed control, clean-up as necessary
295587	Weed Eat	NorthWest Quadrant	PARKS	River Ridge Blvd/River Edge SE lot by river	As Needed	City	ROW	weed control, clean-up as necessary
15968	Weed Eat	NorthWest Quadrant NorthWest Quadrant	PARKS PARKS	Monroe- Cora to Glass E Side Monroe- Cora to Glass N side	As Needed	Street	ROW ROW	weed control, clean-up as necessary
53056 46062	Weed Eat Weed Eat	NorthWest Quadrant	PARKS	Clarke & Elm S side	As Needed As Needed	Street City	ROW	weed control, clean-up as necessary weed control, clean-up as necessary
57963	Weed Eat	NorthWest Quadrant	PARKS	Indian Trail-N of Blackfoot to Ridgecrest W side	As Needed	Street	ROW	weed control, clean-up as necessary
56806	Weed Eat	NorthWest Quadrant	PARKS	Indian Trail -N of Blackfoot to Ridgecrest E side	As Needed	Street	ROW	weed control, clean-up as necessary
371275	Weed Eat	NorthWest Quadrant	PARKS	5 Mile Retent. Ponds Maple-Francis to Country Home	As Needed	City	ROW	weed control, clean-up as necessary
46037	Weed Eat	NorthWest Quadrant	PARKS	Barnes Rd North Strong to Phoebe	Monthly	City	ROW	irrigation, weed control, clean-up as necessary
28560	Weed Eat	NorthWest Quadrant	PARKS	Barnes Rd South Strong to Phoebe	Monthly As Nooded	City	ROW	irrigation, weed control, clean-up as necessary
285904 76024	Weed Eat Weed Eat	NorthWest Quadrant NorthWest Quadrant	PARKS PARKS	Nine Mile - Royal to City Limits Maple Street Bridge: West by Toll Booth Area	As Needed As Needed	City Street	ROW ROW	weed control and clean-up as necessary weed control, clean-up as necessary
2783	···ccu cat	NorthWest Quadrant	PARKS	W Mission Ave N Normandie St	, is recould	City	ROW	weed condition, cicain up as necessary
30188		NorthWest Quadrant	PARKS	Bridge Ave: City Hall parking lot	As Needed	Water	row/parks	weed control only
15236	Snow	NorthWest Quadrant	WATER	Maple, Broadway Bridge, Ash: West toll booth area	As Needed	Street	Sno	sno removal and weed control as necessary
11795	Snow	NorthWest Quadrant	WATER	Division St Bridge: both sides	As Needed	Street	Sno	sno removal and weed control as necessary
25397	Snow	NorthWest Quadrant	WATER	Monroe St Bridge	As Needed	Street	sno	sno removal and weed control as necessary
6713 17357	Snow Snow	NorthWest Quadrant NorthWest Quadrant	WATER WATER	Post St Bridge: both sides Maple St Bridge: w side of bridge	As Needed	Street Street	sno	sno removal and weed control as necessary
8683	Snow	NorthWest Quadrant	WATER	Maple St Bridge: w side of bridge Five Mile: Cochran to Alberta, w side	As Needed As Needed	City	sno Sno	sno removal and weed control as necessary sno removal and weed control as necessary
130654	Snow	NorthWest Quadrant	WATER	Nine Mile: Royal to Francis	As Needed	City	sno	sno removal and weed control as necessary
3169	Snow	NorthWest Quadrant	WATER	Maple - Main to Water - 53 steps	As Needed	Street	sno	sno removal and weed control as necessary
566	Snow	NorthWest Quadrant	WATER	College Ave - Maple Bridge to Ash - 54 steps	As Needed	Street	sno	sno removal and weed control as necessary

1775	Snow	NorthWest Quadrant	WATER	Cedar - Riverside to Watson - 125 steps	As Needed	Street	sno	sno removal and weed control as necessary
23318	Snow	NorthWest Quadrant	WATER	Five Mile: Austin to Woodside,W & S side	As Needed	Street	sno	sno removal and weed control as necessary
34367	Snow	NorthWest Quadrant	WATER	TJ Meenach: NW Blvd to 1,081'S,e side	As Needed	Street	sno	sno removal and weed control as necessary
816	Snow	NorthWest Quadrant	WATER	Spruce - Riverside to Bennett - 102 steps	As Needed	Street	sno	sno removal and weed control as necessary
214639 48878	Snow Snow	NorthWest Quadrant NorthWest Quadrant	WATER WATER	TJ Meenach Bridge, Petiet:eside of bridge Monroe, Post: Glass to Cora w side, Post to alley	As Needed As Needed	Street Street	sno sno	sno removal and weed control as necessary sno removal and weed control as necessary
69777	Snow	NorthWest Quadrant	WATER	Ash, Maple: Courtland to Fairview w side	As Needed	Street	sno	sno removal and weed control as necessary
6390	NorthWest	NorthWest Quadrant	WATER	Kempe Booster: 9211 N Five Mile	Weekly	Water	water	irrigation,mow,weed control,clean-up as necessary
5747	Riding Mow	NorthWest Quadrant	WATER	Belt St: 2202 W Holyoke	Weekly	Water	water	irrigation,mow,weed control,clean-up as necessary
15380	Riding Mow	NorthWest Quadrant	WATER	Central Ave: 5903 N Normandie	Weekly	Water	water	irrigation,mow,weed control,clean-up as necessary
23254 20634	Riding Mow Riding Mow	NorthWest Quadrant NorthWest Quadrant	WATER WATER	Indian Hills: 4005 W Hiawatha Dr Sundance PRV: 6510 W Sundance	Weekly Weekly	Water Water	water water	irrigation,mow,weed control,clean-up as necessary irrigation,mow,weed control,clean-up as necessary
20034	Weed Eat	NorthWest Quadrant	WATER	Shadle Tank 4404 N Belt	As Needed	Water	water	graffitti removal
18910	Weed Eat	NorthWest Quadrant	WATER	5 Mile Station 2130 W Woodside	As Needed	Water	water	Irrigation,weed control, clean-up as necessary
75296	Weed Eat	NorthWest Quadrant	WATER	Indian Trails Res: 4546 W Strong Rd	As Needed	Water	water	weed control, clean-up as necessary
104631	Weed Eat	NorthWest Quadrant	WATER	Kempe Tank : 3702 W Hawthorne	As Needed	Water	water	weed control, clean-up as necessary
482584	Weed Eat	NorthWest Quadrant	WATER	Midbank Tank wooded area	As Needed	Water	Water	weed control, clean-up as necessary
11800 18504	Weed Eat	NorthWest Quadrant NorthWest Quadrant	WATER WATER	Midbank: 3502 W Excell Ave Shawnee Tanks: 10002 N Wieber Dr	As Needed As Needed	Water Water	water water	weed control, clean-up as necessary
62500	Weed Eat Weed Eat	NorthWest Quadrant	WATER	Strong Rd: 2216 W Strong Rd	As Needed	Water	water	weed control, clean-up as necessary weed control, clean-up as necessary
40278	Weed Eat	NorthWest Quadrant	WATER	Woodridge: 10600 N Wieber Dr	As Needed	Water	water	weed control, clean-up as necessary
302313	Weed Eat	NorthWest Quadrant	WATER	Five Mile Res: 6910 N Belt	Monthly	Water	water	irrigation, weed control, clean-up as necessary
	Planters	NortWest Quadrant	PARKS	1800 W Longfellow	Monthly	City	ROW	Irrigation
20888	NorthEast	SouthEast Quadrant	PARKS	Hartson Ave: N & S swales from Thor to Freya	Weekly	City	4310	irrigation,mow,weed control,clean-up as necessary
44484 87348	Riding Mow	SouthEast Quadrant SouthEast Quadrant	PARKS PARKS	CSO 33-2 902 E Sprague	Monthly	Sewer Sewer	4310 4310	irrigation work only
151535	Riding Mow Riding Mow	SouthEast Quadrant	PARKS	CSO 34-3 21st & Ray CSO 37th & Rebecca	Weekly As Needed	Sewer	4310	irrigation,mow,weed control,clean-up as necessary irrigation,mow,weed control,clean-up as necessary
160064	Riding Mow	SouthEast Quadrant	PARKS	2nd & Perry NWC	2 Weeks	Sewer	4310	irrigation,mow,weed control,clean-up as necessary
5981	South	SouthEast Quadrant	PARKS	Hatch Rd: Island at 57th & Hatch	Weekly	Street	4310	irrigation,mow,weed control,clean-up as necessary
190091	South	SouthEast Quadrant	PARKS	Liberty Park CSO/5th & Denver	Weekly	Sewer	4310	irrigation,mow,weed control,clean-up as necessary
62718	South	SouthEast Quadrant	PARKS	Southeast Blvd: 29th - Regal	Weekly	City	4310	irrigation, mow, weed control, clean-up as necessary
8184 5494	Weed Eat	SouthEast Quadrant	PARKS	42nd-Olympus to Ray (Hazel Creek Trail) Ray-20th to 23rd Ct Drainage	As Needed	Sewer	4310 4310	weed control, clean-up as necessary weed control, clean-up as necessary
2148	Weed Eat Weed Eat	SouthEast Quadrant SouthEast Quadrant	PARKS PARKS	Freya N/O 42nd West side	As Needed As Needed	Sewer Sewer	4310	weed control, clean-up as necessary weed control, clean-up as necessary
17497	Weed Eat	SouthEast Quadrant	PARKS	42nd- W/O Ray (North Side)	As Needed	Sewer	4310	weed control, clean-up as necessary
11272	Weed Eat	SouthEast Quadrant	PARKS	Ashburn Village Pond (3405 E. 47th)	As Needed	Sewer	4310	weed control, clean-up as necessary
16563	Weed Eat	SouthEast Quadrant	PARKS	41st W/O cuba (Next to 4010 E. 41st)	As Needed	Sewer	4310	weed control, clean-up as necessary
14546	Weed Eat	SouthEast Quadrant	PARKS	Crestline 44th to 53rd West side	Monthly	City	4310	weed control, clean-up as necessary
10201	Weed Eat	SouthEast Quadrant	PARKS	Crestline 44th to 53rd East side	Monthly	City	4310	weed control, clean-up as necessary
3722 4024	Weed Eat Weed Eat	SouthEast Quadrant SouthEast Quadrant	PARKS PARKS	Erie @ 1st west side Erie @ 1st east side	As Needed As Needed	City City	4310 4310	weed control & clean up as necessary weed control & clean up as necessary
50997	Weed Eat	SouthEast Quadrant	PARKS	Ponds on 2nd & 3rd @ Florida also swales along 2nd	As Needed	Water	4310	mow, weed control, clean-up as necessary
207166	Weed Eat	SouthEast Quadrant	PARKS	41st to 42nd from Ray St W	As Needed	Street	4310	weed control, clean-up as necessary
186634	Weed Eat	SouthEast Quadrant	PARKS	41st/41st NEC	As Needed	City	4310	weed control, clean-up as necessary
	Weed Eat	SouthEast Quadrant	PARKS	41st to 42nd Ray to Olympus	As Needed	Sewer	4310	weed control, clean-up as necessary
1722	South	SouthEast Quadrant	PARKS	Little Helena: 3423 S. Helena	Weekly	Sewer	4320	irrigation,mow,weed control,clean-up as necessary
8795 607	Weed Eat Weed Eat	SouthEast Quadrant SouthEast Quadrant	PARKS PARKS	Meadow Ln/QualchanSSLiftStation700EMeadowlane Highland Park SS Lift Station 7113 S Brookshire Ct	As Needed As Needed	Sewer Sewer	4320 4320	weed control, clean-up as necessary weed control, clean-up as necessary
007	Planters	SouthEast Quadrant	PARKS	Sprague Grant to Hatch N Side	Monthly	Street	ROW	irrigation, weed control, clean-up as necessary
	Planters	SouthEast Quadrant	PARKS	Sprague Grant to Hatch S side	Monthly	Street	ROW	irrigation, weed control, clean-up as necessary
2529	Planters	SouthEast Quadrant	PARKS	29th & Grand, island W	Monthly	Street	ROW	irrigation,weed control,clean-up as necessary
936	Planters	SouthEast Quadrant	PARKS	Southeast Blvd & Rockwood, island N	Monthly	Street	ROW	irrigation,weed control,clean-up as necessary
1362	Planters	SouthEast Quadrant	PARKS	Southeast Blvd & Rockwood, island S	Monthly	Street	ROW	irrigation,weed control,clean-up as necessary
2708 2114	Planters Planters	SouthEast Quadrant SouthEast Quadrant	PARKS PARKS	Rockwood Blvd: Islands N & S at Cowley Grand Blvd: Islands N & S of 28th Ave	Monthly Monthly	Street City	ROW ROW	weed control, clean-up as necessary irrigation,weed control,clean-up as necessary
4399	Planters	SouthEast Quadrant	PARKS	29th & Grand, island E	Monthly	Street	ROW	irrigation,weed control,clean-up as necessary
2332	Planters	SouthEast Quadrant	PARKS	29th Ave: Island between Garfield & Arthur	Monthly	City	ROW	irrigation weed control, clean-up as necessary
793	Planters	SouthEast Quadrant	PARKS	Grand Blvd: Island at 31st & Grand	Monthly	City	ROW	irrigation weed control, clean-up as necessary
2910	Planters	SouthEast Quadrant	PARKS	Division/I90 east bound off ramp	Monthly	Street	ROW	irrigation, weed control, clean-up as necessary
3371 1786	Planters Planters	SouthEast Quadrant SouthEast Quadrant	PARKS PARKS	Division/I90 west bound off ramp 9th & Altamont planters	Monthly 2 Weeks	Street City	ROW ROW	irrigation, weed control, clean-up as necessary irrigation, weed control, clean-up as necessary
1082	Planters	SouthEast Quadrant	PARKS	5th & Haven Trees	Monthly	Street	ROW	irrigation, weed control, clean-up as necessary
29008	Planters	SouthEast Quadrant	PARKS	Perry - 12th to 8th	Monthly	Street	ROW	irrigation work only
6209	Riding Mow	SouthEast Quadrant	PARKS	Freya St: Island at 2nd & Freya	Weekly	Street	ROW	irrigation,mow,weed control,clean-up as necessary
15340	South	SouthEast Quadrant	PARKS	Rockwood Blvd: Island at 12th & Rockwood	Weekly	Street	ROW	Irrigation,mow,weed control,clean-up as necessary
2538	South	SouthEast Quadrant	PARKS	17th Ave: Island at Martin & 17th	Weekly	Street	ROW	irrigation,mow,weed control,clean-up as necessary
15208 359	SouthEast SouthEast	SouthEast Quadrant SouthEast Quadrant	PARKS PARKS	Myrtle & Windsong 2nd parcel S of Int Rockwood & Arthur	Monthly Monthly	<null> <null></null></null>	ROW ROW	weed control, clean-up as necessary weed control, clean-up as necessary
34488	Weed Eat	SouthEast Quadrant	PARKS	Pittsburg St: Pathway from 8th to 6th	As Needed	City	ROW	weed control, clean-up as necessary
51986	Weed Eat	SouthEast Quadrant	PARKS	31st & Cuba 2nd parcel E	As Needed	City	ROW	weed control, clean-up as necessary
25993	Weed Eat	SouthEast Quadrant	PARKS	31st & Cuba 3rd parcel E	As Needed	City	ROW	weed control, clean-up as necessary
25994	Weed Eat	SouthEast Quadrant	PARKS	31st & Havanna 3rd parcel W	As Needed	City	ROW	weed control, clean-up as necessary
18196 25899	Weed Eat Weed Eat	SouthEast Quadrant SouthEast Quadrant	PARKS PARKS	31st & Havanna 2nd parcel W 31st & Havanna 1st Parcel W	As Needed	City	ROW ROW	weed control, clean-up as necessary weed control, clean-up as necessary
44253	Weed Eat	SouthEast Quadrant	PARKS	32nd & Havanna 1st parcel W	As Needed As Needed	City City	ROW	weed control, clean-up as necessary weed control, clean-up as necessary
6499	Weed Eat	SouthEast Quadrant	PARKS	31st & Havanna 2nd parcel W	As Needed	City	ROW	weed control, clean-up as necessary
6499	Weed Eat	SouthEast Quadrant	PARKS	31st & Havanna 3rd parcel W	As Needed	City	ROW	weed control, clean-up as necessary
6499	Weed Eat	SouthEast Quadrant	PARKS	32nd & Havanna 2nd parcel W	As Needed	City	ROW	weed control, clean-up as necessary
6499	Weed Eat	SouthEast Quadrant	PARKS	32nd & Havanna 3rd parcel W	As Needed	City	ROW	weed control, clean-up as necessary
25994 64983	Weed Eat Weed Eat	SouthEast Quadrant SouthEast Quadrant	PARKS PARKS	32nd & Cuba 2 parcel E 32nd & Cuba 1st parcel E	As Needed As Needed	City City	ROW ROW	weed control, clean-up as necessary weed control, clean-up as necessary
26956	Weed Eat	SouthEast Quadrant	PARKS	41st/41st E to S Trail	As Needed	City	ROW	weed control, clean-up as necessary
11571	Weed Eat	SouthEast Quadrant	PARKS	44th/ Myrtle to Freya N side	As Needed	City	ROW	weed control, clean-up as necessary
8370	Weed Eat	SouthEast Quadrant	PARKS	44th/Myrtle to Freya S side	As Needed	City	ROW	weed control, clean-up as necessary
18300	Weed Eat	SouthEast Quadrant	PARKS	9th & N Altamont Blvd NWC	As Needed	City	ROW	weed control, clean-up as necessary
7509	Weed Eat	SouthEast Quadrant	PARKS	Havanna- 37th to 43rd W side	As Needed	Street	ROW	weed control, clean-up as necessary
5439	Weed Eat	SouthEast Quadrant	PARKS	Havanna- 37th to Paririe Lane Ct W side	As Needed	Street	ROW	weed control, clean-up as necessary
10574 8276	Weed Eat Weed Eat	SouthEast Quadrant SouthEast Quadrant	PARKS PARKS	Havanna- 38th to 47th Ct E side Havanna- 38th to Windsong Ave E side	As Needed As Needed	Street Street	ROW ROW	weed control, clean-up as necessary weed control, clean-up as necessary
229758	Weed Eat	SouthEast Quadrant	PARKS	35th Ave: Island from Regal to Havana	As Needed	Street	ROW	weed control, clean-up as necessary
425785		SouthEast Quadrant		Mission-Ruby to Perry Islands		<null></null>	row/parks	mow, weed control, clean-up as necessary
622	Snow	SouthEast Quadrant	WATER	Perry - 20th to Overbluff - 64 steps	As Needed	Street	sno	sno removal and weed control as necessary
294	Snow	SouthEast Quadrant	WATER	Altamont - Jaques to Altamont Trail - 24 steps	As Needed	Street	Sno	sno removal and weed control as necessary
331	Snow	SouthEast Quadrant	WATER	Pittsburg - 7th to 8th - 24 steps	As Needed	Street	Sno	sno removal and weed control as necessary
387 10308	Snow Planters	SouthEast Quadrant SouthEast Quadrant	WATER WATER	Pittsburg - Hartson to 7th - 36 steps 14th & Grand: 1330 S Grand	As Needed Monthly	Street Water	Sno water	sno removal and weed control as necessary irrigation, weed control, clean-up as necessary
288484	Riding Mow	SouthEast Quadrant	WATER	Lincoln Heights: 2418 S Ray	Weekly	Water	water	irrigation, weed control, clean-up as necessary irrigation,mow,weed control,clean-up as necessary
32980	Riding Mow	SouthEast Quadrant	WATER	Lincoln Heights Booster: 2308 S Ray	Weekly	Water	water	irrigation,mow,weed control,clean-up as necessary
83108	Riding Mow	SouthEast Quadrant	WATER	Ray Street: 607 S Ray	Weekly	Water	water	irrigation,mow,weed control,clean-up as necessary

9237	Riding Mow	SouthEast Quadrant	WATER	Division & Manito: 3519 S Manito Blvd	Weekly	Water	water	irrigation,mow,weed control,clean-up as necessary
25476	Riding Mow	SouthEast Quadrant	WATER	33rd & Lamonte: 3216 S Lamonte	Weekly	Water	water	irrigation,mow,weed control,clean-up as necessary
22211	Riding Mow	SouthEast Quadrant	WATER	South View Booster 5601 S Savannah Rd	Weekly	Water	water	irrigation,mow,weed control,clean-up as necessary
218186	Riding Mow	SouthEast Quadrant	WATER	Rockwood Vista: 1024 S Southweast Blvd	Weekly	Water	water	irrigation,mow,weed control,clean-up as necessary
95278	Riding Mow	SouthEast Quadrant	WATER	Garden Park: 2403 E 37th	Weekly	Water	water	irrigation,mow,weed control,clean-up as necessary
32305	Riding Mow	SouthEast Quadrant	WATER	35th & Ray: 3444 S Ray	Weekly	Water	water	irrigation,mow,weed control,clean-up as necessary
86496	Weed Eat	SouthEast Quadrant	WATER	South View Res 5726 S Savannah	As Needed	Water	water	weed control, clean-up as necessary
54014 23209	Weed Eat Weed Eat	SouthEast Quadrant SouthEast Quadrant	WATER WATER	Havana Well Site 6th & Havana	As Needed	Water Water	water water	weed control, clean-up as necessary
52047	Weed Eat	SouthEast Quadrant	WATER	9th & Pine: 24 E 9th Ave Glennaire: 5603 S Savannah	As Needed As Needed	Water	water	irrigation, weed control, clean-up as necessary weed control, clean-up as necessary
178970	Weed Eat	SouthEast Quadrant	WATER	Brown Park: 4327 E 57th	As Needed	Water	water	weed control, clean-up as necessary weed control, clean-up as necessary
49457	Riding Mow	SouthWest Quadrant	PARKS	4th Madison to Monroe	Weekly	Sewer	4310	irrigation,mow,weed control,clean-up as necessary
904	Weed Eat	SouthWest Quadrant	PARKS	16th & Chestnut (1527 S. Chestnut E. End)	As Needed	Sewer	4310	weed control, clean-up as necessary
7500	Weed Eat	SouthWest Quadrant	PARKS	12th & Spruce	As Needed	Sewer	4310	weed control, clean-up as necessary
4346	Weed Eat	SouthWest Quadrant	PARKS	13th W/O Ash Pond (1715 W. 13th)	As Needed	Sewer	4310	weed control, clean-up as necessary
17541	South	SouthWest Quadrant	PARKS	Eagle Ridge SS Lift Station 5701 S Laurelcrest Ct	Weekly	Sewer	4320	irrigation,mow,weed control,clean-up as necessary
2904	Weed Eat	SouthWest Quadrant	PARKS	Hayford SS Lift Station 10501 W Hallett Rd	As Needed	Sewer	4320	weed control, clean-up as necessary
4010	Planters	SouthWest Quadrant	PARKS	Downtown trees section 5 Post St Tap	Monthly	City	DSP	irrigation work only
190115	Planters	SouthWest Quadrant	PARKS	Downtown trees section 3 Stevens St Tap	Monthly	City	DSP	irrigation work only
192911	Planters	SouthWest Quadrant	PARKS	Downtown trees section 4 Lincoln St tap	Monthly	City	DSP	irrigation work only
4955	Planters	SouthWest Quadrant	PARKS	Grand Blvd: Island west at Sumner & Division	Monthly	City	ROW	irrigation,weed control,clean-up as necessary
897	Planters	SouthWest Quadrant	PARKS	Monroe St: Island at 12th & Monroe	Monthly	City	ROW	irrigation, weed control, clean-up as necessary
1193	Planters	SouthWest Quadrant	PARKS	Sunset Blvd: Island at 2nd & Sunset	As Needed	Street	ROW	weed control, clean-up as necessary
17089	Planters	SouthWest Quadrant	PARKS	Monroe-9th to 17th East Side	Monthly	City	ROW	irrigation, weed control, clean-up as necessary
16366	Planters	SouthWest Quadrant	PARKS	Monroe-9th to 17th West Side	Monthly	City	ROW	irrigation, weed control, clean-up as necessary
3121	Planters	SouthWest Quadrant	PARKS	Washington St: Island at Washington & 8th	Monthly	Street	ROW	weed control, clean-up as necessary
9898	Planters	SouthWest Quadrant	PARKS	Monroe- 4th to 5th W Side	Monthly	City	ROW	irrigation,weed control,clean-up as necessary
6611	Planters	SouthWest Quadrant	PARKS	Monroe-3rd to Freeway Ave E Side	Monthly	City	ROW	irrigation,weed control,clean-up as necessary
17009	Planters	SouthWest Quadrant	PARKS	Monroe-6th to 8th W Side	Monthly	City	ROW	irrigation,weed control,clean-up as necessary
1550	Planters	SouthWest Quadrant	PARKS	Lincoln/I90 west bound off ramp E Side	Monthly	Street	ROW	irrigation, weed control, clean-up as necessary
1267	Planters	SouthWest Quadrant	PARKS	4th & Lincoln	Monthly	Street	ROW	irrigation, weed control, clean-up as necessary
2507	Planters	SouthWest Quadrant	PARKS	4th & Freeway	Monthly	Street	ROW	irrigation,weed control,clean-up as necessary
4032	Planters	SouthWest Quadrant	PARKS	Monroe @ 7th 3 Islands	Monthly	Street	ROW	irrigation,weed control,clean-up as necessary
1002189	Planters	SouthWest Quadrant	PARKS	I-90: Both sides Maple to Division	Monthly	Street	ROW	irrigation,weed control,clean-up as necessary
68896	Riding Mow Riding Mow	SouthWest Quadrant	PARKS	Maple Bridge South	Weekly	City	ROW	irrigation,mow,weed control,clean-up as necessary
9023		SouthWest Quadrant SouthWest Quadrant	PARKS	Maple & Pacific Island	Weekly	City	ROW	irrigation,mow,weed control,clean-up as necessary irrigation,mow,weed control,clean-up as necessary
1307 5146	Riding Mow Riding Mow		PARKS PARKS	1500 W 10th N side paking strip	Weekly	City Street	ROW ROW	irrigation,mow,weed control,clean-up as necessary
21350	Riding Mow	SouthWest Quadrant SouthWest Quadrant	PARKS	Coeur 'd Alene St: Island N of 10th St 4th & Jefferson	Weekly Weekly	Street	ROW	irrigation,mow,weed control,clean-up as necessary irrigation,mow,weed control,clean-up as necessary
6720	Riding Mow	SouthWest Quadrant	PARKS	Maple St: Islands N & S at 10th & Maple	Weekly	Street	ROW	irrigation,mow,weed control,clean-up as necessary
20907	Riding Mow	SouthWest Quadrant	PARKS	Walnut&10, S of 10th, island and E side of Walnut St	Weekly	Street	ROW	irrigation,mow,weed control,clean-up as necessary
9340	Riding Mow	SouthWest Quadrant	PARKS	Cedar St: Island at 11th & Cedar	Weekly	Street	ROW	irrigation,mow,weed control,clean-up as necessary
2397	South	SouthWest Quadrant	PARKS	Monroe @ 14th Pocket park East side	Weekly	City	ROW	irrigation,mow,weed control,clean-up as necessary
1439	South	SouthWest Quadrant	PARKS	Pacific Ave: Island at Cannon & Pacific	Monthly	City	ROW	irrigation work only
30043	South	SouthWest Quadrant	PARKS	Walnut St: N & S Island of 1st St	Weekly	Street	ROW	irrigation,mow,weed control,clean-up as necessary
4777	South	SouthWest Quadrant	PARKS	Post St: Island at 20th & Post	Monthly	City	ROW	irrigation, weed control, clean-up as necessary
1607	South	SouthWest Quadrant	PARKS	Grove St: Island at 14th & Grove	Weekly	Street	ROW	irrigation,mow,weed control,clean-up as necessary
4477	South	SouthWest Quadrant	PARKS	Bernard St: Island at 14th & Bernard	2-3 Days	Street	ROW	weed control, clean-up
8783	South	SouthWest Quadrant	PARKS	Grove St: Island at Sumner & Grove	Weekly	Street	ROW	irrigation,mow,weed control,clean-up as necessary
2185	South	SouthWest Quadrant	PARKS	4th & Division monument	As Needed	City	ROW	irrigation,weed control,clean-up as necessary
5486	South	SouthWest Quadrant	PARKS	Grand Blvd: Cliff & Grand Blvd	Weekly	Street	ROW	irrigation,mow,weed control,clean-up as necessary
7425	SouthWest	SouthWest Quadrant	PARKS	15th & Milton NEC	Monthly	<null></null>	ROW	weed control, clean-up as necessary
15241	Weed Eat	SouthWest Quadrant	PARKS	Sunset & 6th S side	As Needed	Street	ROW	weed control, clean-up as necessary
28954	Weed Eat	SouthWest Quadrant	PARKS	Sunset & Coeur d'Alene S side	As Needed	Street	ROW	weed control, clean-up as necessary
186	Weed Eat	SouthWest Quadrant	PARKS	Sunset S side N side of 905 S Buena Vista Dr	As Needed	<null></null>	ROW	weed control, clean-up as necessary
11255	Weed Eat	SouthWest Quadrant	PARKS	Rosamond & 10th SWC	As Needed	Street	ROW	weed control, clean-up as necessary
	Weed Eat	SouthWest Quadrant	PARKS	Cochran & 15th SEC	As Needed	Street	ROW	weed control, clean-up as necessary
21750							ROW	
29555	Weed Eat	SouthWest Quadrant	PARKS	Cochran & 16th NEC	As Needed	Street		weed control, clean-up as necessary
29555 248993	Weed Eat	SouthWest Quadrant SouthWest Quadrant	PARKS	Btwn Sunset & Rosamond W of Fst N side	As Needed	Street	ROW	weed control, clean-up as necessary
29555 248993 29698	Weed Eat Weed Eat	SouthWest Quadrant SouthWest Quadrant SouthWest Quadrant	PARKS PARKS	Btwn Sunset & Rosamond W of Fst N side Government Way & 3rd W side	As Needed As Needed	Street Street	ROW ROW	weed control, clean-up as necessary weed control, clean-up as necessary
29555 248993 29698 3647	Weed Eat Weed Eat Weed Eat	SouthWest Quadrant SouthWest Quadrant SouthWest Quadrant SouthWest Quadrant	PARKS PARKS PARKS	Btwn Sunset & Rosamond W of Fst N side Government Way & 3rd W side 9th & Garrett Island	As Needed As Needed As Needed	Street Street Street	ROW ROW ROW	weed control, clean-up as necessary weed control, clean-up as necessary weed control, clean-up
29555 248993 29698 3647 6307	Weed Eat Weed Eat	SouthWest Quadrant SouthWest Quadrant SouthWest Quadrant SouthWest Quadrant SouthWest Quadrant	PARKS PARKS	Btwn Sunset & Rosamond W of Fst N side Government Way & 3rd W side 9th & Garrett Island Ben Garnett Wy: Island between Cliff & Sumner	As Needed As Needed	Street Street Street Street	ROW ROW ROW	weed control, clean-up as necessary weed control, clean-up as necessary weed control, clean-up weed control, clean-up
29555 248993 29698 3647 6307 55217	Weed Eat Weed Eat Weed Eat	SouthWest Quadrant SouthWest Quadrant SouthWest Quadrant SouthWest Quadrant SouthWest Quadrant SouthWest Quadrant	PARKS PARKS PARKS	Btwn Sunset & Rosamond W of Fst N side Government Way & 3rd W side 9th & Garrett Island Ben Garnett Wy: Island between Cliff & Sumner Sunset Blvd W of Fst S side	As Needed As Needed As Needed	Street Street Street Street <null></null>	ROW ROW ROW ROW	weed control, clean-up as necessary weed control, clean-up as necessary weed control, clean-up weed control, clean-up weed control, clean-up as necessary
29555 248993 29698 3647 6307 55217 64504	Weed Eat Weed Eat Weed Eat Weed Eat	SouthWest Quadrant SouthWest Quadrant SouthWest Quadrant SouthWest Quadrant SouthWest Quadrant SouthWest Quadrant SouthWest Quadrant	PARKS PARKS PARKS PARKS	Btwn Sunset & Rosamond W of Fst N side Government Way & 3rd W side 9th & Garrett Island Ben Garnett Wy: Island between Cliff & Sumner Sunset Blvd W of Fst S side 1st & Bernard Train Station	As Needed As Needed As Needed As Needed	Street Street Street <null> <null></null></null>	ROW ROW ROW ROW ROW	weed control, clean-up as necessary weed control, clean-up as necessary weed control, clean-up weed control, clean-up weed control, clean-up as necessary weed control, clean-up as necessary
29555 248993 29698 3647 6307 55217 64504 7720	Weed Eat Weed Eat Weed Eat Weed Eat	SouthWest Quadrant SouthWest Quadrant SouthWest Quadrant SouthWest Quadrant SouthWest Quadrant SouthWest Quadrant SouthWest Quadrant SouthWest Quadrant	PARKS PARKS PARKS PARKS WATER	Btwn Sunset & Rosamond W of Fst N side Government Way & 3rd W side 9th & Garrett Island Ben Garnett Wy: Island between Cliff & Sumner Sunset Blvd W of Fst S side 1st & Bernard Train Station Grand Blvd, Sumner: Cliff to 12th w side	As Needed As Needed As Needed As Needed	Street Street Street Street <null> <null> Street</null></null>	ROW ROW ROW ROW row/privat	weed control, clean-up as necessary weed control, clean-up as necessary weed control, clean-up weed control, clean-up weed control, clean-up as necessary weed control, clean-up as necessary sno removal and weed control as necessary
29555 248993 29698 3647 6307 55217 64504 7720 1473	Weed Eat Weed Eat Weed Eat Weed Eat Snow Snow	SouthWest Quadrant SouthWest Quadrant SouthWest Quadrant SouthWest Quadrant SouthWest Quadrant SouthWest Quadrant SouthWest Quadrant SouthWest Quadrant SouthWest Quadrant	PARKS PARKS PARKS PARKS WATER WATER	Btwn Sunset & Rosamond W of Fst N side Government Way & 3rd W side 9th & Garrett Island Ben Garnett Wy: Island between Cliff & Sumner Sunset Blvd W of Fst S side 1st & Bernard Train Station Grand Blvd, Sumner: Cliff to 12th w side Maple St Foot Bridge: entire walkway	As Needed As Needed As Needed As Needed As Needed As Needed	Street Street Street Street <null> <null> Street Street</null></null>	ROW ROW ROW ROW ROW row/privat sno sno	weed control, clean-up as necessary weed control, clean-up as necessary weed control, clean-up weed control, clean-up weed control, clean-up as necessary weed control, clean-up as necessary sno removal and weed control as necessary sno removal and weed control as necessary
29555 248993 29698 3647 6307 55217 64504 7720 1473 4243	Weed Eat Weed Eat Weed Eat Weed Eat Snow Snow Snow	SouthWest Quadrant SouthWest Quadrant	PARKS PARKS PARKS PARKS WATER WATER WATER	Btwn Sunset & Rosamond W of Fst N side Government Way & 3rd W side 9th & Garrett Island Ben Garnett Wy: Island between Cliff & Sumner Sunset Blvd W of Fst S side 1st & Bernard Train Station Grand Blvd, Sumner: Cliff to 12th w side Maple St Foot Bridge: entire walkway 1st St & Riverside Bridges: s side on 1st	As Needed	Street Street Street <null> <null> Street Street Street Street Street Street</null></null>	ROW ROW ROW ROW ROW row/privat sno sno	weed control, clean-up as necessary weed control, clean-up as necessary weed control, clean-up weed control, clean-up weed control, clean-up weed control, clean-up as necessary weed control, clean-up as necessary sno removal and weed control as necessary sno removal and weed control as necessary sno removal and weed control as necessary
29555 248993 29698 3647 6307 55217 64504 7720 1473	Weed Eat Weed Eat Weed Eat Weed Eat Snow Snow	SouthWest Quadrant SouthWest Quadrant SouthWest Quadrant SouthWest Quadrant SouthWest Quadrant SouthWest Quadrant SouthWest Quadrant SouthWest Quadrant SouthWest Quadrant	PARKS PARKS PARKS PARKS WATER WATER	Btwn Sunset & Rosamond W of Fst N side Government Way & 3rd W side 9th & Garrett Island Ben Garnett Wy: Island between Cliff & Sumner Sunset Blvd W of Fst S side 1st & Bernard Train Station Grand Blvd, Sumner: Cliff to 12th w side Maple St Foot Bridge: entire walkway	As Needed As Needed As Needed As Needed As Needed As Needed	Street Street Street Street <null> <null> Street Street</null></null>	ROW ROW ROW ROW ROW row/privat sno sno	weed control, clean-up as necessary weed control, clean-up as necessary weed control, clean-up weed control, clean-up weed control, clean-up as necessary weed control, clean-up as necessary sno removal and weed control as necessary sno removal and weed control as necessary
29555 248993 29698 3647 6307 55217 64504 7720 1473 4243 16062	Weed Eat Weed Eat Weed Eat Weed Eat Snow Snow Snow Snow	SouthWest Quadrant	PARKS PARKS PARKS PARKS WATER WATER WATER WATER Water	Btwn Sunset & Rosamond W of Fst N side Government Way & 3rd W side 9th & Garrett Usland Ben Garnett Wy: Island between Cliff & Sumner Sunset Blvd W of Fst S side 1st & Bernard Train Station Grand Blvd, Sumner: Cliff to 12th w side Maple St Foot Bridge: entire walkway 1st St & Riverside Bridges: s side on 1st Ben Garnett Way,9th Bridge, Cliff Bridge: eside	As Needed	Street Street Street Street <null> <null> Street Street Street Street Street Street</null></null>	ROW ROW ROW ROW row/privat sno sno sno	weed control, clean-up as necessary weed control, clean-up as necessary weed control, clean-up weed control, clean-up weed control, clean-up weed control, clean-up as necessary weed control, clean-up as necessary sno removal and weed control as necessary
29555 248993 29698 3647 6307 55217 64504 7720 1473 4243 16062 4501	Weed Eat Weed Eat Weed Eat Weed Eat Snow Snow Snow Snow Snow	SouthWest Quadrant	PARKS PARKS PARKS PARKS WATER WATER WATER WATER WATER WATER WATER	Btwn Sunset & Rosamond W of Fst N side Government Way & 3rd W side 9th & Garrett Island Ben Garnett Wy: Island between Cliff & Sumner Sunset Blvd W of Fst S side 1st & Bernard Train Station Grand Blvd, Sumner: Cliff to 12th w side Maple St Foot Bridge: entire walkway 1st St & Riverside Bridges: side on 1st Ben Garnett Way,9th Bridge, Cliff Bridge: eside Rosamond - 10th to D st	As Needed	Street Street Street Street <null> <null> Street Street Street Street Street Street Street Street</null></null>	ROW ROW ROW ROW ROW row/privat sno sno sno sno	weed control, clean-up as necessary weed control, clean-up as necessary weed control, clean-up weed control, clean-up weed control, clean-up weed control, clean-up as necessary weed control, clean-up as necessary sno removal and weed control as necessary
29555 248993 29698 3647 6307 55217 64504 7720 1473 4243 16062 4501 9592 21642 58075	Weed Eat Weed Eat Weed Eat Weed Eat Snow Snow Snow Snow Snow Snow Snow Snow	SouthWest Quadrant	PARKS PARKS PARKS WATER WATER WATER WATER WATER WATER WATER WATER WATER	Btwn Sunset & Rosamond W of Fst N side Government Way & 3rd W side 9th & Garrett Usland Ben Garnett Wy: Island between Cliff & Sumner Sunset Bivd W of Fst S side 1st & Bernard Train Station Grand Bivd, Sumner: Cliff to 12th w side Maple St Foot Bridge: entire walkway 1st St & Riverside Bridges: side on 1st Ben Garnett Way,9th Bridge, Cliff Bridge: eside Rosamond - 10th to D st Inland Empire, 11th St Bridge: e sidewalk 9th to	As Needed	Street Street Street Street <null> <null> Street Street Street Street Street Street Street Street Street</null></null>	ROW ROW ROW ROW ROW row/privat sno sno sno sno	weed control, clean-up as necessary weed control, clean-up as necessary weed control, clean-up weed control, clean-up weed control, clean-up weed control, clean-up as necessary weed control, clean-up as necessary sno removal and weed control as necessary
29555 248993 29698 3647 6307 55217 64504 7720 1473 4243 16062 4501 9592 21642 58075 56736	Weed Eat Weed Eat Weed Eat Weed Eat Snow Snow Snow Snow Snow Snow Snow Snow	SouthWest Quadrant	PARKS PARKS PARKS PARKS WATER	Btwn Sunset & Rosamond W of Fst N side Government Way & 3rd W side 9th & Garrett Island Ben Garnett Wy: Island between Cliff & Sumner Sunset Blvd W of Fst S side 1st & Bernard Train Station Grand Blvd, Sumner: Cliff to 12th w side Maple St Foot Bridge: entire walkway 1st St & Riverside Bridges: side on 1st Ben Garnett Way,9th Bridge, Cliff Bridge: eside Rosamond - 10th to D st Inland Empire, 11th St Bridge: e sidewalk 9th to 3rd, Sunsent, Oak: Sidewalk areas	As Needed	Street Street Street Street <null> <null> Street Street</null></null>	ROW ROW ROW ROW ROW row/privat sno sno sno sno	weed control, clean-up as necessary weed control, clean-up as necessary weed control, clean-up weed control, clean-up weed control, clean-up weed control, clean-up as necessary weed control, clean-up as necessary sno removal and weed control as necessary
29555 248993 29698 3647 6307 55217 64504 7720 1473 4243 16062 4501 9592 21642 58075	Weed Eat Weed Eat Weed Eat Weed Eat Weed Eat Snow Snow Snow Snow Snow Snow Snow Snow	SouthWest Quadrant	PARKS PARKS PARKS PARKS WATER	Btwn Sunset & Rosamond W of Fst N side Government Way & 3rd W side 9th & Garrett Island Ben Garnett Wy: Island between Cliff & Sumner Sunset Blvd W of Fst S side 1st & Bernard Train Station Grand Blvd, Sumner: Cliff to 12th w side Maple St Foot Bridge: entire walkway 1st St & Riverside Bridges: s side on 1st Ben Garnett Way,9th Bridge, Cliff Bridge: eside Rosamond - 10th to D st Inland Empire, 11th St Bridge: e sidewalk 9th to 3rd, Sunsent, Oak: Sidewalk areas Sunset Blvd, Cannon, 4th	As Needed	Street Street Street Street <null> Street Street</null>	ROW ROW ROW ROW ROW row/privat sno sno sno sno sno sno	weed control, clean-up as necessary weed control, clean-up as necessary weed control, clean-up weed control, clean-up weed control, clean-up weed control, clean-up as necessary weed control, clean-up as necessary sno removal and weed control as necessary
29555 248993 29698 3647 6307 55217 64504 7720 1473 4243 16062 4501 9592 21642 58075 56736 13655 14722	Weed Eat Weed Eat Weed Eat Weed Eat Weed Fat Snow Snow Snow Snow Snow Snow Snow Snow	SouthWest Quadrant	PARKS PARKS PARKS PARKS WATER	Btwn Sunset & Rosamond W of Fst N side Government Way & 3rd W side 9th & Garrett Usland Ben Garnett Wy: Island between Cliff & Sumner Sunset Bivd W of Fst S side 1st & Bernard Train Station Grand Bivd, Sumner: Cliff to 12th w side Maple St Foot Bridge: entire walkway 1st St & Riverside Bridges: side on 1st Ben Garnett Way,9th Bridge, Cliff Bridge: eside Rosamond - 10th to D st Inland Empire, 11th St Bridge: e sidewalk 9th to 3rd, Sunsent, Oak: Sidewalk areas Sunset Bivd, Cannon, 4th Sunset,7th, 6th, Inland Empire, Coeur D Alene:	As Needed	Street Street Street Street <null> <null> Street Street</null></null>	ROW ROW ROW ROW ROW row/privat sno sno sno sno sno sno	weed control, clean-up as necessary weed control, clean-up as necessary weed control, clean-up weed control, clean-up weed control, clean-up weed control, clean-up as necessary weed control, clean-up as necessary sno removal and weed control as necessary
29555 248993 3647 6307 55217 64504 7720 1473 4243 16062 4501 9592 21642 58075 56736 13655 14722 4581	Weed Eat Weed Eat Weed Eat Weed Eat Snow Snow Snow Snow Snow Snow Snow Sno	SouthWest Quadrant	PARKS PARKS PARKS PARKS WATER	Btwn Sunset & Rosamond W of Fst N side Government Way & 3rd W side 9th & Garrett Usland Ben Garnett Wy: Island between Cliff & Sumner Sunset Blvd W of Fst S side 1st & Bernard Train Station Grand Blvd, Sumner: Cliff to 12th w side Maple St Foot Bridge: entire walkway 1st St & Riverside Bridges: s side on 1st Ben Garnett Way,9th Bridge, Cliff Bridge: eside Rosamond - 10th to D st Inland Empire, 11th St Bridge: e sidewalk 9th to 3rd, Sunsent, Oak: Sidewalk areas Sunset Blvd, Cannon, 4th Sunset,7th, 6th, Inland Empire, Coeur D Alene: Inland Empire: 7th to 9th east sidewalk Chestnut & Inland Empire Bridge: Both sides, w sid Sunset Hwy: both side of sidewalk to Indeke	As Needed	Street	ROW ROW ROW ROW row/privat sno sno sno sno sno sno sno	weed control, clean-up as necessary weed control, clean-up as necessary weed control, clean-up weed control, clean-up weed control, clean-up weed control, clean-up as necessary weed control, clean-up as necessary sno removal and weed control as necessary
29555 248993 3647 6307 55217 64504 7720 1473 16062 4501 9592 21642 58075 56736 13655 14722 45871 57007	Weed Eat Weed Eat Weed Eat Weed Eat Snow Snow Snow Snow Snow Snow Snow Sno	SouthWest Quadrant SouthWest Qua	PARKS PARKS PARKS PARKS WATER	Btwn Sunset & Rosamond W of Fst N side Government Way & 3rd W side 9th & Garrett Usland Ben Garnett Wy: Island between Cliff & Sumner Sunset Blvd W of Fst S side 1st & Bernard Train Station Grand Blvd, Sumner: Cliff to 12th w side Maple St Foot Bridge: entire walkway 1st St & Riverside Bridges: side on 1st Ben Garnett Way,9th Bridge, Cliff Bridge: eside Rosamond - 10th to D st Inland Empire, 11th St Bridge: e sidewalk 9th to 3rd, Sunsent, Oak: Sidewalk areas Sunset Blvd, Cannon, 4th Sunset,7th, 6th, Inland Empire, Coeur D Alene: Inland Empire: 7th to 9th east sidewalk Chestnut & Inland Empire Bridge: Both sides, w sid Sunset Hwy: both side of sidewalk to Lindeke Government Way, Milton: Sunset to 190 both sides	As Needed	Street Street Street Street <null> <null> Street Street</null></null>	ROW ROW ROW ROW ROW ROW ROW row/privat sno	weed control, clean-up as necessary weed control, clean-up as necessary weed control, clean-up weed control, clean-up weed control, clean-up weed control, clean-up as necessary weed control, clean-up as necessary sno removal and weed control as necessary sno removal and seed control as necessary sno removal snow snow snow snow snow snow snow snow
29555 248993 3647 6307 55217 64504 7720 4243 16062 4501 9592 21642 258075 56736 13655 14722 48871 57007	Weed Eat Weed Eat Weed Eat Weed Eat Weed Eat Snow Snow Snow Snow Snow Snow Snow Snow	SouthWest Quadrant	PARKS PARKS PARKS PARKS PARKS WATER	Btwn Sunset & Rosamond W of Fst N side Government Way & 3rd W side 9th & Garrett Island Ben Garnett Wy: Island between Cliff & Sumner Sunset Blvd W of Fst S side 1st & Bernard Train Station Grand Blvd, Sumner: Cliff to 12th w side Maple St Foot Bridge: entire walkway 1st St & Riverside Bridges: s side on 1st Ben Garnett Way,9th Bridge, Cliff Bridge: eside Rosamond - 10th to D st Inland Empire, 11th St Bridge: e sidewalk 9th to 3rd, Sunsent, Oak: Sidewalk areas Sunset Blvd, Cannon, 4th Sunset,7th, 6th, Inland Empire, Coeur D Alene: Inland Empire: 7th to 9th east sidewalk Chestnut & Inland Empire Bridge: Both sides, w sid Sunset Hwy: both side of sidewalk to Lindeke Government Way, Millton: Sunset to 190 both sides Government Way: 190 bridge to 13th w side	As Needed	Street	ROW ROW ROW ROW ROW ROW ROW row/privat sno	weed control, clean-up as necessary weed control, clean-up as necessary weed control, clean-up weed control, clean-up weed control, clean-up weed control, clean-up as necessary weed control, clean-up as necessary sno removal and weed control as necessary
29555 248993 3647 6307 55217 64504 7720 1473 4243 16062 9592 21642 58075 56736 13655 14722 45871 57007 12666 1541	Weed Eat Weed Eat Weed Eat Weed Eat Snow Snow Snow Snow Snow Snow Snow Sno	SouthWest Quadrant SouthWest	PARKS PARKS PARKS PARKS WATER	Btwn Sunset & Rosamond W of Fst N side Government Way & 3rd W side 9th & Garrett Usland Ben Garnett Wy: Island between Cliff & Sumner Sunset Blvd W of Fst S side 1st & Bernard Train Station Grand Blvd, Sumner: Cliff to 12th w side Maple St Foot Bridge: entire walkway 1st St & Riverside Bridges: side on 1st Ben Garnett Way,9th Bridge, Cliff Bridge: eside Rosamond - 10th to D st Inland Empire, 11th St Bridge: e sidewalk 9th to 3rd, Sunsent, Oak: Sidewalk areas Sunset Blvd, Cannon, 4th Sunset,7th, 6th, Inland Empire, Coeur D Alene: Inland Empire: 7th to 9th east sidewalk Chestnut & Inland Empire Bridge: Both sides, w sid Sunset Hwy: both side of sidewalk to Indeke Government Way, Milton: Sunset to 190 both sides Government Way, 190 bridge to 13th w side Rosamond Bridge: e sidewalk	As Needed	Street	ROW ROW ROW ROW ROW ROW ROW row/privat sno	weed control, clean-up as necessary weed control, clean-up as necessary weed control, clean-up as necessary weed control, clean-up as necessary sno removal and weed control as necessary sno removal and seed control as necessary sno removal snow snow snow snow snow snow snow snow
29555 248993 3647 6307 55217 64504 7720 1473 16062 4501 9592 21642 58075 56736 13655 14722 1707 12666 1541	Weed Eat Weed Eat Weed Eat Weed Eat Snow Snow Snow Snow Snow Snow Snow Sno	SouthWest Quadrant SouthWest Qua	PARKS PARKS PARKS PARKS PARKS WATER	Btwn Sunset & Rosamond W of Fst N side Government Way & 3rd W side 9th & Garrett Island Ben Garnett Wy: Island between Cliff & Sumner Sunset Blvd W of Fst S side 1st & Bernard Train Station Grand Blvd, Sumner: Cliff to 12th w side Maple St Foot Bridge: entire walkway 1st St & Riverside Bridges: side on 1st Ben Garnett Way,9th Bridge, Cliff Bridge: eside Rosamond - 10th to D st Inland Empire, 11th St Bridge: e sidewalk 9th to 3rd, Sunsent, Oak: Sidewalk areas Sunset Blvd, Cannon, 4th Sunset,7th, 6th, Inland Empire, Coeur D Alene: Inland Empire: 7th to 9th east sidewalk Chestnut & Inland Empire Bridge: Both sides, w sid Sunset Hvy; both side of sidewalk to Lindeke Government Way: 190 bridge to 13th w side Rosamond Bridge: e sidewalk Government: Hartson to Sunset, w sidewalk	As Needed	Street	ROW ROW ROW ROW ROW ROW row/privat sno	weed control, clean-up as necessary weed control, clean-up as necessary weed control, clean-up as necessary weed control, clean-up as necessary sno removal and weed control as necessary
29555 248993 3647 6307 55217 64504 7720 1473 4243 16062 9592 21642 58075 56736 13655 14722 45871 57007 12666 1541	Weed Eat Weed Eat Weed Eat Weed Eat Snow Snow Snow Snow Snow Snow Snow Sno	SouthWest Quadrant SouthWest	PARKS PARKS PARKS PARKS WATER	Btwn Sunset & Rosamond W of Fst N side Government Way & 3rd W side 9th & Garrett Island Ben Garnett Wy: Island between Cliff & Sumner Sunset Blvd W of Fst S side 1st & Bernard Train Station Grand Blvd, Sumner: Cliff to 12th w side Maple St Foot Bridge: entire walkway 1st St & Riverside Bridges: s side on 1st Ben Garnett Way,9th Bridge, Cliff Bridge: eside Rosamond - 10th to D st Inland Empire, 11th St Bridge: e sidewalk 9th to 3rd, Sunsent, Oak: Sidewalk areas Sunset Blvd, Cannon, 4th Sunset,7th, 6th, Inland Empire, Coeur D Alene: Inland Empire: 7th to 9th east sidewalk Chestnut & Inland Empire Bridge: Both sides, w sid Sunset Hwy: both side of sidewalk to Lindeke Government Way. Milton: Sunset to 190 both sides Government Way: 190 bridge to 13th w side Rosamond Bridge: e sidewalk Government: Hartson to Sunset, w sidewalk Government: Hartson to Sth w sidewalk	As Needed	Street	ROW ROW ROW ROW ROW ROW ROW row/privat sno	weed control, clean-up as necessary weed control, clean-up as necessary weed control, clean-up as necessary weed control, clean-up as necessary sno removal and weed control as necessary sno removal and seed control as necessary sno removal snow snow snow snow snow snow snow snow
29555 248993 3647 6307 55217 64504 7720 1473 16062 4501 9592 21642 58075 56736 13655 14722 1707 12666 1541	Weed Eat Weed Eat Weed Eat Weed Eat Snow Snow Snow Snow Snow Snow Snow Sno	SouthWest Quadrant SouthWest Qua	PARKS PARKS PARKS PARKS PARKS WATER	Btwn Sunset & Rosamond W of Fst N side Government Way & 3rd W side 9th & Garrett Usland Ben Garnett Wy: Island between Cliff & Sumner Sunset Blvd W of Fst S side 1st & Bernard Train Station Grand Blvd, Sumner: Cliff to 12th w side Maple St Foot Bridge: entire walkway 1st St & Riverside Bridges: side on 1st Ben Garnett Way,9th Bridge, Cliff Bridge: eside Rosamond - 10th to D st Inland Empire, 11th St Bridge: e sidewalk 9th to 3rd, Sunsent, Oak: Sidewalk areas Sunset Blvd, Cannon, 4th Sunset,7th, 6th, Inland Empire, Coeur D Alene: Inland Empire: 7th to 9th east sidewalk Chestnut & Inland Empire Bridge: Both sides, w sid Sunset Hwy: both side of sidewalk to Indeke Government Way, Milton: Sunset to 190 both sides Government Way, 190 bridge to 13th w side Rosamond Bridge: e sidewalk Government: Hartson to Sunset, w sidewalk Government: Hartson to Stunset, w sidewalk Government: Hartson to Stunset, w sidewalk	As Needed	Street	ROW ROW ROW ROW ROW ROW row/privat sno	weed control, clean-up as necessary weed control, clean-up as necessary weed control, clean-up as necessary weed control, clean-up as necessary sno removal and weed control as necessary sno
29555 248993 3647 6307 55217 64504 7720 1473 4243 16062 4501 9592 21642 58075 56736 13655 14722 45871 57007 12666 1541 19089 23542	Weed Eat Weed Eat Weed Eat Weed Eat Snow Snow Snow Snow Snow Snow Snow Sno	SouthWest Quadrant SouthWest Qua	PARKS PARKS PARKS PARKS PARKS WATER	Btwn Sunset & Rosamond W of Fst N side Government Way & 3rd W side 9th & Garrett Island Ben Garnett Wy: Island between Cliff & Sumner Sunset Blvd W of Fst S side 1st & Bernard Train Station Grand Blvd, Sumner: Cliff to 12th w side Maple St Foot Bridge: entire walkinway 1st St & Riverside Bridges: s side on 1st Ben Garnett Way,9th Bridge, Cliff Bridge: eside Rosamond - 10th to D st Inland Empire, 11th St Bridge: e sidewalk 9th to 3rd, Sunsent, Oak: Sidewalk areas Sunset Blvd, Cannon, 4th Sunset,7th, 6th, Inland Empire, Coeur D Alene: Inland Empire: 7th to 9th east sidewalk Chestnut & Inland Empire Bridge: Both sides, w sid Sunset Hwy; both side of sidewalk to Lindeke Government Way; 190 bridge to 13th w side Rosamond Bridge: e sidewalk Government: Hartson to Sunset, w sidewalk Government: Hartson to Sunset, w sidewalk Government: Hartson to Sth w sidewalk Government: Hartson to Sth w sidewalk Riverside - NW corner of Riverside to SW corner of Maple Bridge - 40 steps	As Needed	Street	ROW ROW ROW ROW ROW ROW row/privat sno	weed control, clean-up as necessary weed control, clean-up as necessary weed control, clean-up as necessary weed control, clean-up as necessary sno removal and weed control as necessary sno
29555 248993 3647 6307 55217 64504 7720 64504 7720 21642 316062 21642 245871 57007 12666 1541 19089 23542 336	Weed Eat Weed Eat Weed Eat Weed Eat Snow Snow Snow Snow Snow Snow Snow Sno	SouthWest Quadrant SouthWest Qua	PARKS PARKS PARKS PARKS PARKS WATER	Btwn Sunset & Rosamond W of Fst N side Government Way & 3rd W side 9th & Garrett Island Ben Garnett Wy: Island between Cliff & Sumner Sunset Blvd W of Fst S side 1st & Bernard Train Station Grand Blvd, Sumner: Cliff to 12th w side Maple St Foot Bridge: entire walkway 1st St & Riverside Bridges: side on 1st Ben Garnett Way, 9th Bridge, Cliff Bridge: eside Rosamond - 10th to D st Inland Empire, 11th St Bridge: e sidewalk 9th to 3rd, Sunsent, Oak: Sidewalk areas Sunset Blvd, Cannon, 4th Sunset, 7th, 6th, Inland Empire, Coeur D Alene: Inland Empire: 7th to 9th east sidewalk Chestnut & Inland Empire Bridge: Both sides, w sid Sunset Hwy: both side of sidewalk to Lindeke Government Way; 190 bridge to 13th w side Rosamond Bridge: e sidewalk Government: Hartson to Sunset, w sidewalk Government: Hartson to Sunset, w sidewalk Riverside - NW corner of Riverside to SW corner of Maple Bridge - 40 steps West Plains Chlorine Stat Geiger&ThomasMallen	As Needed	Street	ROW ROW ROW ROW ROW ROW row/privat sno	weed control, clean-up as necessary weed control, clean-up as necessary weed control, clean-up as necessary weed control, clean-up as necessary sno removal and weed control as necessary sno
29555 248993 3647 6307 55217 64504 7720 1473 4243 16062 21642 58075 56736 13655 14722 45871 57007 12666 1541 19089 23542 336 5194 21667	Weed Eat Weed Eat Weed Eat Weed Eat Snow Snow Snow Snow Snow Snow Snow Sno	SouthWest Quadrant SouthWest Qua	PARKS PARKS PARKS PARKS PARKS WATER	Btwn Sunset & Rosamond W of Fst N side Government Way & 3rd W side 9th & Garrett Usland Ben Garnett Wy: Island between Cliff & Sumner Sunset Bivd W of Fst S side 1st & Bernard Train Station Grand Bivd, Sumner: Cliff to 12th w side Maple St Foot Bridge: entire walkway 1st St & Riverside Bridges: side on 1st Ben Garnett Way,9th Bridge, Cliff Bridge: eside Rosamond - 10th to D st Inland Empire, 11th St Bridge: e sidewalk 9th to 3rd, Sunsent, Oak: Sidewalk areas Sunset Bivd, Cannon, 4th Sunset,7th, 6th, Inland Empire, Coeur D Alene: Inland Empire: 7th to 9th east sidewalk Chestnut & Inland Empire Bridge: Both sides, w sid Sunset Hwy: both side of sidewalk to Lindeke Government Way, 19th bridge to 13th w side Rosamond Bridge: e sidewalk Government: Hartson to Sunset, w sidewalk Government: Hartson to Sunset, w sidewalk Riverside - NW corner of Riverside to SW corner of Maple Bridge - 40 steps West Plains Chlorine Stat Geiger&ThomasMallen Spotted Rd: 7512 W Westbow	As Needed	Street	ROW ROW ROW ROW ROW ROW ROW row/privat sno	weed control, clean-up as necessary weed control, clean-up as necessary weed control, clean-up weed control, clean-up weed control, clean-up as necessary weed control, clean-up as necessary weed control, clean-up as necessary sno removal and weed control as necessary irrigation, weed control, clean-up as necessary irrigation, mow, weed control control clean-up as necessary irrigation, mow, weed control clean-up as necessary irrigation, mow, weed control clean-up as necessary irrigation, mow, weed control clean-up as necessary irrigation.
29555 248993 3647 6307 55217 64504 7720 1473 4243 16062 4501 4501 3567 13655 14722 45871 57007 12664 1594 23542 336	Weed Eat Weed Eat Weed Eat Weed Eat Weed Eat Snow Snow Snow Snow Snow Snow Snow Sno	SouthWest Quadrant SouthWest Qua	PARKS PARKS PARKS PARKS PARKS WATER	Btwn Sunset & Rosamond W of Fst N side Government Way & 3rd W side 9th & Garrett Island Ben Garnett Wy: Island between Cliff & Sumner Sunset Blvd W of Fst S side 1st & Bernard Train Station Grand Blvd, Sumner: Cliff to 12th w side Maple St Foot Bridge: entire walkinway 1st St & Riverside Bridges: s side on 1st Ben Garnett Way,9th Bridge, Cliff Bridge: eside Rosamond - 10th to D st Inland Empire, 11th St Bridge: e sidewalk 9th to 3rd, Sunsent, Oak: Sidewalk areas Sunset Blvd, Cannon, 4th Sunset,7th, 6th, Inland Empire, Coeur D Alene: Inland Empire: 7th to 9th east sidewalk Chestnut & Inland Empire Bridge: Both sides, w sid Sunset Hvy; both side of sidewalk to Lindeke Government Way; 190 bridge to 13th w side Rosamond Bridge: e sidewalk Government: Hartson to Sunset, w sidewalk Government: Hartson to Sunset, w sidewalk Government: Hartson to Sunset, w sidewalk Government: Hartson to Sth w sidewalk Government: Hartson to Sth w sidewalk Government: Hartson to Sunset, w sidewalk Government: Hartson to Sth w sidewalk Government: Hartson to Sunset, w sidewalk Government: Hartson to Sunset, w sidewalk Government: Hartson to Sth th w sidewalk Government: Hartson to Sth sidewalk Government: Hart	As Needed	Street	ROW ROW ROW ROW ROW row/privat sno	weed control, clean-up as necessary weed control, clean-up as necessary weed control, clean-up as necessary weed control, clean-up as necessary sno removal and weed control as necessary irrigation, weed control, clean-up as necessary irrigation, mow, weed control clean-up as necessary irrigation, mow, weed control, clean-up as necessary irrigation, mow, weed control, clean-up as n
29555 248993 3647 6307 55217 64504 7720 64504 7720 21642 316062 21642 248871 57007 12666 1541 19089 23542 336 5194 21667 27330 11106	Weed Eat Weed Eat Weed Eat Weed Eat Weed Eat Snow Snow Snow Snow Snow Snow Snow Snow	SouthWest Quadrant SouthWest Qua	PARKS PARKS PARKS PARKS PARKS PARKS WATER	Btwn Sunset & Rosamond W of Fst N side Government Way & 3rd W side 9th & Garrett Island Ben Garnett Wy: Island between Cliff & Sumner Sunset Blvd W of Fst S side 1st & Bernard Train Station Grand Blvd, Sumner: Cliff to 12th w side Maple St Foot Bridge: entire walkway 1st St & Riverside Bridges: side on 1st Ben Garnett Way,9th Bridge, Cliff Bridge: eside Rosamond - 10th to D st Inland Empire, 11th St Bridge: e sidewalk 9th to 3rd, Sunsent, Oak: Sidewalk areas Sunset Blvd, Cannon, 4th Sunset,7th, 6th, Inland Empire, Coeur D Alene: Inland Empire: 7th to 9th east sidewalk Chestnut & Inland Empire Bridge: Both sides, w sid Sunset Hwy: both side of sidewalk to Lindeke Government Way; 190 bridge to 13th w side Rosamond Bridge: e sidewalk Government: Hartson to Sunset, w sidewalk Government: Hartson to Sunset, w sidewalk Riverside - NW corner of Riverside to SW corner of Maple Bridge - 40 steps West Plains Chiorine Stat Geiger&ThomasMallen Spotted Rd: 7512 W Westbow Abbott: 4821 W Garden Springs Rd Highland Tank: 3103 W 21st	As Needed Monthly Weekly Weekly	Street	ROW ROW ROW ROW ROW ROW row/privat sno	weed control, clean-up as necessary weed control, clean-up as necessary weed control, clean-up as necessary weed control, clean-up as necessary sno removal and weed control as necessary irrigation, weed control, clean-up as necessary irrigation, mow, weed control as necessary irrigation, mow, weed control, clean-up as necessary
29555 248993 3647 6307 55217 64504 7720 1473 4243 16062 21642 58075 56736 13655 14722 45871 57007 12666 1541 19089 23542 336 5194 21667 27330 11106 6901	Weed Eat Weed Eat Weed Eat Weed Eat Weed Eat Snow Snow Snow Snow Snow Snow Snow Sno	SouthWest Quadrant SouthWest Qua	PARKS PARKS PARKS PARKS PARKS PARKS WATER	Btwn Sunset & Rosamond W of Fst N side Government Way & 3rd W side 9th & Garrett Usland Ben Garnett Wy: Island between Cliff & Sumner Sunset Bivd W of Fst S side 1st & Bernard Train Station Grand Bivd, Sumner: Cliff to 12th w side Maple St Foot Bridge: entire walkway 1st St & Riverside Bridges: side on 1st Ben Garnett Way,9th Bridge, Cliff Bridge: eside Rosamond - 10th to D st Inland Empire, 11th St Bridge: e sidewalk 9th to 3rd, Sunsent, Oak: Sidewalk areas Sunset Bivd, Cannon, 4th Sunset,7th, 6th, Inland Empire, Coeur D Alene: Inland Empire: 7th to 9th east sidewalk Chestnut & Inland Empire Bridge: Both sides, w sid Sunset Hwy: both side of sidewalk to Lindeke Government Way, Milton: Sunset to 190 both sides Government Way, 190 bridge to 13th w side Rosamond Bridge: e sidewalk Government: Hartson to Sunset, w sidewalk Government: Hartson to Stunset, w sidewalk Riverside - NW corner of Riverside to SW corner of Maple Bridge - 40 steps West Plains Chlorine Stat Geiger&ThomasMallen Spotted Rd: 7512 W Westbow Abbott: 4821 W Garden Springs Rd Highland Tank: 3103 W 21st	As Needed Worekly Weekly Weekly Weekly	Street	ROW ROW ROW ROW ROW ROW row/privat sno	weed control, clean-up as necessary weed control, clean-up as necessary weed control, clean-up weed control, clean-up weed control, clean-up as necessary weed control, clean-up as necessary weed control, clean-up as necessary sno removal and weed control as necessary irrigation, weed control, clean-up as necessary irrigation, mow, weed control, clean-up as necessary
29555 248993 3647 6307 55217 64504 7720 1473 4243 16062 4501 4501 4501 4501 4501 4501 4501 4501	Weed Eat Weed Eat Weed Eat Weed Eat Weed Eat Snow Snow Snow Snow Snow Snow Snow Sno	SouthWest Quadrant SouthWest Qua	PARKS PARKS PARKS PARKS PARKS PARKS WATER	Btwn Sunset & Rosamond W of Fst N side Government Way & 3rd W side 9th & Garrett Island Ben Garnett Wy: Island between Cliff & Sumner Sunset Blvd W of Fst S side 1st & Bernard Train Station Grand Blvd, Sumner: Cliff to 12th w side Maple St Foot Bridge: entire walkway 1st St & Riverside Bridges: side on 1st Ben Garnett Way,9th Bridge, Cliff Bridge: eside Rosamond - 10th to D st Inland Empire, 11th St Bridge: e sidewalk 9th to 3rd, Sunsent, Oak: Sidewalk areas Sunset Blvd, Cannon, 4th Sunset,7th, 6th, Inland Empire, Coeur D Alene: Inland Empire: 7th to 9th east sidewalk Chestnut & Inland Empire Bridge: Both sides, w sid Sunset Hay; both side of sidewalk to Lindeke Government Way; 190 bridge to 13th w side Rosamond Bridge: e sidewalk Government: Hartson to Sunset, w sidewalk Government: Hartson to Sth w sidewalk Government: Hartson to Sunset, w sidewalk Government: Hartson to Sth w sidewalk Government: Harts	As Needed	Street	ROW ROW ROW ROW ROW ROW row/privat sno	weed control, clean-up as necessary weed control, clean-up as necessary weed control, clean-up as necessary weed control, clean-up as necessary sno removal and weed control as necessary irrigation, weed control, clean-up as necessary irrigation, mow, weed control, clean-up as necessary weed control, clean-up as necessary irrigation, mow, weed control, clean-u
29555 248993 3647 6307 55217 64504 7720 1473 4243 16062 21642 21642 24501 7507 1666 1541 19089 23542 336 5194 21667 27330 11106 6901 83198	Weed Eat Weed Eat Weed Eat Weed Eat Weed Eat Snow Snow Snow Snow Snow Snow Snow Sno	SouthWest Quadrant	PARKS PARKS PARKS PARKS PARKS PARKS WATER	Btwn Sunset & Rosamond W of Fst N side Government Way & 3rd W side 9th & Garrett Usland Ben Garnett Wy: Island between Cliff & Sumner Sunset Blvd W of Fst S side 1st & Bernard Train Station Grand Blvd, Sumner: Cliff to 12th w side Maple St Foot Bridge: entire walkway 1st St & Riverside Bridges: side on 1st Ben Garnett Way,9th Bridge, Cliff Bridge: eside Rosamond - 10th to D st Inland Empire, 11th St Bridge: e sidewalk 9th to 3rd, Sunsent, Oak: Sidewalk areas Sunset Blvd, Cannon, 4th Sunset,7th, 6th, Inland Empire, Coeur D Alene: Inland Empire: 7th to 9th east sidewalk Chestnut & Inland Empire Bridge: Both sides, w sid Sunset Hwy: both side of sidewalk to Lindeke Government Way; 190 bridge to 13th w side Rosamond Bridge: e sidewalk Government: Hartson to Sunset, w sidewalk Government: Hartson to Sunset, w sidewalk Riverside - NW corner of Riverside to SW corner of Maple Bridge - 40 steps West Plains Chlorine Stat Geiger&ThomasMallen Spotted Rd: 7512 W Westbow AbbOtt: 4821 W Garden Springs Rd Highland Tank: 3103 W 21st Latah: 1229 S Chestnut West Dr: 812 S West Dr Sunset Tank 4105 W Canyon Dr	As Needed	Street	ROW ROW ROW ROW ROW ROW row/privat sno	weed control, clean-up as necessary sno removal and weed control as necessary irrigation, weed control, clean-up as necessary irrigation, mow, weed control, clean-up as necessary irrigation, mow, weed control, clean-up as necessary irrigation, mow, weed control, clean-up as necessary
29555 248993 3647 6307 55217 64504 7720 1473 4243 16062 9592 21642 58075 56736 13655 14722 45871 57007 12666 1541 19089 23542 336 5194 21667 27330 11106 6901 83198 38485 11958	Weed Eat Weed Eat Weed Eat Weed Eat Weed Eat Snow Snow Snow Snow Snow Snow Snow Sno	SouthWest Quadrant SouthWest Qua	PARKS PARKS PARKS PARKS PARKS PARKS WATER	Btwn Sunset & Rosamond W of Fst N side Government Way & 3rd W side 9th & Garrett Usland Ben Garnett Wy: Island between Cliff & Sumner Sunset Bivd W of Fst S side 1st & Bernard Train Station Grand Bivd, Sumner: Cliff to 12th w side Maple St Foot Bridge: entire walkway 1st St & Riverside Bridges: side on 1st Ben Garnett Way,9th Bridge, Cliff Bridge: eside Rosamond - 10th to D st Inland Empire, 11th St Bridge: e sidewalk 9th to 3rd, Sunsent, Oak: Sidewalk areas Sunset Bivd, Cannon, 4th Sunset,7th, 6th, Inland Empire, Coeur D Alene: Inland Empire: 7th to 9th east sidewalk Chestnut & Inland Empire Bridge: Both sides, w sid Sunset Hwy: both side of sidewalk to Indeke Government Way, 190 bridge to 13th w side Rosamond Bridge: e sidewalk Government: Hartson to Sunset, w sidewalk Government: Hartson to Sunset, w sidewalk Riverside - NW corner of Riverside to SW corner of Maple Bridge - 40 steps West Plains Chlorine Stat Geiger&ThomasMallen Spotted Rd: 7512 W Westbow Abbott: 4821 W Garden Springs Rd Highland Tank: 3103 W 21st Latah: 1229 S Chestnut West Dr: 812 S West Dr Sunset Tank 4105 W Canyon Dr Thorpe Rd: 3302 W Thorpe Rd	As Needed	Street St	ROW	weed control, clean-up as necessary weed control, clean-up as necessary weed control, clean-up weed control, clean-up weed control, clean-up as necessary weed control, clean-up as necessary weed control, clean-up as necessary sno removal and weed control as necessary irrigation, weed control, clean-up as necessary irrigation, mow, weed control, clean-up as necessary wee
29555 248993 3647 6307 55217 64504 7720 1473 4243 16062 4501 4501 13655 14722 45871 57007 12666 1541 19089 23542 336 5194 21667 27330 11106 6901 83198 38485 111958	Weed Eat Weed Eat Weed Eat Weed Eat Weed Eat Snow Snow Snow Snow Snow Snow Snow Sno	SouthWest Quadrant SouthWest Qua	PARKS PARKS PARKS PARKS PARKS PARKS PARKS WATER	Btwn Sunset & Rosamond W of Fst N side Government Way & 3rd W side 9th & Garrett Island Ben Garnett Wy: Island between Cliff & Sumner Sunset Blvd W of Fst S side 1st & Bernard Train Station Grand Blvd, Sumner: Cliff to 12th w side Maple St Foot Bridge: entire walkway 1st St & Riverside Bridges: side on 1st Ben Garnett Way,9th Bridge, Cliff Bridge: eside Rosamond - 10th to D st Inland Empire, 11th St Bridge: e sidewalk 9th to 3rd, Sunsent, Oak: Sidewalk areas Sunset Blvd, Cannon, 4th Sunset,7th, 6th, Inland Empire, Coeur D Alene: Inland Empire: 7th to 9th east sidewalk Chestnut & Inland Empire Bridge: Both sides, w sid Sunset Hvy; both side of sidewalk to Lindeke Government Way; 190 bridge to 13th w side Rosamond Bridge: e sidewalk Government: Hartson to Sunset, w sidewalk Government: Hartson to Sth w sidewalk Government: Hartson to Sunset, w sidewalk Government: Hartson to Sth w sidewalk Government: Hartson to Sth w sidewalk Government: Hartson to Sth w sidewalk Government: Hartson to Sunset, w sidewalk Government Way: 190 bridge to 13th w side Rosaw	As Needed	Street St	ROW ROW ROW ROW ROW ROW row/privat sno	weed control, clean-up as necessary weed control, clean-up as necessary weed control, clean-up as necessary weed control, clean-up weed control, clean-up weed control, clean-up weed control, clean-up as necessary weed control, clean-up as necessary sno removal and weed control as necessary irrigation, weed control, clean-up as necessary irrigation, mow, weed control, clean-up as necessary irrigation, mow, weed control, clean-up as necessary weed control, cle
29555 248993 3647 6307 55217 64504 7720 1473 4243 16062 21642 21642 21642 248871 57007 12666 1541 19089 23542 336 5194 21667 27330 6901 83198 38485 111958 15926	Weed Eat Weed Eat Weed Eat Weed Eat Weed Eat Snow Snow Snow Snow Snow Snow Snow Sno	SouthWest Quadrant	PARKS PARKS PARKS PARKS PARKS PARKS PARKS WATER	Btwn Sunset & Rosamond W of Fst N side Government Way & 3rd W side 9th & Garrett Usland Ben Garnett Wy: Island between Cliff & Sumner Sunset Blvd W of Fst S side 1st & Bernard Train Station Grand Blvd, Sumner: Cliff to 12th w side Maple St Foot Bridge: entire walkway 1st St & Riverside Bridges: side on 1st Ben Garnett Way,9th Bridge, Cliff Bridge: eside Rosamond - 10th to D st Inland Empire, 11th St Bridge: e sidewalk 9th to 3rd, Sunsent, Oak: Sidewalk areas Sunset Blvd, Cannon, 4th Sunset,7th, 6th, Inland Empire, Coeur D Alene: Inland Empire: 7th to 9th east sidewalk Chestnut & Inland Empire Bridge: Both sides, w sid Sunset Hwy: both side of sidewalk to Lindeke Government Way; 190 bridge to 13th w side Rosamond Bridge: e sidewalk Government: Hartson to Sunset, w sidewalk Government: Hartson to Sunset, w sidewalk Riverside - NW corner of Riverside to SW corner of Maple Bridge - 40 steps West Plains Chlorine Stat Geiger&ThomasMallen Spotted Rd: 7512 W Westbow AbbOtt: 4821 W Garden Springs Rd Highland Tank: 3103 W 21st Latah: 1229 S Chestnut West Dr: 812 S West Dr Sunset Tank 4105 W Canyon Dr Thorpe Rd: 3302 W Thorpe Rd Eagle Booster Station: 202 W Eagle Ridge Wy Eagle Ridge 1: 1202 E Eagle Ridge Rd	As Needed	Street St	ROW ROW ROW ROW ROW ROW row/privat sno	weed control, clean-up as necessary sno removal and weed control as necessary irrigation, weed control, clean-up as necessary irrigation, weed control, clean-up as necessary irrigation, mow, weed control, clean-up as necessary
29555 248993 3647 6307 55217 64504 7720 1473 4243 16062 9592 21642 58075 56736 13655 14722 45871 57007 12666 1541 19089 23542 336 5194 21667 27330 11106 6901 83198 38485 11926 74454 447996	Weed Eat Weed Eat Weed Eat Weed Eat Weed Eat Snow Snow Snow Snow Snow Snow Snow Sno	SouthWest Quadrant SouthWest Qua	PARKS PARKS PARKS PARKS PARKS PARKS PARKS WATER	Btwn Sunset & Rosamond W of Fst N side Government Way & 3rd W side 9th & Garrett Usland Ben Garnett Wy: Island between Cliff & Sumner Sunset Bivd W of Fst S side 1st & Bernard Train Station Grand Bivd, Sumner: Cliff to 12th w side Maple St Foot Bridge: entire walkway 1st St & Riverside Bridges: side on 1st Ben Garnett Way,9th Bridge, Cliff Bridge: eside Rosamond - 10th to D st Inland Empire, 11th St Bridge: e sidewalk 9th to 3rd, Sunsent, Oak: Sidewalk areas Sunset Bivd, Cannon, 4th Sunset,7th, 6th, Inland Empire, Coeur D Alene: Inland Empire: 7th to 9th east sidewalk Chestnut & Inland Empire Bridge: Both sides, w sid Sunset Hwy: both side of sidewalk to Indeke Government Way, 190 bridge to 13th w side Rosamond Bridge: e sidewalk Government: Hartson to Sunset, w sidewalk Government: Hartson to Sunset, w sidewalk Riverside - NW corner of Riverside to SW corner of Maple Bridge - 40 steps West Plains Chlorine Stat Geiger&ThomasMallen Spotted Rd: 7512 W Westbow Abbott: 4821 W Garden Springs Rd Highland Tank: 3103 W 21st Latah: 1229 S Chestnut West Dr: 312 S West Dr Sunset Tank 4105 W Canyon Dr Thorpe Rd: 3302 W Thorpe Rd Eagle Ridge & 2: Raven Crest & Copper Ridge Blvd.	As Needed	Street St	ROW	weed control, clean-up as necessary weed control, clean-up as necessary weed control, clean-up weed control, clean-up weed control, clean-up as necessary weed control, clean-up as necessary weed control, clean-up as necessary sno removal and weed control as necessary irrigation, weed control, clean-up as necessary irrigation, mow, weed control, clean-up as necessary weed cont
29555 248993 3647 6307 55217 64504 7720 1473 4243 16062 4501 4501 4501 13655 14722 45871 57007 12666 1541 19089 23542 336 5194 21667 27330 11106 6901 83198 38485 111986 74454 47996	Weed Eat Weed Eat Weed Eat Weed Eat Weed Eat Snow Snow Snow Snow Snow Snow Snow Sno	SouthWest Quadrant SouthWest Qua	PARKS PARKS PARKS PARKS PARKS PARKS PARKS WATER	Btwn Sunset & Rosamond W of Fst N side Government Way & 3rd W side 9th & Garrett Island Ben Garnett Wy: Island between Cliff & Sumner Sunset Blvd W of Fst S side 1st & Bernard Train Station Grand Blvd, Sumner: Cliff to 12th w side Maple St Foot Bridge: entire walkway 1st St & Riverside Bridges: side on 1st Ben Garnett Way,9th Bridge, Cliff Bridge: eside Rosamond - 10th to D st Inland Empire, 11th St Bridge: e sidewalk 9th to 3rd, Sunsent, Oak: Sidewalk areas Sunset Blvd, Cannon, 4th Sunset,7th, 6th, Inland Empire, Coeur D Alene: Inland Empire: 7th to 9th east sidewalk Chestnut & Inland Empire Bridge: Both sides, w sid Sunset Hvy; both side of sidewalk to Lindeke Government Way; 190 bridge to 13th w side Rosamond Bridge: e sidewalk Government: Hartson to Sunset, w sidewalk Government: Hartson to Sunset, w sidewalk Government: Hartson to Sunset, w sidewalk Government: Hartson to Sth w sidewalk Government: Hartson to Sunset, w sidewalk Government: Hartson to Sunset, w sidewalk Government: Hartson to Sth w sidewalk Government: Hartson to Sth w sidewalk Government: Hartson to Sunset, w sidewalk Government Hartson to Sunset, w sidewalk Government Hartson to Sunset, w sidewalk Government Hartson	As Needed	Street St	ROW ROW ROW ROW ROW ROW ROW row/privat sno	weed control, clean-up as necessary weed control, clean-up as necessary weed control, clean-up as necessary weed control, clean-up weed control, clean-up weed control, clean-up as necessary weed control, clean-up as necessary sno removal and weed control as necessary irrigation, weed control, clean-up as necessary irrigation, mow, weed control, clean-up as necessary irrigation, mow, weed control, clean-up as necessary weed control, clean-up as necessar
29555 248993 3647 6307 55217 64504 7720 64504 7721 4243 16062 21642 58075 56736 13655 14722 45871 57007 12666 1541 19089 23542 336 5194 21667 27330 6901 83198 38485 111958 15926 1594 47996 14771 13854	Weed Eat Weed Eat Weed Eat Weed Eat Weed Eat Weed Eat Snow Snow Snow Snow Snow Snow Snow Snow	SouthWest Quadrant	PARKS WATER	Btwn Sunset & Rosamond W of Fst N side Government Way & 3rd W side 9th & Garrett Usland Ben Garnett Wy: Island between Cliff & Sumner Sunset Blvd W of Fst S side 1st & Bernard Train Station Grand Blvd, Sumner: Cliff to 12th w side Maple St Foot Bridge: entire walkway 1st St & Riverside Bridges: side on 1st Ben Garnett Way,9th Bridge, Cliff Bridge: eside Rosamond - 10th to D st Inland Empire, 11th St Bridge: e sidewalk 9th to 3rd, Sunsent, Oak: Sidewalk areas Sunset Blvd, Cannon, 4th Sunset,7th, 6th, Inland Empire, Coeur D Alene: Inland Empire: 7th to 9th east sidewalk Chestnut & Inland Empire Bridge: 8oth sides, w sid Sunset Hwy: both side of sidewalk to Lindeke Government Way; 190 bridge to 13th w side Rosamond Bridge: e sidewalk Government: Hartson to Sunset, w sidewalk Government: Hartson to Sunset, w sidewalk Riverside - NW corner of Riverside to SW corner of Maple Bridge - 40 steps West Plains Chlorine Stat Geiger&ThomasMallen Spotted Rd: 7512 W Westbow Abbott: 4821 W Garden Springs Rd Highland Tank: 3103 W 21st Latah: 1229 S Chestnut West Dr: 812 S West Dr Sunset Tank 4105 W Canyon Dr Thorpe Rd: 3302 W Thorpe Rd Eagle Rootset Station: 202 U Eagle Ridge Wy Eagle Ridge 1: 1202 E Eagle Ridge Rd Eagle Ridge 2: Raven Crest & Copper Ridge Blvd. Millton: 2722 W 15th SIA: 3726 S Little	As Needed	Street St	ROW ROW ROW ROW ROW ROW ROW row/privat sno	weed control, clean-up as necessary weed control, clean-up as necessary weed control, clean-up weed control, clean-up weed control, clean-up weed control, clean-up as necessary weed control, clean-up as necessary sno removal and weed control as necessary irrigation, weed control, clean-up as necessary irrigation, mow, weed control, clean-up as necessary irrigation, mow, weed control, clean-up as necessary
29555 248993 3647 6307 55217 64504 7720 1473 4243 16062 4501 4501 4501 13655 14722 45871 57007 12666 1541 19089 23542 336 5194 21667 27330 11106 6901 83198 38485 111986 74454 47996	Weed Eat Weed Eat Weed Eat Weed Eat Weed Eat Snow Snow Snow Snow Snow Snow Snow Sno	SouthWest Quadrant SouthWest Qua	PARKS PARKS PARKS PARKS PARKS PARKS PARKS WATER	Btwn Sunset & Rosamond W of Fst N side Government Way & 3rd W side 9th & Garrett Island Ben Garnett Wy: Island between Cliff & Sumner Sunset Blvd W of Fst S side 1st & Bernard Train Station Grand Blvd, Sumner: Cliff to 12th w side Maple St Foot Bridge: entire walkway 1st St & Riverside Bridges: side on 1st Ben Garnett Way,9th Bridge, Cliff Bridge: eside Rosamond - 10th to D st Inland Empire, 11th St Bridge: e sidewalk 9th to 3rd, Sunsent, Oak: Sidewalk areas Sunset Blvd, Cannon, 4th Sunset,7th, 6th, Inland Empire, Coeur D Alene: Inland Empire: 7th to 9th east sidewalk Chestnut & Inland Empire Bridge: Both sides, w sid Sunset Hvy; both side of sidewalk to Lindeke Government Way; 190 bridge to 13th w side Rosamond Bridge: e sidewalk Government: Hartson to Sunset, w sidewalk Government: Hartson to Sunset, w sidewalk Government: Hartson to Sunset, w sidewalk Government: Hartson to Sth w sidewalk Government: Hartson to Sunset, w sidewalk Government: Hartson to Sunset, w sidewalk Government: Hartson to Sth w sidewalk Government: Hartson to Sth w sidewalk Government: Hartson to Sunset, w sidewalk Government Hartson to Sunset, w sidewalk Government Hartson to Sunset, w sidewalk Government Hartson	As Needed	Street St	ROW	weed control, clean-up as necessary weed control, clean-up as necessary weed control, clean-up weed control, clean-up weed control, clean-up as necessary weed control, clean-up as necessary weed control, clean-up as necessary sno removal and weed control as necessary irrigation, weed control, clean-up as necessary irrigation, mow, weed control, clean-up as necessary weed cont
29555 248993 3647 6307 52217 64504 7720 1473 4243 16062 4501 9592 21642 58075 56736 13655 14722 45871 57007 12666 1541 19089 23542 336 5194 21667 27330 11106 6901 83198 38485 1926 74454 47996 14771 53854	Weed Eat Weed Eat Weed Eat Weed Eat Weed Eat Weed Eat Snow Snow Snow Snow Snow Snow Snow Snow	SouthWest Quadrant SouthWest Qua	PARKS PARKS PARKS PARKS PARKS PARKS PARKS PARKS WATER	Btwn Sunset & Rosamond W of Fst N side Government Way & 3rd W side 9th & Garrett Usland Ben Garnett Wy: Island between Cliff & Sumner Sunset Blvd W of Fst S side 1st & Bernard Train Station Grand Blvd, Sumner: Cliff to 12th w side Maple St Foot Bridge: entire walkway 1st St & Riverside Bridges: s side on 1st Ben Garnett Way,9th Bridge, Cliff Bridge: eside Rosamond - 10th to D st Inland Empire, 11th St Bridge: e sidewalk 9th to 3rd, Sunsent, Oak: Sidewalk areas Sunset Blvd, Cannon, 4th Sunset,7th, 6th, Inland Empire, Coeur D Alene: Inland Empire: 7th to 9th east sidewalk Chestnut & Inland Empire Bridge: Both sides, w sid Sunset Hwy: both side of sidewalk to Indeke Government Way, Milton: Sunset to 190 both sides Government Way, Milton: Sunset to 190 both sides Government: Hartson to Sunset, w sidewalk Government: Hartson to Sunset, w sidewalk Riverside - NW corner of Riverside to SW corner of Maple Bridge - 40 steps West Plains Chlorine Stat Geiger&ThomasMallen Spotted Rd: 7512 W Westbow Abbott: 4821 W Garden Springs Rd Highland Tank: 3103 W 21st Latah: 1229 S Chestnut West Dr: 812 S West Dr Sunset Tank 4105 W Canyon Dr Thorpe Rd: 3302 W Thorpe Rd Eagle Ridge & 2: Raven Crest & Copper Ridge Blvd. Milton: 2722 W 15th SIA: 3726 S Little Mallen Hillis: 7922 S Thomas Mallen Rd	As Needed	Street St	ROW ROW ROW ROW ROW ROW ROW row/privat sno	weed control, clean-up as necessary weed control, clean-up as necessary weed control, clean-up weed control, clean-up weed control, clean-up weed control, clean-up as necessary weed control, clean-up as necessary sno removal and weed control as necessary irrigation, weed control, clean-up as necessary irrigation, mow, weed control, clean-up as necessary irrigation, mow, weed control, clean-up as necessary

6598	Weed Eat	SouthWest Quadrant	WATER	Bishop Court Booster: 1011 W Bishop Ct	As Needed	Water	water	weed control, clean-up as necessary
				603 E Sharp			4310	
				303 E Sharp			4310	
				2198 E 49th			4310	
				8060 N Five Mile rd			4310	
				8061 N Five Mile rd			4310	
				8501 N Five Mile rd			4310	
	Weed Eat		PARKS	Government Way & 5th SEC	As Needed		ROW	weed control, clean-up as necessary
	Weed Eat		PARKS	Government Way & 5th 2nd parcel S	As Needed		ROW	weed control, clean-up as necessary
				3601 N Monroe			ROW	
				447 E Riverside			ROW	
	NorthEast		PARKS	Centennial Trl/Thierman to Mission	Monthly		row/parks	weed control, clean-up as necessary
				Park Blvd-Euclid to Columbia			row/parks	weed control, clean-up as necessary
				Sprague & Riverside Island			row/parks	weed control, clean-up as necessary
				Garfield & 28th Island			row/parks	weed control, clean-up as necessary
				Garfield & 25th island			row/parks	weed control, clean-up as necessary
				Garfield & 24th Island			row/parks	weed control, clean-up as necessary
				Government Way & 6th E side			row/parks	weed control, clean-up as necessary
				5th & Government Way 2nd parcel to E			row/parks	weed control, clean-up as necessary
				5th & Government Way 3rd parcel to E			row/parks	weed control, clean-up as necessary
				Fish Lake Tr.Marshall-29th to 58th			row/parks	weed control, clean-up as necessary
				High Dr 28th to Manito Blvd			row/parks	mow, weed control, clean-up as necessary
				Howard & 33rd Ave Islands			row/parks	mow, weed control, clean-up as necessary
				Manito- Division to Manito pl			row/parks	mow, weed control, clean-up as necessary
				Rockwood- Arthur to N of 20th			row/parks	mow, weed control, clean-up as necessary
				Riverside- Monroe to Cedar Islands			row/parks	mow, weed control, clean-up as necessary



RECREATION 2024 Q1 REPORT (JAN. - MARCH)



Volleyball – 11 Winter Leagues

- **152 teams** (11 more than 2023)
- **912 participants** (103 more players than 2023)



Adult Flag Football – 5 Winter Leagues

- **19 teams** (6 less teams than 2023)
- **237 participants** (179 less players than 2023)



Outdoor Recreation - 28 Sessions (15 less than 2023)

- **237 participants** (115 less than 2023)
 - Got many people out on snowshoes and did better than expected.
 - The low snow did impact cross-country ski lesson registration.



Corbin Art Center- 71 Sessions

- **751 participants** (122 more than 2023)
- *\$10,000 more in revenue than Q1 2023

RECREATION 2024 Q1 REPORT (JAN. - MARCH)



Wellness & Enrichment– 58 Sessions (27 less than 2023)

- **609** participants (266 less than 2023)
 - Podium programs: 2 Run, Jump, Throw events & Tiny Tots Soccer Skills program



Therapeutic Recreation – 57 Sessions (8 less than 2023)

- **872 participants** (258 more than 2023)
 - More volunteers and Powderhounds program restructuring allowed for increased participation!



Field Allocations

- **223 Bookings** (14 less than 2023)
- **766 Hours** (*51 less hours than 2023*)
- **\$5,986 SPFIF** (\$3,331 less than 2023)

SPRING/SUMMER RECREATION HIGHLIGHTS

SPRING VOLLEYBALL:

- **142** teams registered this spring season
 - - **16** more than last Spring!

OUTDOOR SPRING HIGHLIGHTS:

- Wildflower Walks began last Spring to encourage people to join guided hikes, and it has been successful. Spring classes are all experiencing strong registration!
- Outdoor activity descriptions have been revamped to emphasize visiting places and experiencing their unique qualities, making them more compelling.

ARTSCI SUMMER CAMP @ FINCH

Corbin Art Center & Wellness & Enrichment collaborated to create a New camp program at Finch Arboretum to address the summer camp waitlist demands.
 All 7 new camps are already at full capacity or nearly full!



Spring/Summer Recreation Highlights

AQUATICS HIGHLIGHTS:

- 100 people have already accepted job offers for this coming summer season.
- Seasonal Aquatics Supervisor, Zach Carman, will obtain his American Red Cross Lifeguard Instructor Trainer Certificate to enhance staff knowledge and preparedness and develop more comprehensive in-service training for the staff.
- Working with Therapeutic Recreation, Aquatics incorporated a New Sensory Sensitivity
 Swim Program at Cannon Aquatic Center where the pool will be less crowded, and whistle noise will be kept to a minimum. Fridays 7/12-8/2 from Noon 12:45pm.
- **360** new Swim Lesson Sessions added at Witter Aquatic Center to address the demand for more lessons.
 - New Pre-Season & Post-Season Lesson offerings in addition to Regular Season Lessons. There have already been 76 registrations to date!

From: Carol Landa-McVicker

To: Spokane Parks and Recreation

Subject: Transfer of Thorpe Road property

Date: Tuesday, April 2, 2024 7:25:16 PM

[CAUTION - EXTERNAL EMAIL - Verify Sender]

I support the resolution that provides:

A RESOLUTION supporting the Thorpe Road Property Application to the Washington State Trust Land Transfer Program

As our residential neighborhoods expand and the City grows, it is important to keep open spaces for people to recreate and experience natural areas within our city limits. Please support this transfer.

Thank you,

Carol

Carol Landa-McVicker



[&]quot;Our lives begin to end the day we become silent about things that matter." (Martin Luther King, Jr.)

From: <u>Charlene Faoro</u>

To: Spokane Parks and Recreation

Subject: 192 acres for park

Date: Thursday, April 11, 2024 11:32:48 AM

[CAUTION - EXTERNAL EMAIL - Verify Sender]

I am a 24 year resident of Latah Valley. As you are aware I am sure there are continuous plans for more and more housing in an area where the infrastructure is woefully lacking. In addition, there are no parks in the area as well. More development in an area that is already critically lacking in proper road development, fire station, lack of adequate evacuation for quick exits in the event of more fires makes no sense.

I strongly support the 192 acres be allocated for parks and open space in an area where none currently exists.

Thank you for your attention,

Charlene Faoro

From: Heidi Gann

To: Spokane Parks and Recreation

Subject: Land transfer of Thorpe property from Dept. of Natural Resources to the City of Spokane

Date: Monday, April 8, 2024 4:18:56 PM

[CAUTION - EXTERNAL EMAIL - Verify Sender]

Please add my vote for the Thorpe property to be acquired by Spokane City Parks!

One of the things that make Spokane such an attractive place to live and visit is the natural areas within and around the city. There are many available spaces within the city that could be used for more housing, but this land needs to be preserved. It would be a shame to deprive future generations of the pleasure of enjoying this area that a park with trees, trails and wildlife will provide. Please make sure we don't make a mistake that can't be reversed!

Heidi Gann

From: <u>Heidi Gann</u>

To: Spokane Parks and Recreation

Subject: Thorpe land transfer from DNR to Spokane City Parks

Date: Wednesday, April 10, 2024 9:05:37 PM

[CAUTION - EXTERNAL EMAIL - Verify Sender]

Please support the bid to acquire the Thorpe property transfer from the Department of Natural Resources. This land is perfect for use as a natural area within the city. There are a lot of empty spaces in the city that can be used for housing but it would be a terrible mistake to develop this one! We have the opportunity to make this into an urban park with trails that everyone can enjoy now and for future generations. This is what we all love about Spokane, so I urge you to support this acquisition wholeheartedly!

Heidi Gann

From: <u>Joshua Awesome</u>

To: Spokane Parks and Recreation;

Subject: Support of DNR to transfer 192 Acres to Spokane City Parks Instead of selling to developers

Date: Monday, April 8, 2024 3:52:06 PM

[CAUTION - EXTERNAL EMAIL - Verify Sender]

Hello,

As a resident of Latah Valley, I am reaching out with the hope that you will consider expanding our parks rather than selling this picturesque land to developers. What our city truly needs is more green spaces, trees, and natural areas, not more residential developments. Currently, we are facing numerous challenges due to inadequate infrastructure in Latah Valley. I urge you to prioritize the creation of new, beautiful recreational areas where families can gather and enjoy nature together.

Thank you for your attention to this matter.

--



From:

Spokane Parks and Recreation

To: Cc:

RE: SUPPORT: Thorpe Road Transfer Resolution

Subject: Date:

Wednesday, April 3, 2024 7:56:16 AM

[CAUTION - EXTERNAL EMAIL - Verify Sender]

Park Board, Staff, and Interested Parties,

This email is in SUPPORT of the trust land transfer of the Washington Department of Natural Resources Thorp Road Property to the City of Spokane for the purpose of park and natural area. Please pass the resolution which will be before the Land Committee today.

I am a community volunteer for the group Spokane Urban Nature which works to advocate for natural areas within and near the environs of Spokane. I am a regular, almost daily, urban walker. I have walked in almost every park and piece of undeveloped land in Spokane. This is a choice spot for walking within the city limits of Spokane. This is a has a terrific view to the west.

It's an area which is near to housing and yet to be built housing (I think this is over 3,000 lots permitted). The area is short of parks and recreational spaces and the Latah Valley needs more open space and park access for its residents. This is a perfect spot for the creation of a community park with a large area left to be a bio-diverse natural area. I have hiked this area – clearly it is used by moose, deer, a broad range of smaller mammals, birds, and it has a wide variety of native vegetation.


The Spokane Parks Master Plan demonstrates that the residents of the city place high priority on natural areas and for preservation of habitat within the urban core. The Spokane Sustainability Action Plan places emphasis on the access to natural lands. Our community is excited about protecting open space. We have strong volunteer support for this kind of place.

I know that there are many community organizations weighing in on the support of this transfer and I add my voice to this effort.

Thank you for your consideration.

Sincerely

Karen R. Mobley (she/her)



From: <u>Laura Ackerman</u>

To: Spokane Parks and Recreation
Subject: Thorpe Rd. DNR Property

Date: Wednesday, April 3, 2024 6:48:12 PM

[CAUTION - EXTERNAL EMAIL - Verify Sender]

Dear Parks Department,

I support the possible transfer of the Thorpe property to the City of Spokane. I have lived in the neighborhood for almost 26 years, and I have walked the property.

I understand the challenges the neighborhood has with development (none of which are low-income apartments or housing), a lack of public transportation, narrow roads, the Thorpe Tunnels, the challenges of wildfire, fire response, highway 195 and the health of Latah Creek. I am sure you do, too.

Add on to that a lack of a park (the one in Grandview is nice, I took my kids there when they were very young, but it's not big enough for the needs of the neighborhood), seriously dwindling habitat for wildlife and more and more demands on aquifer water for dense development.

What is also really concerning is this challenging interface neighborhood I live in. I mean that politically. The Spokane County Comprehensive Plan is due June 20, 2026. We now have five county commissioners, and the city and county need to work together and allow for a better process for citizen input than has happened in the past. Natural and critical areas are a part of that process.

Build, build, build is not a plan. Natural areas are strongly supported in this county. If the Thorpe property gets developed, it's a done deal, you can't get it back. We just don't have the natural area options as we did in the past, especially with such a large parcel.

Preserving this property for a park and mostly natural area is crucial for quality of life for this area in the county, especially because of how this part of Spokane was developed decades ago. It was not well-planned. We don't need another Eagle Ridge in this part of the county, we need a natural haven for humans and non-humans alike.

Thank you for submitting a letter of intent and application to the DNR TLT program and your continuing support. It is much appreciated.

Sincerely, Laura Ackerman From: Richard Kayne

To: Spokane Parks and Recreation
Subject: PRESERVATION OF DNR LAND
Date: Tuesday, April 9, 2024 3:48:47 PM

[CAUTION - EXTERNAL EMAIL - Verify Sender]

It is vital to the near nature, near perfect character of our community that the land near SR195 and Thorpe road be preserved at this critical point in time.



Quarterly Marketing & Communications Highlights Q1 2024

Social Media Stats

Platform	Parks & Recreation Growth	Riverfront Growth
Facebook	+2% (Top Post: Opening of south suspension	+2% (Top Post: Opening of south suspension
	bridge)	bridge)
Twitter	~% (Top Post: Expo 50) – analytics not	~% (Top Post: Opening of south suspension
	available	bridge) – analytics not available
Instagram	+2% (Top Post: Golf course openings)	+3% (Top Post: Opening of south suspension
		bridge)

Earned Media Highlights

- Recreation: Golf course openings, junior golf lessons, groomed trails, outdoor trips, pickleball
- Riverfront: Ice ribbon, peddle carts, fire training for Numerica SkyRide, Park Rangers
- Planning: South suspension bridge opening, Palisades improvements

Print & Digital Content

- Google key word search buy for Recreation, Riverfront, and Golf
- Social Ads
 - o Recreation: Seasonal Activity Guides, athletics, fitness & wellness programs; outdoor programs
 - o Riverfront: Numerica Skate with the Chiefs, Easter Egg Hunt, ICCU Spring Market
 - o Expo 50th page management
- E-newsletters
 - Recreation e-newsletter to 33,000+ subscribers
 - Riverfront concert announcements and seasonal e-newsletter to 18,400 subscribers
 - o Highlights included in City E-newsletter to 90,000+ subscribers
 - Spokane Public School e-distribution to 30,000 families
- Online Winter Activity Guide had 4,800 + e-reads
- Riverfront Digital Marquee renewed partnership with Visit Spokane to display welcome messages for conferences/conventions, concert announcements, 3rd party and Riverfront events, Expo 50th, and attraction specials

Direct Mail & Distributions

• Recreation Spring/Summer Activity Guide – direct mail to nearly 38,000 households, and placed at 27 grocery and convenience stores, plus Libraries, Community Centers. Includes a section on Riverfront activities and back cover for Expo 50th.

Riverfront Sponsorships

• Idaho Central Credit Union (\$42,500) – Riverfront Market, 4th of July Celebration, Summer Carnival, multiple onsite activations throughout the year